

P.O. Box 1749 Halifax, Nova Scotia B3J 3A5 Canada

REVISED July 18/17 (Attachment B only)

Item No. 14.1.10

Halifax Regional Council

July 18, 2017

TO: Mayor Savage and Members of Halifax Regional Council

Original Signed by SUBMITTED BY:

Jacques Dubé, Chief Administrative Officer

DATE: June 2, 2017

SUBJECT: Case CA0112: Proposed Amendments to Administrative Order 29,

Respecting HRM Civic Addressing Policies - Street Naming from

February 1, 2017 - March 31, 2017

ORIGIN

Street naming and renaming requests submitted through new subdivision applications, development permits, and correction exercises from February 1, 2017 to March 31, 2017.

LEGISLATIVE AUTHORITY

Halifax Regional Municipality Charter, s.323 "The Council may... (c): by policy, name or rename any street or private road;"

By-law C-300, Respecting Civic Addressing

Administrative Order #29, Respecting HRM Civic Addressing Policies

RECOMMENDATION

It is recommended that Halifax Regional Council adopt the proposed amendments to Administrative Order 29 Respecting HRM Civic Addressing Policies as set out in Attachment A of this report in order to approve:

- 1. the naming of eight new private lanes and one water access lake as identified in Attachment B and Maps 1-4 and;
- 2. the renaming of Mayo Street and a portion of Withrod Drive, Halifax to Osborne Drive, Halifax as identified in Attachment B and Map 5.

BACKGROUND

The Halifax Regional Municipality Charter allows Regional Council to name and rename any street or private lane by policy. In accordance with the HRM Charter, Council has adopted Administrative Order 29, Respecting HRM Civic Addressing Policies and By-law C-300, Respecting Civic Addressing. Regional Council officially approves all new street names for public streets and private lanes.

Civic Addressing Policy and By-Law

The Civic Addressing By-Law (C-300) requires that all names must be approved in accordance with the Civic Addressing Policy. Schedule A of the Policy contains the guidelines that must be followed for all new street or lane names (see Attachment C). Names are required for those streets or lanes which are submitted through:

- a) the subdivision process for new public street and new private lane and;
- b) the application process for existing un-named private lanes.

The Civic Addressing By-law defines a private lane as any street, road or travel way which serves three or more structures or facilities and is not owned by Halifax Regional Municipality or the Province of Nova Scotia. Therefore, all private lanes providing access to three or more structures or facilities must be named.

DISCUSSION

The following lists of street names have been reviewed in keeping with HRM's Civic Addressing Policies and By-law and staff advises that all of the proposed names are consistent with the Policies and By-law. Attachment B provides a more detailed discussion on each recommendation, including an evaluation of the names in relation to the Policies and By-law. Therefore, it is recommended that Regional Council approve all names, as contained in Attachment A.

Proposed Street Namings

1. Private Lane Naming

| Proposed Name | Communit y | Origin | Мар | Rationale For Naming |
|---------------|---------------|--|-----|--|
| Abigail Lane | Lucasville | Created through subdivision 20824 | 1 | Lane will services at least 3 structures or facilities |
| Candace Lane | Lucasville | Created through subdivision 20824 | 1 | Lane will services at least 3 structures or facilities |
| Fiona Lane | Lucasville | Created through subdivision 20824 | 1 | Lane will services at least 3 structures or facilities |
| Jasmine Lane | Lucasville | Created through subdivision 20824 | 1 | Lane will services at least 3 structures or facilities |
| Wendy Lane | Lucasville | Created through subdivision 20824 | 1 | Lane will services at least 3 structures or facilities |
| Cabela Road | Dartmouth | Created through development permit | 2 | Lane will services at least 3 structures or facilities |
| Theo Lane | Fall River | Created through subdivision #14049 & 18251 | 3 | Lane will services at least 3 structures or facilities |
| Tori Lane | Fall River | Created through subdivision #14049 & 18251 | 3 | Lane will services at least 3 structures or facilities |

2. Water Access Naming

| Proposed Name | Community | Origin | Мар | Admin Order Criteria |
|----------------------------|-----------|------------------------------------|-----|---|
| Dauphinees Mill Lake WA | Hubbards | Created through development permit | 4 | Where access to a property is by water only, the street name shall be deemed to be the name of the island or waterbody as listed in the Nova Scotia Gazetteer |

3. Street Renaming

| Proposed Name | Community | Current Name | Мар | Admin Order Criteria |
|---------------|-----------|----------------------|-----|--------------------------------------|
| | | | | Continuous Street shall |
| Osborne Drive | Halifax | Mayo Street | 5 | have one name throughout |
| | | | | their length |
| | | (Portion of) Withrod | | No street name shall be |
| Osborne Drive | Halifax | Drive | 5 | continued through a right angle turn |

FINANCIAL IMPLICATIONS

The costs associated with the Administration of the HRM's Civic Addressing By-law and Administrative Order can be accommodated within the 2017-2018 operating budget for C420 Land-Use and Subdivision. New street signage identifying the new street names would require the installation of two new public sign blades at an estimated cost of \$64.00. The total estimated cost for this can be accommodated within the Planning and Development Operating Account of C420-6910.

RISK CONSIDERATION

There are no significant risks associated with the recommendations contained within this report.

COMMUNITY ENGAGEMENT

The community engagement process is consistent with the intent of the HRM Community Engagement Strategy. The level of community engagement was notification and/or consultation with affected property owners in accordance with the HRM Civic Addressing By-law [Section 4(2)]. As per the standard consultation process all relevant property owners and tenants were notified and/or consulted by letter.

ENVIRONMENTAL IMPLICATIONS

No environmental implications were identified.

ALTERNATIVE

1. Regional Council may choose not to approve some or all of the street namings and renamings as contained in Attachment A. This alternative is not recommended as these street names meet the street naming criteria set out in HRM's Civic Addressing Policies (Administrative Order 29).

ATTACHMENTS

Map 1: Abigail Lane, Candace Lane, Fiona Lane, Jasmine Lane, and Wendy Lane, Lucasville

Map 2: Cabela Road, Dartmouth

Map 3: Theo Lane and Tori Lane, Fall River

Map 4: Dauphinees Mill Lake Water Access, Hubbards Map 5: Proposed Alignment of Osborne Drive, Halifax

Map 6: Current Alignment of Osborne Drive, Withrod Drive and Mayo Street, Halifax

Attachment A: Amending Administrative Order #29
Attachment B: Project Details of Proposed Naming

Attachment C: Administrative Order #29 Schedule A - Street Naming Guidelines

A copy of this report can be obtained online at halifax.ca or by contacting the Office of the Municipal Clerk at 902.490.4210.

Report Prepared by: Gayle MacLean, Civic Addressing Coordinator 902.490.4105

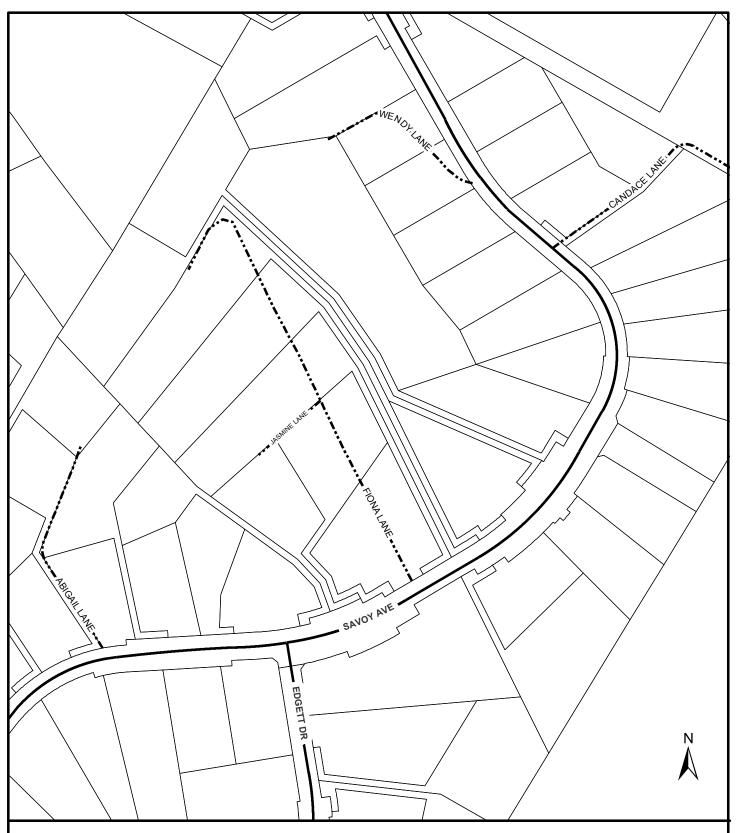
Original Signed

Report Approved by:

Kelly Denty, Manager, Current Planning 902.490.4800


Original Signed by Director

Report Approved by: Bob Bjerke, Chief Planner and Director, Planning and Development 902.490.1627



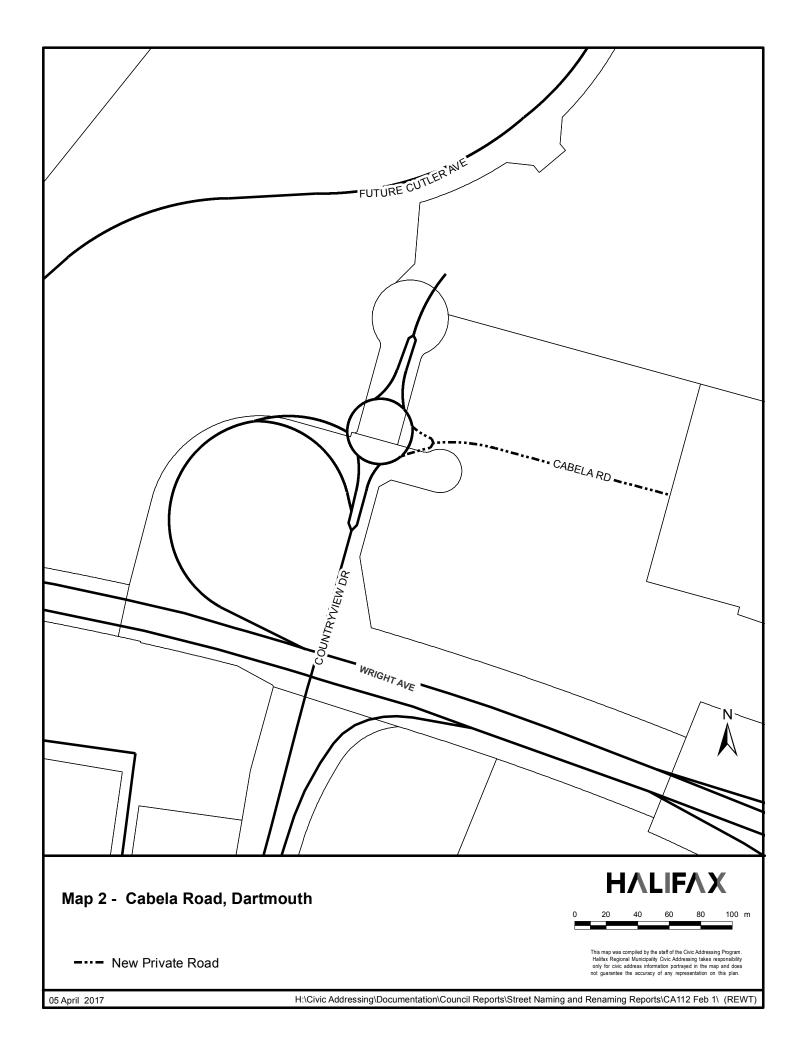
Map 1 - Abigail Lane, Candace Lane, Fiona Lane, Jasmine Lane and Wendy Lane Lucasville

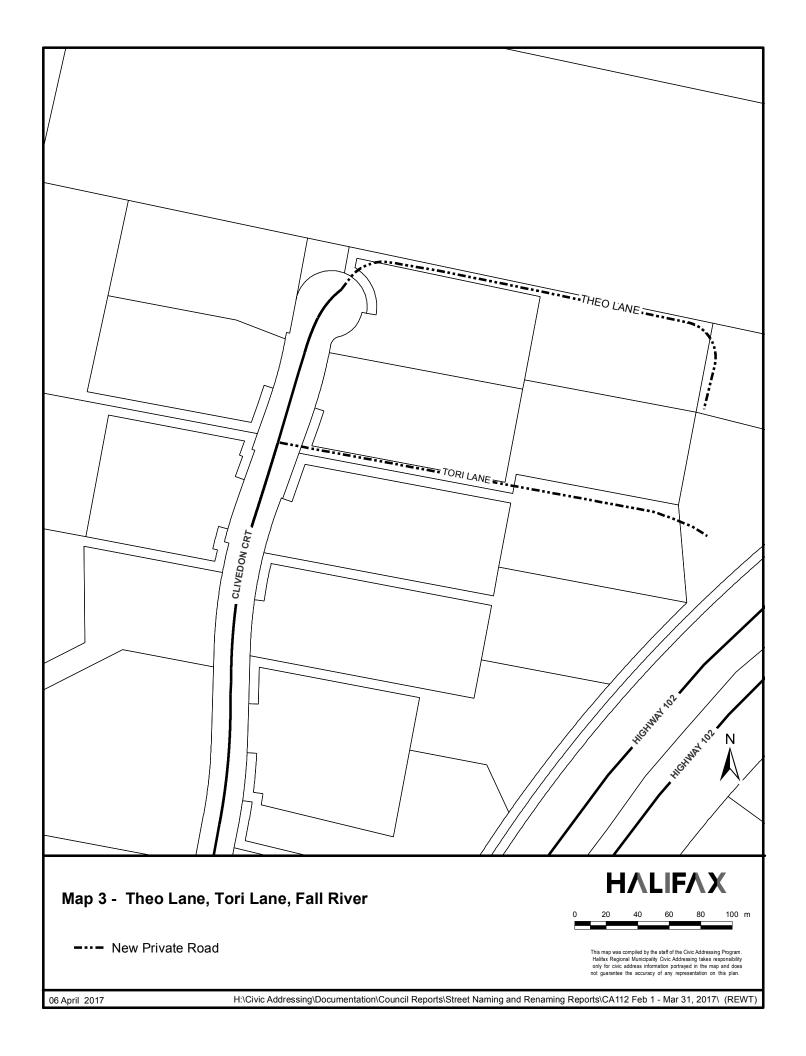
HΛLIFΛX

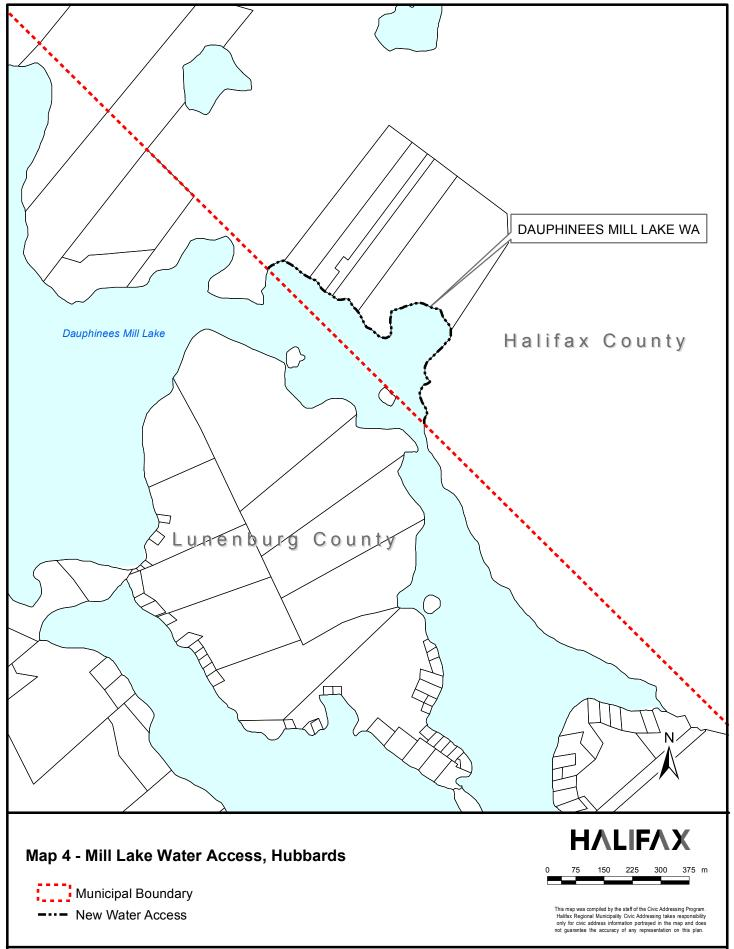


--- New Private Road

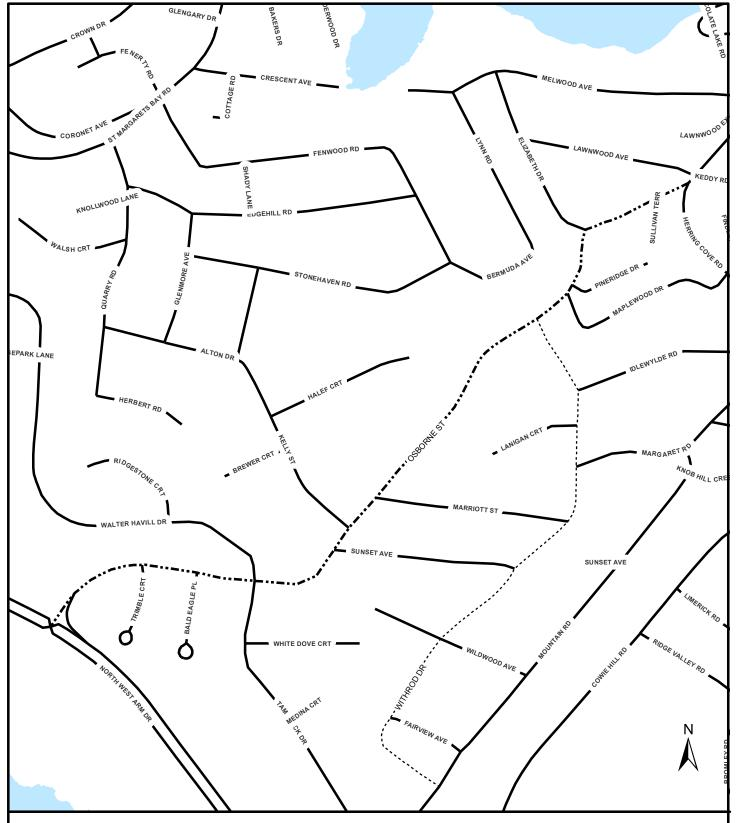
This map was compiled by the staff of the Civic Addressing Program. Halfax Regional Municipality Civic Addressing takes responsibility only for civic address information portrayed in the map and does not guarantee the accuracy of any representation on this plan.







06 April 2017



Map 5 - Proposed Alignment of Osborne Drive, Halifax

Proposed Withrod Dr

Proposed Osbourne St

H\LIF\X

This map was compiled by the staff of the Civic Addressing Program. Halifax Regional Municipality Civic Addressing takes responsibility only for civic address information portrayed in the map and does not guarantee the accuracy of any representation on this plan.



and Mayo St., Halifax

---- Mayo St

----- Withrod Dr

---- Osborne St

H\LIF\\X

20 0 20 40 60 80 100 120 140 160 180 m

This map was compiled by the staff of the Civic Addressing Program. Halifax Regional Municipality Civic Addressing takes responsibility only for civic address information portrayed in the map and does not guarantee the accuracy of any representation on this plan.

Attachment A:

(Amending Administrative Order #29)

HALIFAX REGIONAL MUNICIPALITY ADMINISTRATIVE ORDER 29 RESPECTING HRM CIVIC ADDRESSING POLICIES

BE IT RESOLVED that Administrative Order 29, Respecting HRM Civic Addressing Policies, is further amended as follows:

| 1. Schedule C is amended by adding the following row after the row starting "Aberdeen" and before the row starting "Abilene": | | | | | | |
|---|--|----------------------------------|----------------------------------|--|--|--|
| ABIGAIL | LANE | LUCASVILLE | Date of Council Approval | | | |
| | 2. Schedule C is further amended by adding the following row after the row starting "Bushmill" and before the row starting "Cabernet": | | | | | |
| CABELA | ROAD | DARTMOUTH | Date of Council Approval | | | |
| 3. Schedule C is further ar before the row starting "Candy | | adding the following row after t | he row starting "Calmwater" and | | | |
| CANDACE | LANE | LUCASVILLE | Date of Council Approval | | | |
| 6. Schedule C is further an before the row starting "Daven | | adding the following row after t | he row starting "Darlington" and | | | |
| DAUPHINEES MILL LAKE | WA | HUBBARDS | Date of Council Approval | | | |
| 4. Schedule C is further an before the row starting "Fir": | | | | | | |
| FIONA | LANE | LUCASVILLE | Date of Council Approval | | | |
| 5. Schedule C is further amended by adding the following row after the row starting "Japheth" and before the row starting "Jasperridge": | | | | | | |
| JASMINE | LANE | LUCASVILLE | Date of Council Approval | | | |
| 7. Schedule C is further amended by adding the following row after the row starting "Tessa" and before the row starting "Theresa McNeil": | | | | | | |
| THEO | LANE | FALL RIVER | Date of Council Approval | | | |
| 8. Schedule C is further amended by adding the following row after the row starting "Topaz" and before the row starting "Torpedo": | | | | | | |
| TORI | LANE | FALL RIVER | Date of Council Approval | | | |

| before the row starting "Wesse | x": | | | | |
|---|-----------------|---------------|--------------------------|-------------------|-----------------------------|
| WENDY | LANE LUCASVILLE | | Date of Council Approval | | |
| 10. Schedule D is amended by the row starting "Osprey Nest" | | following row | after the row sta | rting "Oldham Mir | ne" and before |
| OSBORNE DRIVE | HALIFAX | | MAYO STREET | | Date of Council Approval |
| 11. Schedule D is amended by adding the following row after the row starting "Osborne" and before the row starting "Osprey Nest": | | | | | |
| OSBORNE DRIVE | HALIFAX | | (PORTION OF) V | WITHROD DRIVE | Date of Council Approval |

Schedule C is further amended by adding the following row after the row starting "Wells" and

9.

REVISED

Attachment B: Project Details of Proposed Street Renaming and Naming

1. Naming Project:

a) Abigail Lane, Lucasville, Private Lane Naming

Reason for the naming:

This private lane was created through subdivision #20824. A map of the

proposed Abigail Lane is included as Map 1.

Civic Addressing By-law/Policy:

As per section 3(h) of the Civic Addressing By-law a private road means any street, road or travel way which serves three or more structures or facilities and is not owned by HRM or the Province of Nova Scotia. There will be three (3) structures on this lane and in accordance with Policies, any lane providing access to three or more structures shall be named and the structures

addressed accordingly.

HRM Civic Addressing

Public Safety
Committee:

The Committee does not provide recommendations on private lane

namings.

<u>Proposed Name:</u> Abigail Lane- The property owner submitted the name Abigail for the lane

name. This name meets the street naming criteria laid out in the Policies.

Recommendation: In accordance with the By-law and Policies civic addressing staff recommends

that the un-named lane way to these structures, as shown in Map 1, be named

Abigail Lane.

b) Candace Lane, Lucasville, Private Lane Naming

Reason for the naming:

This private lane was created through subdivision #20824. A map of the

proposed Candace Lane is included as Map 1.

Civic Addressing By-law/Policy:

As per section 3(h) of the Civic Addressing By-law a private road means any street, road or travel way which serves three or more structures or facilities and is not owned by HRM or the Province of Nova Scotia. There will be three (3) structures on this lane and in accordance with Policies, any lane providing access to three or more structures shall be named and the structures

addressed accordingly.

HRM Civic Addressing

Public Safety Committee: The Committee does not provide recommendations on private lane

namings.

<u>Proposed Name:</u> Candace Lane- The property owner submitted the name Candace for the lane

name. This name meets the street naming criteria laid out in the Policies.

Recommendation: In accordance with the By-law and Policies civic addressing staff recommends

that the un-named lane way to these structures, as shown in Map 1, be named

Candace Lane.

c) Fiona Lane, Lucasville, Private Lane Naming

Reason for This private lane was created through subdivision #20824. A map of the

the naming: proposed Fiona Lane is included as Map 1.

As per section 3(h) of the Civic Addressing By-law a private road means any Civic Addressing street, road or travel way which serves three or more structures or facilities By-law/Policy:

and is not owned by HRM or the Province of Nova Scotia. There will be three (3) structures on this lane and in accordance with Policies, any lane providing access to three or more structures shall be named and the structures

addressed accordingly.

The Committee does not provide recommendations on private lane HRM Civic Addressing

Public Safety Committee:

namings.

Proposed Name: Fiona Lane- The property owner submitted the name Fiona for the lane name.

This name meets the street naming criteria laid out in the Policies.

In accordance with the By-law and Policies civic addressing staff recommends Recommendation:

that the un-named lane way to these structures, as shown in Map 1, be named

Fiona Lane.

d) Jasmine Lane, Lucasville, Private Lane Naming

This private lane was created through subdivision #20824. A map of the Reason for

proposed Jasmine Lane is included as Map 1. the naming:

As per section 3(h) of the Civic Addressing By-law a private road means any Civic Addressing By-law/Policy:

street, road or travel way which serves three or more structures or facilities and is not owned by HRM or the Province of Nova Scotia. There will be three (3) structures on this lane and in accordance with Policies, any lane providing access to three or more structures shall be named and the structures

addressed accordingly.

HRM Civic Addressing

Public Safety Committee:

The Committee does not provide recommendations on private lane

namings.

Proposed Name: Jasmine Lane- The property owner submitted the name Jasmine for the lane

name. This name meets the street naming criteria laid out in the Policies.

Recommendation: In accordance with the By-law and Policies civic addressing staff recommends

that the un-named lane way to these structures, as shown in Map 1, be named

Jasmine Lane.

e) Wendy Lane, Lucasville, Private Lane Naming

Reason for This private lane was created through subdivision #20824. A map of the

<u>the naming:</u> proposed Wendy Lane is included as Map 1.

<u>Civic Addressing</u> As per section 3(h) of the Civic Addressing By-law a private road means any By-law/Policy: street, road or travel way which serves three or more structures or facilities

and is not owned by HRM or the Province of Nova Scotia. There will be three

(3) structures on this lane and in accordance with Policies, any lane providing access to three or more structures shall be named and the structures

addressed accordingly.

HRM Civic Addressing The Committee does not provide recommendations on private lane

Public Safety
Committee:

Proposed Name: Wendy Lane- The property owner submitted the name Wendy for the lane

name. This name meets the street naming criteria laid out in the Policies.

Recommendation: In accordance with the By-law and Policies civic addressing staff recommends

that the un-named lane way to these structures, as shown in Map 1, be named

Wendy Lane.

namings.

f) Cabela Road, Dartmouth, Private Lane Naming

Reason for the the naming:

This private lane was created through a development permit. A map of the proposed Cabela Road is included as Map 2.

Civic Addressing

As per section 3(h) of the Civic Addressing By-law a private road means any

street, road or travel way which serves three or more structures or facilities and is not owned by HRM or the Province of Nova Scotia. There will be three (3) structures on this lane and in accordance with Policies, any lane providing access to three or more structures shall be named and the structures

addressed accordingly.

HRM Civic Addressing
The Committee does not provide recommendations on private lane

<u>Public Safety</u> namings.

Committee:

By-law/Policy:

<u>Proposed Name:</u> Cabela Road- The developer of the property submitted the name Cabela for

the lane name. This name meets the street naming criteria laid out in the

Policies.

Recommendation: In accordance with the By-law and Policies civic addressing staff recommends

that the un-named lane way to these structures, as shown in Map 2, be named

Cabela Road, Dartmouth...

g) Theo Lane, Fall River Private Lane Naming

Reason for This private lane was created through subdivision #14049 & 18251. A

the naming: map of the proposed Theo Lane is included as Map 3.

As per section 3(h) of the Civic Addressing By-law a private road means any Civic Addressing street, road or travel way which serves three or more structures or facilities By-law/Policy:

and is not owned by HRM or the Province of Nova Scotia. There will be three (3) structures on this lane and in accordance with Policies, any lane providing access to three or more structures shall be named and the

structures addressed accordingly.

The Committee does not provide recommendations on private lane HRM Civic Addressing

namings.

Public Safety Committee:

Proposed Name: Theo Lane- The developer of the property submitted the name Theo for the

lane name. This name meets the street naming criteria laid out in the Policies.

Recommendation: In accordance with the By-law and Policies civic addressing staff recommends

that the un-named lane way to these structures, as shown in Map 3, be named

Theo Lane, Fall River.

h) Tori Lane, Fall River Private Lane Naming

This private lane was created through subdivision #14049 & 18251. A Reason for

the naming: map of the proposed Tori Lane is included as Map 3.

As per section 3(h) of the Civic Addressing By-law a private road means any Civic Addressing street, road or travel way which serves three or more structures or facilities By-law/Policy:

and is not owned by HRM or the Province of Nova Scotia. There will be three (3) structures on this lane and in accordance with Policies, any lane providing access to three or more structures shall be named and the

structures addressed accordingly.

HRM Civic Addressing The Committee does not provide recommendations on private lane

Public Safety Committee:

namings.

Tori Lane- The developer of the property submitted the name Tori for the Proposed Name:

lane name. This name meets the street naming criteria laid out in the Policies.

In accordance with the By-law and Policies civic addressing staff recommends Recommendation:

that the un-named lane way to these structures, as shown in Map 3, be named

Tori Lane. Fall River.

2. Renaming Projects:

a) Renaming Mayo Street, Halifax

Reason for the Renaming:

A recent civic addressing corrections review on Withrod Drive, Mayo Street and Osborne Street in Halifax uncovered a continuity issue with the current street configuration. The current configuration is such that Withrod Drive (civics #12-21), Mayo Street and Osborne Street travel as a continuous street from the Herring Cove Road to the North West Arm Drive. In addition, each street has the same range of civic numbers (#1-17) (Map 6)

Civic Addressing By-law/Policy:

Policy A8 of the Civic Addressing Policies requires a continuous street to have one name throughout its length. Policy 6 (c) also states that when considering renaming a public street or private road, the proposed solution needs to address public safety concerns and have regard for the number and type of businesses affected and potential costs to owners/occupiers and also minimize the confusion created for emegency and other municipal services, commercial delivery services and the travelling public

by renaming the street.

HRM Civic Addressing Public Safety Committee:

The Committee has confirmed that the current configuration is not in keeping with the policies and is a public safety issue. They have direction staff to rename and renumber accordingly.

Proposed Name:

Osborne Street, Halifax

Recommendation:

In accordance with the By-law and Policies the Civic Addressing Public Safety Committee recommends that Mayo Streete as shown in Map 5 be renamed to Osborne Street and signed appropriately.

b) Renaming Withrod Drive (portion of), Halifax

Reason for the Renaming: A recent civic addressing corrections review on Withrod Drive, Mayo Street and Osborne Street in Halifax uncovered a continuity issue with the current street configuration. The current configuration is such that Withrod Drive (civics #12-21), Mayo Street and Osborne Street travel as a continuous street from the Herring Cove Road to the North West Arm Drive. In addition, each street has the same range of civic numbers (#1-17) (Map 6)

Civic Addressing By-law/Policy:

Policy A9 of the Civic Addressing Policies states that no street name shall be continued through a right angle turn. Policy 6 (c) also states that when considering renaming a public street or private road, the proposed solution needs to address public safety concerns and have regard for the number and type of businesses affected and potential costs to owners/occupiers and also minimize the confusion created for emegency and other municipal services, commercial delivery services and the travelling public by renaming the street.

HRM Civic Addressing

Public Safety Committee:

The Committee has confirmed that the current configuration is not in keeping with the policies and is a public safety issue. They have direction staff to rename and renumber accordingly.

Proposed Name: Osborne Street, Halifax

In accordance with the By-law and Policies the Civic Addressing Public Safety Recommendation:

Committee recommends that the portion of WIthrod Drive as shown in Map 5

be renamed to Osborne Street and signed appropriately.

Schedule A Street Naming Guidelines

General Principles

<u>Uniqueness</u> - there should be no duplication of names.

<u>Distinctiveness</u> - names that sound very similar should be avoided in order to avoid diction problems when people are making emergency calls under stress <u>Continuity</u> - a road running in one direction should have one name only and should have

the same name throughout its entire length.

Guidelines

Street Name Characteristics

- A1. No name shall be duplicated including similar names that are differentiated by street type.
- A2. No name shall sound like an existing name.
- A3. No name shall contain numbers, special characters, decimals, hyphens, apostrophes, periods, or punctuation of any kind.
- A4. No double barreled names shall be permitted except for HRM place names listed in the Nova Scotia Gazetteer or approved heritage names.
- A5. No streets names shall incorporate product, trademark or copyright names.
- A6. No name of more than 10 characters in length shall be permitted where the street type is more than 2 characters in length and no name of more than 11 characters in length shall be permitted where the street type is 2 characters in length except for HRM place names listed in the Nova Scotia Gazetteer or approved heritage names.

Street Type Definitions (new streets only)

A7. An appropriate street type shall be used as follows:

| Street Type | Use Guideline currently under review | Primary Abbreviation (Database Application) | Secondary Abbreviation (Signage Application) | Notes |
|-------------|---|---|---|--------------------|
| Avenue | | AVE | AVE | |
| Boulevard | | BLVD | BLVD | |
| Brae | | BRAE | BR | No longer accepted |
| Circle | | CIRC | CIR | |
| Close | | CLOSE | CL | |
| Connector | | CONN | CN | No longer accepted |
| Court | | CRT | СТ | |
| Crescent | | CRES | CR | |
| Crest | | CREST | CRST | No longer accepted |
| Cross | | CROSS | CRS | No longer accepted |
| Diversion | | DIVRSN | DIV | No longer accepted |
| Drive | | DR | DR | |
| East | | EAST | | No longer accepted |
| Extension | | EXTN | EXT | No longer accepted |
| Gate | | GATE | GT | |
| Gateway | | GTWY | GWY | No longer accepted |
| Green | | GREEN | GRN | |
| Grove | | GROVE | GRV | |
| Hall | | HALL | HL | No longer accepted |
| Heights | | HTS | HTS | |
| Highway | | HWY | HWY | |
| Hill | | HILL | HL | |
| Street Type | Use Guideline currently under review | Primary Abbreviation (Database Application) | Secondary Abbreviation (Signage Application) | Notes |

| Landing | LNDG | LDG | |
|-----------------|-------|-----|--------------------|
| Lane | LANE | LN | |
| Loop | LOOP | LP | |
| Park | PARK | PK | |
| Parkway | PKY | PKY | |
| Path | РАТН | РТН | |
| Place | PLACE | PL | |
| Ramp | RAMP | RMP | |
| Ridge | RIDGE | RG | |
| Road | RD | RD | |
| Route | RTE | RTE | |
| Row | ROW | ROW | |
| Run | RUN | RUN | |
| Siding | SI | SI | No longer accepted |
| Square | SQR | SQ | No longer accepted |
| Street | ST | ST | |
| Terrace | TERR | TR | |
| Trail | TRL | TL | |
| Turn | TURN | TRN | No longer accepted |
| Walk | WALK | WK | |
| Water Access | WA | | |
| Way | WAY | WAY | |
| West | WEST | | No longer accepted |
| Woods | WOODS | WDS | No longer accepted |

Italics indicates legacy street types that are no longer acceptable in HRM.

Street Network Considerations

- A8. Continuous streets shall have one name throughout their entire length.
- A9. No street name shall be continued through a right angle turn.
- A10. A continuous street intersecting the same collector road more than twice shall be given a different name.

- A11. The same name shall not be used at both ends of a loop road if the middle portion of the road has not been taken over by the Municipality.
- A12. A cul-de-sac shall have a different street name from its cross road.

Water Access

A13. Where access to a property is by water only, the street name shall be deemed to be the name of the island or waterbody as listed in the Nova Scotia Gazetteer.

Heritage Names

- A14. The use of heritage names shall be encouraged.
- A15. All street names for the community of Bedford (Municipal District 21) shall conform with the former Town of Bedford Street Naming Policy (1987)¹.

Theme Names

A16. Where street names in a neighbourhood are based on a specific theme, the name of all new street within the neighbourhood shall be consistent with the theme.

¹ This policy is currently administered by the Development Officer for the Central Region