TRE	ET	africial	e ·	NO.		WARD		
WNE	ER	ms. Jeco	ic Medonald		TRANSFE	R FROM		
DDR	RESS	J. 21. m. E	ic Medonaid te King- Dec 3	1/43-		See	also deed.	for Jas Brown VALUE Feb. 15/4
AND		LOT No. 1- 2-3	PLAN No.	AREA		SQ. FT.	#	VALUE 7.15/4
DLL io.	DATE	LAND   IMPI	ROVEMENT TOTAL	ROLL No.	DATE	LAND	IMPROVEMENT	TOTAL
	1919-20			3	1941-42	300		300
	1920-21			333	1942-43	300		300
	1921-22			3	1943-44	300	0	300
	1922-23			3	1944-45	300200	7	300
	1923-24			3	1945-46	360		300
	1924-25			3	1946-47	300		300
	1925-26			18	1947-48	300		300
	1926-27				1948-49			
	1927-28				1949-50			
	1928-29				1950-51			
	1929-30				1951-52			
	1930-31				1952-53			
	1931-32				1953-54			
	1932-33				1954-55			
	1933-34				1955-56			
	1934-35	1 1	. a clubed		1956-57			
	1935-36	Lormerly	machibed in cond # 11		1957-58			
	1936-37				1958-59			
3	1937-38	300	300		1959-60			
3	1938-39	300	300		1960-61			
3	1939-40	300	300		1961-62			
3	1940-41		m 102-19B, Halifax Property Ass	essment Field Cards		provided by Halifax M	unicipal Archives	

NO. WARD WNER TRANSFER FROM DDRESS 1.189 ac SQ. FT. AREA AND PLAN No. LOT No. ROLL No. DLL No. DATE LAND IMPROVEMENT TOTAL TOTAL DATE LAND IMPROVEMENT 1941-42 1919-20 1942-43 1920-21 1943-44 1921-22 1944-45 200 1922-23 1945-46 1923-24 1946-47 1924-25 1947-48 1925-26 1948-49 1926-27 1949-50 1927-28 1950-51 1928-29 1951-52 1929-30 1952-53 1930-31 1953-54 1931-32 1954-55 1932-33 1955-56 1933-34 1956-57 1934-35 1935-36 1957-58 1936-37 1958-59 1937-38 1959-60 1938-39 1960-61 1939-40 1961-62 1940-41 Copy of selection from 102-19B, Halifax Property Assessment Field Cards, 1921-1946, provided by Halifax Municipal Archives

ST		frierie			NO.	1809	WARD	6			
01	WNER	mrs. Ka	Theen It	Lowe		TRANSF	FER FROM				
ΑI	DDRESS	To mus	Kathleen ,	Saw Nu	weth al	lever	ap. 6/39	19 = /			
LA	ND	LOT No.	PLAN I		AREA		SQ. FT.		VALUE		
IN	IPROVEME	NTS	SIZE OF HOUSE		CUBIC FEE	т					
			SIZE OF ELL		CUBIC FEE						
CC	DNSTRUCT	ION									
MA	TERIAL	CELLAR	NO, OF ROOMS		SEWER		WATER	E. LIC	нт		
HE	АТ		BATH OR TOILET		HOW FINIS		ATTIC				
FII	NISHED ATTIC		BARN OR	OUTHOUSE	CC	NDITIONS (FA	OR ST	REET	SIDEWALK		
LL.	DATE	LAND	IMPROVEMENT	TOTAL	ROLL No.	DATE	LAND	IMPROVEMENT	TOTAL		
	1919-20					1935-36					
	1920-21					1936-37					
	1921-22					1937-38					
_	1922-23	1	, .			1938-39					
	1923-24	Toru	nesty in	loord 1	10	1939-40	100		100		
	1924-25		,		19	1940-41	100	100	200		
	1925-26				19	1941-42	100	100	200		
	1926-27				10	1942-43	100	100	200		
	1927-28				1-a	1943-44	100	100	200		
	1928-29				1-a	1944-45	100	100	200		
	1929-30				1-a	1945-46	100	150	250		
	1930-31				1-a	1946-47	100	150	250		
8	1931-32				16	1947-48	100	157	250		
	1932-33					1948-49					
	1933-34			*		1949-50					
	1934-35	Copy of sel	ection from 102-19B	, Halifax Property Asses	sment Field Card	1950-51 ds, 1921-1946,	provided by Halifax	Municipal Archives			

TRE	ET	Ahren	1/1		NO.	1811	WARD 6			
WN	ER	Africano	Brune			TRANSFER				4
DDI	RESS	96	Mrs Raelul	Brown 1	11 lewy			And fell	20/20	
AND		LOT No.	PLAN No.	84	AREA		SQ. FT.		VALUE	
MPF	ROVEMEN	TS :	SIZE OF HOUSE		CUBIC FT.					
			SIZE OF ELL.		CUBIC FT.					
ON	STRUCTIO	ON								
TATE	RIAL		NO. OF ROOMS		SEWER		WATER			
EAT			BATH OR TOILE	г	HOW FINIS	SHED	ATTIC			
INISH	HED ATTIC		BARN OR O	JTHOUSE		CONDITIONS	FAIR POOR			
DLL					ROLL					
NO.	DATE	LAND	IMPROVEMENT	TOTAL	No.	DATE	LAND	IMPROVEMENT	TOTAL	
	1919-20				2	1935-36	150	250	400	-
	1920-21				2	1936-37	150	250	400	
2	1921-22	150	350	500	2,	1937-38	150	250	400	
2	1922-23	150	350	500	2	1938-39	150	250	400	
2	1923-24	150	350	500	2	1939-40	150	250	400	- 100
2	1924-25	150	350	500	2	1940-41	150	250	400	
2	1925-26	150	350	500	2	1941-42	150	250	ifoo	
2	1926-27	150	350	Soot	2	1942-43	150	250	400	
2	1927-28	150	250	400	2	1943-44	150	250	400	
2	1928-29	150	250	400	2	1944-45	150	250	400	
2	1929-30	150	250	400	ス	1945-46	150	250	400	
2	1930-31	150	250	400	人	1946-47	150	250	400	
2	1931-32	150	250	400	17	1947-48	150	250	400	
2	1932-33	150	250	Hou		1948-49				
2	1933-34	150	250	400		1949-50				
2	1934-35	.Copy of selec	tion from 102-19B, H	alifax Property Asses	ssment Field Card	s, 1950-51 s, 1921-1946, pro	vided by Halifax I	Municipal Archives		

TRE	ET C	Shieries	1		NO.		WARD			
WNI		no Jesse	ms Don	uald		TRANSFE	R FROM			:1
DDR	ESS	0						19		
AND		LOT No. /- 2.	3 - PLAN No.	fo	AREA /4	44 21	SQ. FT.		VALUE	
MPR	OVEMEN	ITS	SIZE OF HOUSE	30×16×25	CUBIC FT.					
3HF			SIZE OF ELL.	12 × 15 × 35	CUBIC FT.	15600				
ONS	TRUCTI	ON		16 × 2 F × 75		13360				
ATER	decision of the last	ord	NO. OF ROOMS	/2 / / 2 / / 4	SEWER 2	0	WATER 2	U	Pe	
EAT			BATH OR TOILE	-T	HOW FINIS	HED	ATTIC	0.00	for	
	ED ATTIC		BARN OR C			CONDITIO	( GOOD -	pu Barre		
OLL.	DATE	LAND	IMPROVEMENT	TOTAL	ROLL	DATE	LAND	IMPROVEMENT	TOTAL	
No.					No.	1935-36			1600	
	1919-20		1				200	1000		
	1920-21				11	1936-37	200	700	1600	
3	1921-22	600	1000	1600	11	1937-38	200	700	1600	
3	1922-23	600	1000	1600	11	1938-39	200	700	1600	
3	1923-24	600	1000	1600	11	1939-40	200	500	1600	
3	1924-25	600	1000	1600	11	1940-41	200	500	1600	
3	1925-26	600	1000	1600	11	1941-42	200	300	1200	
3	1926-27	600		1600	11	1942-43	200	300	1200	
3				1600	11		200	300	1200	
	1927-28	600	1000			1943-44	200	300		
3	1928-29	600	1000	1600	- //	1944-45	200	300	1200	
3	1929-30	600	1000	1600		1945- <del>4</del> 8	200	300	1200	
3	1930-31	600	1000	1600	11	1946-47	200	500	1200	
3	1931-32	600	1000	1600	26-1	1947-48	200	300	1200	
3	1932-33	600	1000	1600		1948-49				
3	1933-34	600	1000	1600		1949-50				
3	1934-35	/	ction from 102-19B. H	Halifax Property Assess	sment Field Cards	s. 1 <b>9250154</b> 6. r	provided by Halifax M	unicipal Archives		
		2 2 5 3 5 5 6 6				,,	j			

TRE	ET C	Greviele			NO.		WARD			
WN	ER	Geo Car.	rasy			TRANSFER	R FROM			1
DDF	RESS		2. Fred	Carrowy	Hed 19/1951			19		
AND		LOT No.	PLAN No.	(1) at	AREA		SQ. FT.		VALUE	
MPR	OVEMEN	TS :	SIZE OF HOUSE		CUBIC FT.					
			SIZE OF ELL.		CUBIC FT.					
ONS	NSTRUCTION NO. OF PROMS									
ATER	TERIAL NO. OF ROOMS				SEWER		WATER			
EAT					HOW FINIS	SHED	ATTIC			
INISH	D ATTIC BARN OR OUTHOUSE					CONDITION	S FAIR POOR			
OLL No.	DATE	LAND	IMPROVEMENT	TOTAL	ROLL No.	DATE	LAND	IMPROVEMENT	TOTAL	
	1919-20				4	1935-36	150		150	
	1920-21				4	1936-37	150	100	250	
4	1921-22	150	100	250	4	1937-38	150	100	250	
4	1922-23	150	100	250	of	1938-39	150	100	250	
4	1923-24	150	100	250	4	1939-40	150	Destaure) total fire	150	
4	1924-25	150	100	250	4	1940-41	150	150	300	
4	1925-26	150	100	250	4	1941-42	150	300	450	
4	1926-27	150	100	250	4	1942-43	150	300	450	
4	1927-28	150	_	150	4	1943-44	150	300	450	
4	1928-29	150		150	4	1944-45	150	300	450	
4	1929-30	150		150	4	1945- <b>46</b>	150	300	450	
4	1930-31	150		150	4	1946-47	150	300	450	
4	1931-32	150		150	19	1947-48	150	300	450	
4	1932-33	150		150		1948-49				
4	1933-34	100		150		1949-50				
4	1934-35	Copy of selec	tion from 102-19B, H	Halifax Property As	sessment Field Card	1950-51 s, 1921-1946, pr	ovided by Halifax	Municipal Archives		

TRE	ET CA	merile			NO.		WARD		100	
WNE	ER	frevile Plea Car	very			TRANSFER	FROM			3
	ESS							19		
AND		LOT No.	PLAN No.	84	AREA		SQ. FT.		VALUE	
/PR	OVEMENT	rs s	SIZE OF HOUSE		CUBIC FT.					/
			SIZE OF ELL.		CUBIC FT.					
ONS	STRUCTIO	N								
ATER	RIAL		NO. OF ROOMS		SEWER		WATER			
EAT			BATH OR TOILE	г	HOW FINIS	HED	ATTIC			
NISH	ED ATTIC		BARN OR O	UTHOUSE		CONDITION	S { GOOD FAIR POOR /			
					-0			ef Shuts		
DLL lo.	DATE	LAND	IMPROVEMENT	TOTAL	ROLL No.	DATE	LAND	IMPROVEMENT	TOTA	L
	1919-20				5	1935-36	100		100	
	1920-21				5	1936-37	100		110	
5	1921-22	100	100	200	5	1937-38	100	50	150	
5	1922-23	100	100	200	/	1938-39	100	50	150	5,5
5	1923-24	100	100	300	5	1939-40	100	50	150	"
5	1924-25	100	100	400	5	1940-41	100	50	150	"
5	1925-26	100	100	200	5	1941-42	100		100	11
5	1926-27	100	100	200	6	1942-43	100		100	ce
5	1927-28	100	100	200	5	1943-44	100		100	4
5	1928-29	100		100	5	1944-45	100		100	
5	1929-30	100		100	5	1945-46	100		100	0
5	1930-31	100	•	100	5	1946-47	100	8	100	*
5	1931-32	100		100	20	1947-48	100		100	
5	1932-33	100		100		1948-49		8		
5	1933-34	100		100		1949-50		7		
5-	1934-35	Copy of selec	tion from 102-19B, H	alifax Property Asse	essment Field Cards	s, 1 <b>923</b> 01 <b>9</b> 46, pi	ovided by Halifax I	Municipal Archives		

TRE	ET CH	fromo	de la companya del companya de la companya del companya de la comp		NO.		WARD	17-11		
WNE	ER Co	Testh	er Roace			TRANSFEI	R FROM			1
DDR	ESS							19		
AND		LOT No.	PLAN No.	py	AREA		SQ. FT.		VALUE	
MPR	OVEMENT	s	SIZE OF HOUSE		CUBIC FT.					
			SIZE OF ELL.		CUBIC FT.					
ONS	TRUCTIO	N								
ATER	IAL MOD	-d	NO. OF ROOMS		SEWER		WATER			
EAT			BATH OR TOILET		HOW FINIS	SHED	ATTIC			
INISHI	IISHED ATTIC BARN OR OUTHOUSE					CONDITION	S GOOD FAIR POOR			
				er.	of Shuch					
OLL No.	DATE	LAND	IMPROVEMENT	TOTAL	ROLL No.	DATE	LAND	IMPROVEMENT	TOTA	L
	1919-20				6	1935-36	100		100	Es
	1920-21				6	1936-37	100	50	150	,,
6	1921-22	100	100	200	6	1937-38	100	50	150	",
6	1922-23	100	100	200	6	1938-39	100	50	150	el
6	1923-24	100		100	6	1939-40	100	50	150	"
6	1924-25	100	No Detry	100	6	1940-41	100	50	150	11
6	1925-26	100		100	6	1941-42	100	50	150	"
6	1926-27	100		100	6	1942-43	100	50	150	11
6	1927-28	100		100	6	1943-44	100	50	150	
6	1928-29	100		100	6	1944-45	100	50	150	. "
6	1929-30	100		100	6	1945-46	100	50	150	7
6	1930-31	100		100	6	1946-47	100	50	150	
6	1931-32	100		100	21	1947-48	100	50	150	
6	1932-33	100		100		1948-49				
6	1933-34	100	2	100		1949-50				4
6	1934-35	Copy of selec	ction from 102-19B, Ha	alifax Property Ass	essment Field Card	s, 1959-51946, p	provided by Halifax	Municipal Archives		

TRE	ET OF	horne	le		NO.		WARD			
WNE	R	Pasible	Carvary			TRANSFE	R FROM			1
DDR								19		
AND		LOT No.	PLAN No.	AL	AREA		SQ. FT.		VALUE	
1		s			CUBIC FT.	343				
			SIZE OF ELL.		CUBIC FT.					
ONS	TRUCTIO	N								
IATER	IAL No	od -	NO. OF ROOMS		SEWER		WATER			
EAT			BATH OR TOILE	Т	HOW FINIS	SHED	ATTIC			
	ED ATTIC		BARN OR O			CONDITIO	NS GOOD FAIR POOR			
					Lux Shu	5				
OLL No.	DATE	LAND	IMPROVEMENT	TOTAL	ROLL No.	DATE	LAND	IMPROVEMENT	TOTAL	
	1919-20		1 3 1		7	1935-36	100		1.00	_
	1920-21			IK:	7	1936-37	100		100	_
7	1921-22	100	100	200	7	1937-38	100		100	-
9	1922-23	100	100	200	7	1938-39	100		100	-
7	1923-24	100	Sections	100	7	1939-40	100		100	
7	1924-25	100	6	100	7	1940-41	100	200	300	55
4	1925-26	100		100	7	1941-42	100	200	300	"
2	1926-27	100		100	7	1942-43	100	200	300	
7	1927-28	100		100	1	1943-44	100	200	300	0
7	1928-29	100		100	7	1944-45	100	200	300	"
2	1929-30	100	•	100	7	1945-48	100	200	300	r.
7	1930-31	100		100	7.	1946-47	100	200	300	60
7	1931-32	100		100	22	1947-48	100	200	300	er
7	1932-33	100		100		1948-49				
7	1933-34	100		100		1949-50				
7	1934 35		ection from 102-19B, H	Halifax Property Ass	essment Field Card	ls 1995Q1946	provided by Halifax	Municipal Archives		

		01:	4.							
TRE	ET O	menu	1		NO.		WARD			
WNE	R /	Miane	Carvary			TRANSF	ER FROM			-
DDR	ESS	9	Reclien PLAN No.	a John	eter			19		
AND		LOT No.	PLAN No.	pel	AREA		SQ. FT.		VALUE	
/PR	OVEMEN	TS	SIZE OF HOUSE		CUBIC FT.	ms	nette ga	mu -		
			SIZE OF ELL.		CUBIC FT.					*
ONS	TRUCTIO	NC								
ATER	IAL		NO. OF ROOMS		SEWER		WATER			
EAT			BATH OR TOILET		HOW FINIS	HED	ATTIC			
NISHI	ED ATTIC		BARN OR OU	THOUSE		CONDITIO	ONS GOOD FAIR POOR			
					Dup V	hut	, , , ,			
OLL No.	DATE	LAND	IMPROVEMENT	TOTAL	ROLL No.	DATE	LAND	IMPROVEMENT	TOTAL	_
	1919-20				14	1935-36	200		200	
	1920-21				14	1936-37	200		300	
131	1921-22	100	400	300	14	1937-38	200		200	
184	1922-23	100	300	300	14	1938-39	200		200	
134	1923-24	100	200	300	14	1939-40	200		200	
134	1924-25	100	400	300	14	1940-41	200		200	
14	1925-26	100	300	300	14	1941-42	200	- 8	200	
14	1926-27	100	200	300	14	1942-43	200	*	400	
14	1927-28	100	100	200	14	1943-44	200		200	
14	1928-29	100	100	200	14	1944-45	200		200	
14	1929-30	200		500	14	1945-48	200		200	
14	1930-31	200		200	14	1946-47	200		200	
14	1931-32	200		200	30	1947-48	200		200	
14	1932-33	200		200		1948-49				
14	1933-34	200		200		1949-50				
14	1934-35		ction from 102-19B, Ha		ssment Field Card		, provided by Halifax N	Municipal Archives		

		11 .								
rRE		morrelle			NO.	-	WARD			
NNE	R C	Us Car	vary b			TRANSFER	R FROM			
DR	ESS		% Ed De	eacre 15	2 Grafter	at		19		
ND		LOT No.	PLAN No.	py	AREA		SQ. FT.		VALUE	
PR	OVEMEN	TS	SIZE OF HOUSE		CUBIC FT.					
			SIZE OF ELL.		CUBIC FT.		•			
ONS	TRUCTIO	ON								
TER	IAL TO	rd	NO. OF ROOMS		SEWER		WATER			
АТ			BATH OR TOILET		HOW FINIS	HED	ATTIC			
NISHI	ED ATTIC		BARN OR OU	THOUSE		CONDITION	IS GOOD FAIR POOR			
				- Su	& Shut-					
LL o.	DATE	LAND	IMPROVEMENT	TOTAL	ROLL No.	DATE	LAND	IMPROVEMENT	TOTAL	
	1919-20				16	1935-36	100		100	-
	1920-21	No.			16	1936-37	100		100	
16	1921-22	50	100	150	16	1937-38	100		100	
15	1922-23	50	100	150	16	1938-39	100		100	
16	1923-24	50	100	150	16	1939-40	100		100	
16	1924-25	50	100	150	16	1940-41	100		100	
16	1925-26	50	100	150	16	1941-42	100	<u> </u>	100	
16	1926-27	50	100	150	16	1942-43	100	196	100	
16	1927-28	100		100	16	1943-44	100		100	
16	1928-29	100	,	100	16	1944-45	100		100	
16	1929-30	100		140	16	1945-45	100		100	
16	1930-31	100		.100	/6	1946-47	100		100	
16	1931-32	100		100	33	1947-48	100		100	
16	1932-33	100		100		1948-49				
16	1933-34	100		100		1949-50				
16	1934-35	Copy of sele	ction from 102-19B, Ha	// / Alifax Property Ass	essment Field Card	1950-51 s, 1921-1946, p	provided by Halifax	Municipal Archives		

ST	REET (	frievi	cle west	Side	NO.		WARD	6	
OV	VNER	Sterher	Carnery ;	how Ras	Lelbaro	W TRAN	ISFER FROM		
AL	DRESS							19	
LA	ND	LOT N	o. PLAN No.		AREA		SQ. FT.		VALUE
IM	PROVEME	NTS	SIZE OF HOUSE		CUBIC FEE	т			
			SIZE OF ELL		CUBIC FEE	т			
CC	NSTRUCT	ION							
MA	TERIAL	CELLAR	NO, OF ROOMS		SEWER		WATER	E. LIG	нт
HE	AT		BATH OR TOILET		HOW FINIS		ATTIC		
FIN	ISHED ATTIC		BARN OR OU	THOUSE	CO		GOOD FAIR POOR ST	REET	SIDEWALK
LL	DATE	LAND	IMPROVEMENT	TOTAL	ROLL	DATE	LAND	IMPROVEMENT	TOTAL
0.	1919-20		TOTAL	TOTAL	No.	1935-36	LAND	IMPROVEMENT	TOTAL
	1920-21					1936-37			
	1921-22					1937-38	4		
	1922-23					1938-39			
	1923-24			4		1939-40			
	1924-25				169	1940-41	100	150	250
	1925-26				169	1941-42	100	350	350
	1926-27				162	1942-43	100	250	350
	1927-28				16 a	1943-44	100	250	350
	1928-29				16a	1944-45	100	250	350
	1929-30				16a	1945-46	100	250	350
	1930-31				16-0	1946-47	100	250	350
	1931-32				34	1947-48	100	250	350
	1932-33					1948-49		*	
	1933-34					1949-50			
	1934-35	Copy of s	selection from 102-19B, Ha	ilifax Property Asse	essment Field Card	1950-51 ds, 1921-194	16, provided by Halifax	Municipal Archives	

		11 :11									
TRE	ET C	monell				NO.		WARD			
WNI	ER M	faculle fas se	exou fr				TRANSFER	FROM			1
	ESS	0	0						19		
AND		LOT No.	PLAN No.	A		AREA		SQ. FT.		VALUE	
<b>IPR</b>	OVEMEN	TS	SIZE OF HOUSE		С	UBIC FT.					
-			SIZE OF ELL.		С	UBIC FT.					
ONS	NSTRUCTION										
ATER	RIAL M	rol	NO. OF ROOMS		S	EWER		WATER			
EAT			BATH OR TOILE	г	F	OW FINIS	HED	ATTIC			
NISH	ED ATTIC		BARN OR OL	JTHOUSE			CONDITIONS	GOOD FAIR POOR			
0)				d	Luf	Sheet	<u></u>				
OLL No.	DATE	LAND	IMPROVEMENT	TOTAL		ROLL No.	DATE	LAND	IMPROVEMENT	TOTAL	
	1919-20				-	8	1935-36	100		100	_
	1920-21					8	1936-37	100		100	
F	1921-22	100	100	200		8	1937-38	100		100	
F	1922-23	100	100	200		8	1938-39	100		100	
1	1923-24	100	_	100	_	8	1939-40	100		100	
F	1924-25	100	-	100		8	1940-41	100		100	
8	1925-26	100		100		8	1941-42	100		100	CC
8	1926-27	100		100		8	1942-43	100	,	100	Ce
8	1927-28	100		100		8	1943-44	100		100	"
f	1928-29	100		100		8	1944-45	100		100	11
P	1929-30	100		100		8	1945-46	100		100	"
f	1930-31	100		100		8	1946-47	100		100	E.
8	1931-32	100	111111111	100		23	1947-48	100	70	100	
8	1932-33	100		100			1948-49				
8	1933-34	100		100			1949-50				
F	1934-35	Copy of sele	ction from 102-19B, F	Halifax Property Ass	sessmer	nt Field Card	ls, 1950-51 ls, 1921-1946, pro	ovided by Halifax	Municipal Archives		

TRE	ET OF	marile			NO.		WARD				
WN	ER 7	ullan	Hour	he man	13/19/3	TRANSFE	R FROM		1		
DDF	RESS							19			
AND		LOT No.	PLAN No.	PU	AREA		SQ. FT.		VALUE		
MPR	OVEMEN	rs	SIZE OF HOUSE		CUBIC FT.						
			SIZE OF ELL.		CUBIC FT.						
ONS	STRUCTIO	N									
ATER	RIAL WO	od	NO. OF ROOMS		SEWER		WATER				
EAT			BATH OR TOILET	г	HOW FINIS	SHED	ATTIC				
INISH	ISHED ATTIC BARN OR OUTHOUSE CONDITIONS GOOD FAIR POOR										
DLL No.	DATE	LAND	IMPROVEMENT	TOTAL	ROLL No.	DATE	LAND	IMPROVEMENT	TOTAL		
4	1919-20				10	1935-36	150	250	400 -		
	1920-21				10	1936-37	100	200	300		
10	1921-22	150	350	500	10	1937-38	100	200	300		
10	1922-23	150	350	500	10	1938-39	100	200	300		
10	1923-24	150	350	500	10	1939-40	100	200	300		
10	1924-25	150	350	500	10	1940-41	100	200	300		
10	1925-26	150	350	500	10	1941-42	100	200	300		
10	1926-27	150	350	500	10	1942-43	100	200	300		
10	1927-28	150	250	400	10	1943-44	100	200	300		
10	1928-29	150	250	400	10	1944-45	100	200	300		
10	1929-30	150	300	400	10	1945-46	100	200	300		
10	1930-31	150	250	400	10	1946-47	100	200	300		
10	1931-32	150	250	400	25	1947-48	100	200	300		
10	1932-33	150	250	400		1948-49					
10	1933-34	150	250	400		1949-50					
10	1934 35	Copy of sele	250 ection from 102-19B, H	Afoo alifax Property Asse	essment Field Card	1950-51 ds, 1921-1946,	provided by Halifax	Municipal Archives			

TRE	ET OF	Muesai	1/2		NO.	085- 1035	WARD			
WNI		at alles	abet no	witter		TRANSFER			-	-
	RESS		In Same	Brown Ent			/	19		
AND		LOT No.	abett Mo 2s Sarah PLAN No.	PH	AREA		SQ. FT.		VALUE	
HS.	OVEMENT		SIZE OF HOUSE		CUBIC FT.					
21/4			SIZE OF ELL.		CUBIC FT.					
ONS	STRUCTIO	N								
ATER	RIAL		NO. OF ROOMS		SEWER		WATER			
EAT			BATH OR TOILET	_	HOW FINIS	SHED	ATTIC			
NISH	ED ATTIC	,	BARN OR OL	JTHOUSE		CONDITIONS	GOOD FAIR POOR			
OLL	DATE	LAND	IMPROVEMENT	TOTAL	ROLL	DATE	LAND	INDEGNERAL	TOTAL	
No.		LAND	THE ROYEINENT	TOTAL	No.		LAND	IMPROVEMENT	TOTAL	
	1919-20				9	1935-36	200	300	200	-
	1920-21	2	600	900	9	1936-37	100	300	400	
9	1921-22	300	200	300	9	1937-38	100	300	400	
9	1922-23	100	200	300	9	1938-39	100	300	400	
9	1923-24	400	Lestryel	400	9	1939-40	100	300	400	
9	1924-25	400	-	400	9	1940-41	100	350	250	4.3
9	1925-26	400		400	9	1941-42	100	700	800	
9	1926-27	400		400	9	1942-43	100	700	800	
4	1927-28	200		200	9	1943-44	100	900	800	
9	1928-29	200		2 00	9	1944-45	100	700	800	
9	1929-30	200		200	9	1945- <del>48</del>	100	700	800	
9	1930-31	200		200	9	1946-47	100	100	800	
9	1931-32	200	24	200	24	1947_48	100	700	800	
9	1932-33	200		3.00		1948-49				
9	1933-34	200		200		1949-50				
2	1934 35	Copy of sele	ction from 102-19B, H	Halifax Property Asses	ssment Field Card		ovided by Halifax	Municipal Archives		

TRE	ET c	Phienis	1		NO.		WARD			
WNE	ER 2	Source de	duard			TRANSFER	FROM			1
DDR	ESS							19		
AND		LOT No.	PLAN No.	pe	AREA		SQ. FT.		VALUE	
<b>IPR</b>	OVEMEN	r <b>s</b> s	IZE OF HOUSE		CUBIC FT.					
		s	SIZE OF ELL.		CUBIC FT.					
ONS	TRUCTIO	N								
ATER	HAL Mo	rd r	NO. OF ROOMS		SEWER		WATER			
EAT		ı	BATH OR TOILET		HOW FINIS	HED	ATTIC			
NISH	ED ATTIC		BARN OR OU	THOUSE		CONDITIONS	GOOD FAIR POOR			
				C	ef Aust					
OLL Io.	DATE	LAND	IMPROVEMENT	TOTAL	ROLL No.	DATE	LAND	IMPROVEMENT	TOTAL	
	1919-20				13	1935-36	100	100	200	-
	1920-21				13	1936-37	100	100	200	
15	1921-22	100	200	300	13	1937-38	100	100	200	
13	1922-23	100	200	300	13	1938-39	100	100	200	
13	1923-24	100	200	300	13	1939-40	100	100	200	
13	1924-25	100	200	300	13	1940-41	100	100	200	
13	1925-26	100	200	300	13	1941-42	100	100	200	
13	1926-27	100	200	300	/3	1942-43	100	100	200	
13	1927-28	100	100	200	13	1943-44	100	100	200	2
13	1928-29	100	100	200	13	1944-45	100	100	200	
13	1929-30	100	100	200	13	1945-46	100	100	200	
13	1930-31	100	100	200	13	1946-47	100	100	200	
13	1931-32	100	100	200	29	1947-48	100	100	200	
13	1932-33	100	100	200		1948-49				
13	1933-34	100	100	200		1949-50				77
13	1934 35	Copy of select	tion from 102-19B, Ha	alifax Property Asse	essment Field Card	s, 1959-1946, pro	vided by Halifax I	Municipal Archives		

	0	al.	/.							
TRE	EI	pricre	e a		NO.		WARD			
WNI	ER Q	at Rebe	cea mou	Y		TRANSFI	ER FROM			1
DDR	ESS	90	Jus Brus	u				19		
AND		LOT No.	PLAN No.	84	AREA		SQ. FT.	•	VALUE	
MPR	OVEMEN	TS	SIZE OF HOUSE		CUBIC FT.					
			SIZE OF ELL.		CUBIC FT.					
ONS	TRUCTIO	NC			Un I					
ATER	HAL TO	rd	NO. OF ROOMS		SEWER		WATER			
EAT			BATH OR TOILET		HOW FINIS	HED	ATTIC			
INISH	ED ATTIC		BARN OR OL	THOUSE		CONDITIO	NS GOOD FAIR POOR			
						Sup o	_ 0			
No.	DATE	LAND	IMPROVEMENT	TOTAL	ROLL No.	DATE	LAND	IMPROVEMENT	TOTAL	
	1919-20				12	1935-36	100	100	200	-
	1920-21				12	1936-37	100	100	200	
12	1921-22	100	400	300	12	1937-38	100	100	200	
12	1922-23	100	200	300	12	1938-39	100	100	200	
12	. 1923-24	100	200	300	12	1939-40	100	100	200	
12	1924-25	100	500	300	12	1940-41	100	100	200	
15	1925-26	100	300	300	12	1941-42	100	100	200	
12	1926-27	100	200	300	18	1942-43	100	100	200	
12	1927-28	100	100	200	12	1943-44	100	100	200	
12	1928-29	100	100	200	12	1944-45	100	100	200	
12	1929-30	100	100	200	12	1945-49	100	100	200	
12	1930-31	100	100	200	12	1946-47	100	100	200	
12	1931-32	100	100	200	28	1947-48	100	100	2,00	
12	1932-33	100	100	500	4.	1948-49				
12	1933-34	100	100	200		1949-50				
12	1934-35	Copy of selec	ction from 102-19B, Ha	alifax Property Asse	ssment Field Card	s, 1929-1946,	provided by Halifax I	Municipal Archives		

STI	REET	offen	a Gamon I th I Gamo		NO.	1847	WARD		
OW	NER 7	mo greet	J. Gamen	Est 1937.		TRAN	SFER FROM		1
AD	DRESS		9 th & Game	in bno				19	
LA	ND	LOT N	o. PLAN No.		AREA		SQ. FT.		VALUE
IM	PROVEME	NTS	SIZE OF HOUSE		CUBIC FEE	T 70 .	evm. P. S.	annon -	une 15/37.
			SIZE OF ELL		CUBIC FEE			M	
co	NSTRUCTI	ON							
MA	TERIAL	CELLAR	NO. OF ROOMS		SEWER		WATER	E. LIC	энт
HEA	т		BATH OR TOILET		HOW FINIS	HED	ATTIC		
FINI	SHED ATTIC		BARN OR OU	THOUSE	C	NOITIONS	GOOD FAIR POOR ST	REET	SIDEWALK
L.	DATE	LAND	IMPROVEMENT	TOTAL	ROLL No.	DATE	LAND	IMPROVEMENT	TOTAL
	1919-20					1935-36			
	1920-21				159	1936-37	100	200	300
	1921-22				153	1937-38	100	200	300
	1922-23				153	1938-39	100	200	300
	1923-24				159	1939-40	100	200	300
	1924-25				150	1940-41	100	200	300
	1925-26				159	1941-42	100	200	300
	1926-27				159	1942-43	100	100	200
	1927-28				15-4	1943-44	100	100	200
	1928-29				15a	1944-45	100	100	200
	1929-30				15a	1945-46	100	100	200
	1930-31				15-a	1946-17	100	100	200
	1931-32				31	1947-48	100	100	200
	1932-33					1948-49			
	1933-34					1949-50			
	1934-35	Copy of s	selection from 102-19B, Ha	lifax Property Assess	sment Field Can	1950-51 ds. 1921-194	46, provided by Halifa	Municipal Archives	

		11							1	
TRE	ET C	Mone	U		NO.		WARD			
WNI	ER	ames c	Hamitto	re		TRANSFER	FROM			- 1
DDR	ESS			% fue	Jalver			19		
AND		LOT No.	PLAN No.	PH	AREA		SQ. FT.	*	VALUE	
MPR	OVEMENT	rs	SIZE OF HOUSE		CUBIC FT.					
			SIZE OF ELL.		CUBIC FT.					
ONS	STRUCTIC	N .								
IATER	RIAL		NO. OF ROOMS		SEWER		WATER			
EAT			BATH OR TOILET		HOW FINIS	SHED	ATTIC			
INISH	ED ATTIC		BARN OR OU	THOUSE		CONDITIONS	GOOD FAIR POOR			
						4			. /	
No.	DATE	LAND	IMPROVEMENT	TOTAL	ROLL No.	DATE	LAND	IMPROVEMENT	TOTAL	
	1919-20			7- 1	15	1935-36	100	100	200	
	1920-21				1	1936-37	100	300	5-00	
4	1921-22	100	400	300	15	1937-38	100	100	200	£
14	1922-23	100	200	300	15	1938-39	100	100	200	
15	1923-24	100	400	300	15	1939-40	100	100	200	
14	1924-25	100	300	300	15	1940-41	100	100	200	
15	1925-26	100	200	300	15	1941-42	100	100	200	
15	1926-27	100	200	300	15	1942-43	100	200	300	
15	1927-28	100	100	200	15	1943-44	100	200	300	
15	1928-29	100	100	200	15	1944-45	100	200	300	
15	1929-30	100	100	200	15	1945-48	100	200	300	
15	1930-31	100	100	200	15	1946-47	100	200	300	
11	1931-32	100	100	200	32	1947-48	100	200	300	
15	1932-33	100	100	200	1/4	1948-49				
15	1933-34	100	100	200	1 4 1 =	1949-50				
15	1934 35	Copy of sele	ction from 102-19B, Ha	alifax Property Asso	essment Field Card	ds, 1921-1946, pr	ovided by Halifax	Municipal Archives		

TRE	ET C	Hacrile			NO.		WARD -	EXENIP	7_	
WN	ER /	apret o	Lunch			TRANSFER	FROM			- 1
DDF	RESS							19		
AND		LOT No.	PLAN No.	84	AREA		SQ. FT.		VALUE	
MPR	OVEMEN	TS	SIZE OF HOUSE	40-80 = 20	CUBIC FT.	24000				
8			SIZE OF ELL.		CUBIC FT.					
ONS	STRUCTIO	NC								
ATE	RIAL		NO. OF ROOMS		SEWER		WATER			
EAT			BATH OR TOILE	т	HOW FINIS	SHED	ATTIC			
INISH	ED ATTIC		BARN OR O	UTHOUSE		CONDITIONS				
OLL No.	DATE	TRANSFER FROM   19		TOTAL						
	1919-20				18	1935-36	200	Foo	1000	
	1920-21				12	1936-37	200	For	1000	
18	1921-22	300	1000	1300	18	1937-38	200	800	1000	
18	1922-23	300	1000	1300	18	1938-39	200	800	1000	
18	1923-24	300	1000	1300	18	1939-40	200	800	1000	
18	1924-25	300	1000	1300	18	1940-41	200	800	1000	
18	1925-26	300	1000	1300	18	1941-42	200	800	1000	
18	1926-27	300	1000	1300		1942-43	200	800	1000	
18	1927-28	300	1000	1300	18	1943-44	200	800	1000	
14	1928-29	300	1000	1300	18	1944-45	200	800	1000	
18	1929-30	300	1000	1300	18	1945-46	200	800	1000	
16	1930-31	200	foo	1000	18	1946-4	200	800	1000	
14	1931-32	300	For	1000	38	1947-4	200	800	1000	
18	1932-33	200	for	1000		1948-49				
15	1933-34	200	800	1000		1949-50			#	
11	1934 35	Copy of sele	ection from 102-19B, I	Halifax Property Asses	ssment Field Card	ls, 1950-51 ls, 1921-1946, pro	ovided by Halifax N	Municipal Archives		

TRE		french	Mest	Riole	NO.		WARD	EXEN	UPT	
WN	ER Bo	and of	Selwal 60	musicies		TRANSFER	FROM			3
DDF	RESS							19	••	
AND		LOT No.	PLAN No.	84	AREA		SQ. FT.		VALUE	
MPR	OVEMENT	'S	SIZE OF HOUSE	30×25×20	CUBIC FT.	15000 1				
	SIZE OF ELL. New - 83-27-26		CUBIC FT.	25,66	38166					
ONS	STRUCTIO	N								
IATER	RIAL Mos	rd	NO. OF ROOMS	School	SEWER		WATER			
EAT	pt	uc	BATH OR TOILE	T 90	HOW FINIS	SHED	ATTIC			
INISH	ED ATTIC		BARN OR C	OUTHOUSE		CONDITIONS				
DLL	DATE	LAND	IMPROVEMENT	TOTAL	ROLL	DATE	LAND	IMPROVEMENT	TOTAL	
lo.	1919-20				No.					
	1919-20				17	1935-36	500	1000	1300	-
, 19	1920-21	2		. 5	17	1936-37	3 00	2200	250	
1919		300	1000	1300	19	1937-38	30,	2200	2500	
79	1922-23	300	1006	1300	17	1938-39	300	2200	2500	
18	1923-24	300	1000	1300	17	1939-40	300	2200	2500	
13	1924-25	300	1000	1300	17	1940-41	300	2200	3500	
17	1925-26	300	1000	1300	17	1941-42	300	3700	3500	
17	1926-27	300	1000	1300	17,	1942-43	300	2200	2500	-
17	1927-28	300	1000	1300	[-	1943-44	300	2200	2500	
77	1928-29	300	1000	1300	17	1944-45	300	2200	2500	
17	1929-30	300	1000	1300	17	1945- <b>48</b>	300	2200	2500	
17	1930-31	300	1000	1300	17	1946-47	300	2200	2500	
7	1931-32	300	1000	1300	36	1947-48	300	2200	2500	
17	1932-33	300	1000	1300		1948-49				
17	1933-34	3	100	1300		1949-50				2
17	1934-35	300	1000	/3/0 Halifax Property Asses		1950-51				
		Copy of selec	ction from 102-19B,	Halifax Property Asses	sment Field Card	ls, 1921-1946, pr	ovided by Halifax N	Junicipal Archives		

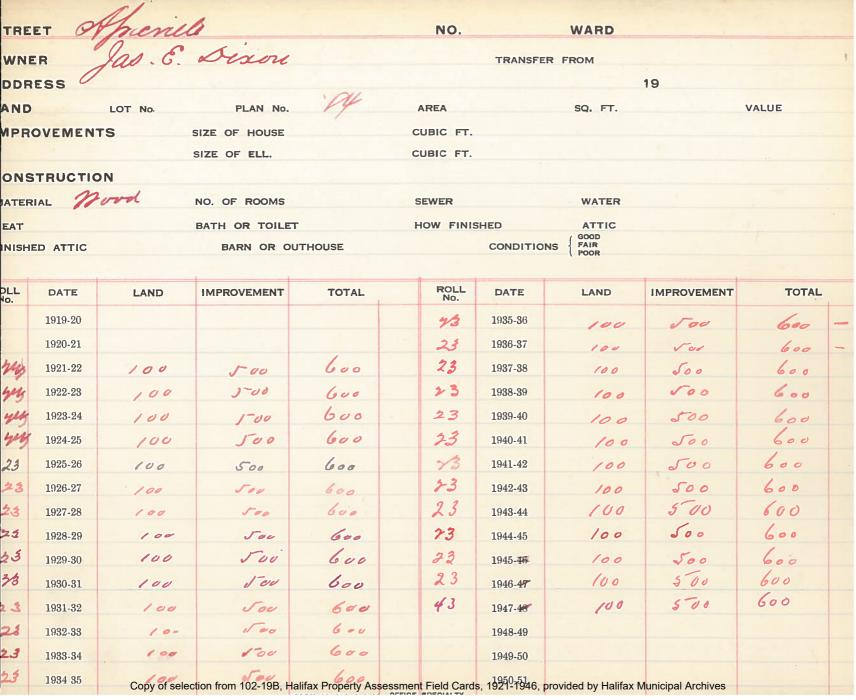
TRE	ET e	Phenille			NO.		WARD			
WN	ER C	Greville Youand la	yero			TRANSFER	FROM			5
DDF	RESS							19		
AND		LOT No.	PLAN No.	f4	AREA		SQ. FT.		VALUE	
MPR	OVEMEN	TS	SIZE OF HOUSE		CUBIC FT.					
			SIZE OF ELL.		CUBIC FT.					
ONS	STRUCTIO	ON								
ATER	RIAL M	no ·	NO. OF ROOMS		SEWER		WATER			
EAT			BATH OR TOILET		HOW FINIS	HED	ATTIC ( GOOD			
INISH	ED ATTIC		BARN OR OU	THOUSE		CONDITIONS	FAIR POOR			
				d	Cop Shut					
OLL Io.	DATE	LAND	IMPROVEMENT	TOTAL	ROLL No.	DATE	LAND	IMPROVEMENT	TOTAL	
	1919-20				19	1935-36	50	150	100	_
	1920-21				19	1936-37	10	10	100	
19	1921-22	50	150	200	19	1937-38	50	50	100	
14	1922-23	*/-0	150	200	19	1938-39	50	50	100	
14	1923-24	50	11-0	200	19	1939-40	50	50	100	
14	1924-25	50	150	200	19	1940-41	50	50	100	
19	1925-26	50	150	400	19	1941-42	50	50	100	
19	1926-27	50	150	200	19	1942-43	50	50	100	
19	1927-28	50	50	100	19	1943-44	54	5.0	100	
19	1928-29	50	50	100	19	1944-45	50	50	100	
19	1929-30	10	50	100	19	1945-48	50	50	100	
19	1930-31	10	10	100	19	1946-47	-50	50	100	
19	1931-32	10	50	100	39	1947-48	50	50	100	
19	1932-33	10	17	100		1948-49				
19	1933-34	To	50	100		1949-50				
19	1934-35	Copy of selec	ction from 102-19B, Ha	lifax Property Ass	essment Field Cards	, 1950-51 , 1921-1946, prov	ided by Halifax I	Municipal Archives		

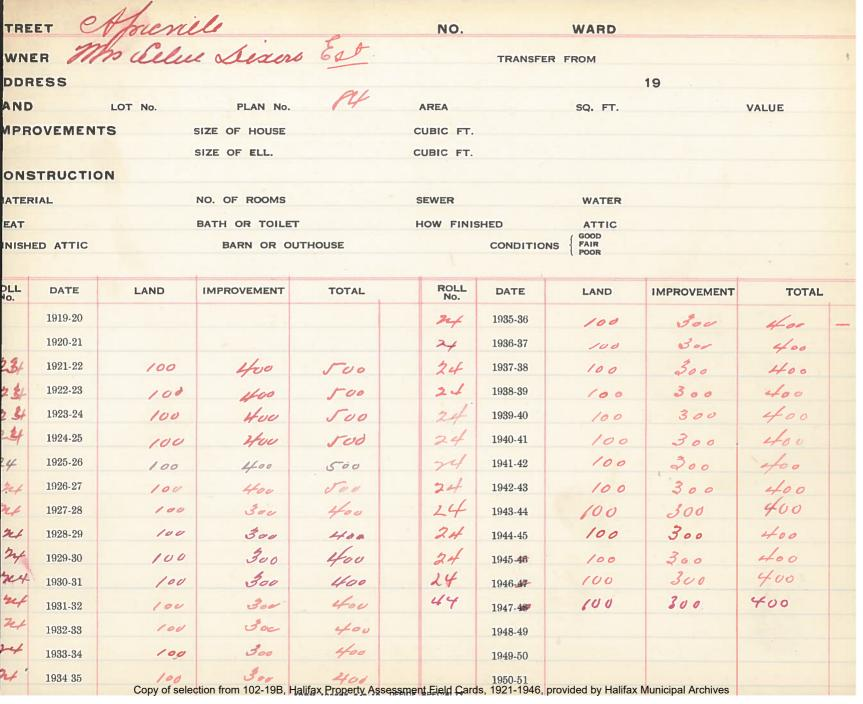
TRE	ET C	Spierie	els		NO.		WARD	EXENY	UT	
WN	ER /	rustus 1	els Bapent Ai	ueh		TRANSFER	FROM			
DDF	RESS							19		
AND		LOT No.	PLAN No.	At .	AREA		SQ. FT.		VALUE	
MPR	OVEMEN	rs	SIZE OF HOUSE		CUBIC FT.					
			SIZE OF ELL.		CUBIC FT.					
ONS	STRUCTIO	N								
ATER	RIAL		NO. OF ROOMS		SEWER		WATER			
EAT			BATH OR TOILET		HOW FINIS	HED	ATTIC			
INISH	ED ATTIC		BARN OR OU	THOUSE		CONDITIONS	GOOD FAIR POOR			
							( 10011			
DLL.	DATE	LAND	IMPROVEMENT	TOTAL	ROLL No.	DATE	LAND	IMPROVEMENT	TOTAL	
	1919-20				21	1935-36	300		300	_
	1920-21				21	1936-37	300		300	_
28	1921-22	300	500	Fuo	21	1937-38	300		300	
20	1922-23	300	500	Foo	2/	1938-39	300		300	
20	1923-24	300	500	100	21	1939-40	300		300	_
20	1924-25	300	Budwa US	300	21	1940-41	300		300	_
26	1925-26	300		300	21	1941-42	300		300	
20	1926-27	300		300	21	1942-43	300		300	
51	1927-28	300		300	21	1943-44	300		300	
5/	1928-29	300		300	21	1944-45	300		300	
51	1929-30	300		300	21	1945- <b>48</b>	300		300	
21	1930-31	300		300-	21	1946-47	300		300	
21	1931-32	Jou	200	300	40	1947-48	300		300	
21	1932-33	300		300		1948-49				
21	1933-34	300		300		1949-50				
21.	1934 35	Copy of sele	ction from 102-19B, Ha	lifax Property Asse	ssment Field Card	s, 1950-51 s, 1921-1946, pr	ovided by Halifax I	Municipal Archives		

TRE	ET CA	hierile			NO.		WARD		
WNE	6 %	A la mi-	eKutus	/					
	ESS		mantley-		- 205	TRANSFER		19	
AND		LOT No.	PLAN No.	M	AREA		SQ. FT.	19	VALUE
	OVEMENT		SIZE OF HOUSE		CUBIC FT.		3W. F1.	Ser. 24' +64.	
			SIZE OF ELL.		CUBIC FT.			760 2 62- 260 8 60-	-4
ONS	TRUCTIO	N						200 12	
ATER	IAL		NO. OF ROOMS	1	SEWER		WATER		
EAT			BATH OR TOILET		HOW FINIS	SHED	ATTIC		
NISHI	ED ATTIC		BARN OR OU			CONDITIONS	GOOD FAIR POOR		
				Ca Barn	uplas de				
DLL lo.	DATE	LAND	IMPROVEMENT	TOTAL	ROLL No.	DATE	LAND	IMPROVEMENT	TOTAL
	1919-20				20	1935-36	200		200
	1920-21				20	1936-37	200		200
20	1921-22	300		300	20	1937-38	200		200
29	1922-23	300		300	20.	1938-39	200		200
20	1923-24	300		300	20	1939-40	200		200
29	1924-25	300		300	20	1940-41	200		200
20	1925-26	300		300	20	1941-42	200		200
20	1926-27	300		300	20	1942-43	200		200
20	1927-28	200		200	20	1943-44	200	200	400
20	1928-29	200		200	20	1944-45	200	200	400
20	1929-30	200		300	20	1945- <b>48</b>	200	200	400
20	1930-31	100		100	20	1946-47	200	200	400
30	1931-32	100		100	37	1947-48	200	200	400
20	1932-33	100		100		1948-49			
20	1933-34	100		100	01.07	1949-50			
20	1934-35	Copy of selec	ction from 102-19B, Ha	alifax Property Asses	ssment Field Card	s, 1929-1946, prov	vided by Halifax N	Municipal Archives	

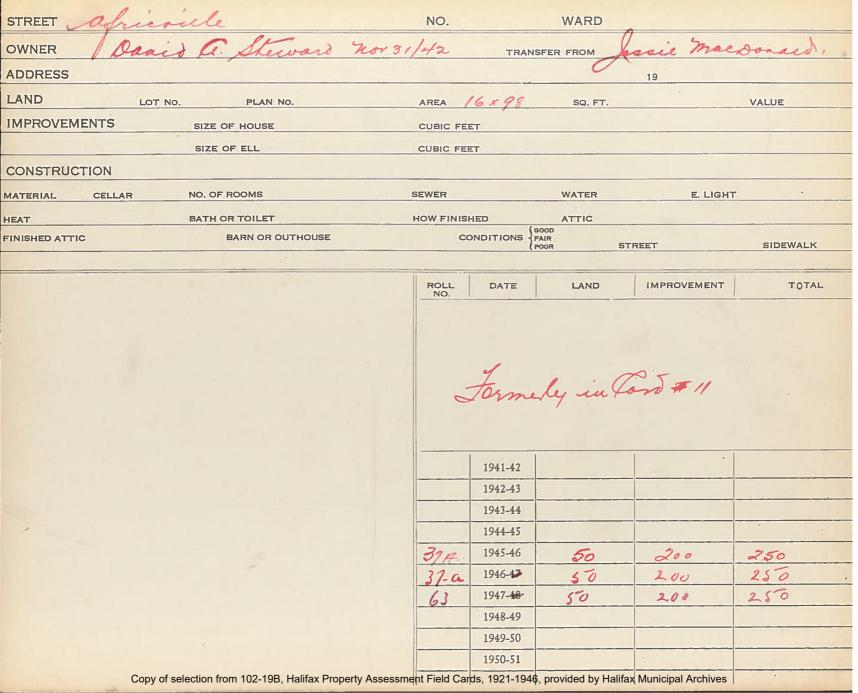
ST	REET	africe	barry -		NO.		WARD		
OW	NER	and to	Parview -	xechen N	erodia.	TRANSF	ER FROM		
AD	DRESS		N H	· ruas	ex /1913			19	
LA	ND	LOT N	o. PLAN No.		AREA	If ac,	SQ. FT.		VALUE
IM	PROVEME	NTS	SIZE OF HOUSE		CUBIC FEE				
			SIZE OF ELL		CUBIC FEE	т			
co	NSTRUCT	ION							
MA <sup>-</sup>	TERIAL	CELLAR	NO. OF ROOMS		SEWER		WATER	E. LIG	нт
HEA	т		BATH OR TOILET		HOW FINIS		ATTIC		
FINI	SHED ATTIC		BARN OR OUT	THOUSE	co	NDITIONS (FA	IR	REET	SIDEWALK
L	DATE	LAND	IMPROVEMENT	TOTAL	ROLL No.	DATE	LAND	IMPROVEMENT	TOTAL
	1919-20					1935-36			
	1920-21				250	1936-37	200	300	500
	1921-22				250	1937-38	200	300	500
	1922-23				259	1938-39	200	500	100
	1923-24				253	1939-40	200	300	500
	1924-25				259	1940-41	200	300	500
	1925-26				759	1941-42	200	300	500
	1926-27				359	1942-43	200	300	500
	1927-28				25'6	1943-44	200	300	500
	1928-29				25a	1944-45	200	300	500
	1929-30				25a	1945-46	200	300	500
	1930-31				25-a	1946-47	200	300	500
	1931-32				46	1947-48	200	300	500
	1932-33					1948-49			
	1933-34					1949-50			
	1934-35	Comuse	selection from 102-19B, Ha	difax Dranarty Anna	amont Field Car	1950-51	provided by Hallfa	Municipal Archive	

TRE	ET OF	hund			NO.		WARD			
NNE	R Ex	- las a	Secial		TRANSFER FROM					
DR	ESS	0						19		
ND		LOT No.	PLAN No.	PY	AREA		SQ. FT.		VALUE	
	OVEMENT		SIZE OF HOUSE		CUBIC FT.					
	O V E IVI E IVI I		SIZE OF ELL.		CUBIC FT.					
Ne	TRUCTIO		Or tible.		CODIC FI.					
	-00	,	NO OF POOLES		CELLER					
ATERIAL Hove NO. OF ROOMS					SEWER		WATER			
AT			BATH OR TOILET		HOW FINIS	HED	ATTIC			
NISHE	ED ATTIC		BARN OR OUT	HOUSE		CONDITIONS	FAIR POOR			
					ROLL					
LL ).	DATE	LAND	IMPROVEMENT	TOTAL	No.	DATE	LAND	IMPROVEMENT	TOTAL	
	1919-20				22	1935-36	200	400	600	
	1920-21				22	1936-37	100	200	300	
22	1921-22	200	400	600	22	1937-38	100	200	300	
22	1922-23	200	400	600	22	1938-39	100	200	300	
12	1923-24			600	22	1939-40	100	200	300	
		200	400	,			100	100	300	
2	1924-25	300	400	600	72	1940-41	100	700	300	
22	1925-26	200	400	600	n	1941-42	100	100	200	
2	1926-27	200	400	600	22	1942-43	100	200	300	
2	1927-28	200	400	600	11	1943-44	100	100	500	
12	1928-29	200	Hou	600	22	1944-45	100	200	500	
2	1929-30	200	400	600	22	1945-46	100	200	500	
100	1930-31	300		600	22		100	200	510	
12			400		41-42	1946-47	100	200		
2_	1931-32	200	400	600	71-42	1947-48	100	100	5-00	
. 2_	1932-33	200	400	600		1948-49		_ = 7 1		
2	1933-34	200	460	600		1949-50		× ×		
٤	1934-35	200	400	600	-	1950-51				





TRE	ET (	Ahrenie	//		NO.		WARD			
WNE		Alex &	Day mark		1.4	TRANSFER				t
	ESS	mus a	aroung			IRANSPER	FROM	19		
AND		LOT No.	PLAN No.	RC	AREA		SQ. FT.	19	VALUE	
					CUBIC FT.		3W. FI.		VALUE	
MPR	OVEMEN.		SIZE OF HOUSE		CUBIC FT.					
ONS	TRUCTIO				00570 111					
IATER			NO. OF ROOMS		SEWER		WATER			
EAT	INL		BATH OR TOILET		HOW FINIS	HED	ATTIC			
	ED ATTIC		BARN OR OU		HOW THEIR	CONDITIONS	GOOD			
	n .			Sup of	Lit		POOR			
DLL io.	DATE	LAND	IMPROVEMENT	TOTAL	ROLL No.	DATE	LAND	IMPROVEMENT	TOTAL	
	1919-20				26	1935-36	100	200	300	
	1920-21				26	1936-37	100	200	300	
26	1921-22	100	300	400	26	1937-38	100	200	300	
26	1922-23	100	300	400	26	1938-39	100	200	300	
25	1923-24	100	300	400	36	1939-40	100	200	300	
26	1924-25	100	300	400	26	1940-41	100	200	300	
26	1925-26	100	300	400	26	1941-42	100	300	300	
26	1926-27	100	300	400	26	1942-43	100	200	300	
36	1927-28	100	200	300	26	1943-44	100	200	300	
26	1928-29	100	200	300	26	1944-45	100	200	301	
36	1929-30	100	500	300	26	1945-46	100	200	300	
26	1930-31	100	300	300	26.	1946-47	100	200	300	
76	1931-32	100	200	300	47	1947-48	100	200	300	3
26	1932-33	100	200	300		1948-49				à l
26	1933-34	100	200	500		1949-50				
26	1934 35	Copy of selec	ction from 102-19B, Ha	lifax Property Asses	ssment Field Card	s, 192511-1∮946, pr	ovided by Halifax	Municipal Archives		



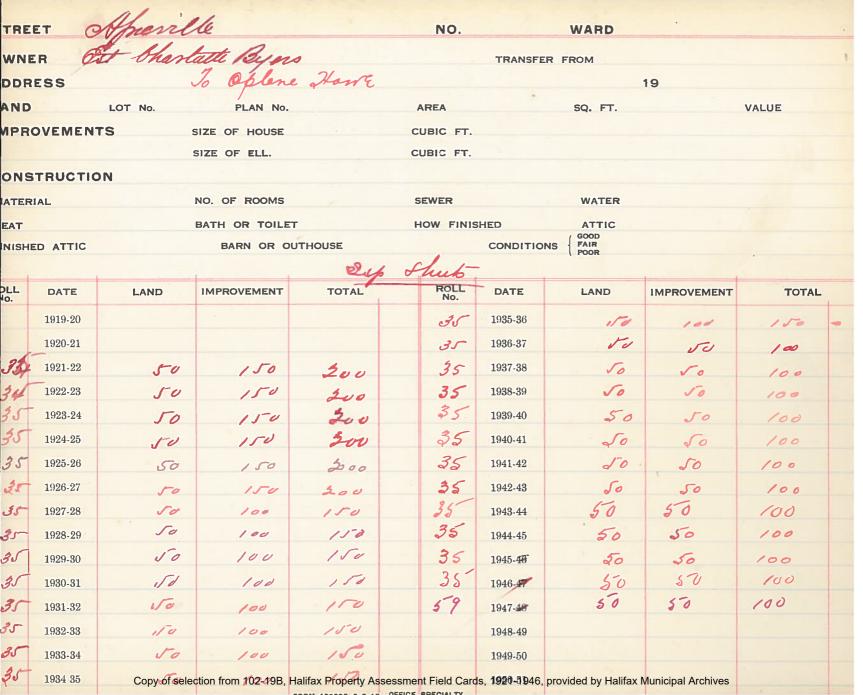
Street Of	riville	ales	et Side	No.	Wa	ard 6 C	ard No. 62
Owner W	w. barrer	4		Address	¥	(Tran	sfers on Back)
Lot No.		Sub. Div.	Plan No.	Area 300 K/	0	Sq. ft. <b>3000</b>	Value
Size of House	6 Houses	Size of Ell	Size of Ell		Total cu. ft.		Value
Const. of House	Der.	Material OVIT	d C	ellar	No. of Rooms	Finished	Attic
Heat	No. Baths	No. Toilets	Type	of Floors	Type of Finis	h No	o. of Apts.
Garage	Size	Cu. ft.		Material	Loca	tion	Erected
Street	Sidew	valk	Sewer	Water		Improvement Erected Improvement Changed	
Mortgage:			То	Amt.	Dat	e	
	Illis	and reforted	fy 6. n. 1	1. sold to	Carrey		
YEAR	LAND	IMPROVEMENT	TOTAL	YEAR	LAND	IMPROVEMENT	TOTA
1947	1500	3000	4500	1965			
1948				1966			
1949		No.		1967			
1950				1968			
1951				1969			
1952				1970			
1953				1971			
1954				1972			
1955				1973			
1956				1974			
1957				1975			
1958				1976			
1959				1977			
1960				1978			
1961				1979			
1962				1980		1	
1963				1981			
1964				1982			
	Copy of selection	on from 102-19B, Halifax P	perty Assessment Fie	eld Cards, 1921-1946, p	rovided by Halifax Mu	nicipal Archives	

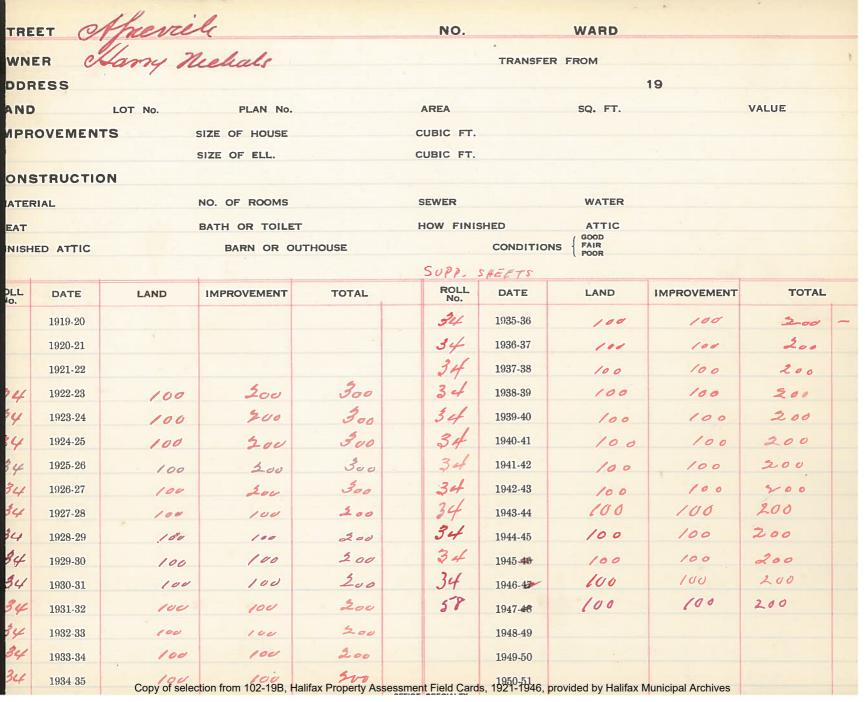
		11:1				100			Account of
TRE	ET CA	pienia			NO.		WARD		
WNE	R E	A Mille	we Man			TRANSFER			8
DDR	ESS			To Geo,	ann 2	lauty	by we	19 20 Jus Xl	welly by wires
AND		LOT No. 7	PLAN No.	85	AREA 70	× 70	SQ. FT.	90 Paris	VALUE
MPR	OVEMENT	rs s	SIZE OF HOUSE		CUBIC FT.				
			SIZE OF ELL.		CUBIC FT.				
ONS	TRUCTIO	N							
IATER	IAL		NO. OF ROOMS		SEWER		WATER		
EAT	(20)		BATH OR TOILET		HOW FINIS	HED	ATTIC ( GOOD		
INISHE	ED ATTIC		BARN OR OUT	THOUSE		CONDITION			
27.1					POLL	No.			
IO.	DATE	LAND	IMPROVEMENT	TOTAL	ROLL No.	DATE	LAND	IMPROVEMENT	TOTAL
	1919-20				35	1935-36	100	300	400 -
	1920-21				32	1936-37	100	300	400
32	1921-22	100	2400	500	32	1937-38	100	300	400
32	1922-23	100	400	500	32	1938-39	100	300	400
32	1923-24	100	400	500	32	1939-40	100	300	400
32	1924-25	100	400	500	32	1940-41	100	300	400
32	1925-26	100	400	500	35	1941-42	100	300	400
32	1926-27	100	400	500	34	1942-43	100	300	400
32	1927-28	100	300	400	32	1943-44	100	300	400
34	1928-29	100	300	1400	32	1944-45	100	300	400
32	1929-30	100	300	400	32	1945-46	100	300	400
32	1930-31	1:00	300	400	32	1946-47	100	300	400
32	1931-32	100	300	400	56	1947-48	100	300	400
32	1932-33	100	300	400		1948-49			
32	1933-34	100	300	400		1949-50			
32	1934-35	Copy of selec	tion from 102-19B, Hal	ifax Property Asses	ssment Field Cards	s, 1921-1946, pr	rovided by Halifax	Municipal Archives	

NO. WARD WNER TRANSFER FROM DDRESS AND AREA SQ. FT. VALUE LOT No. PLAN No. ROLL DLL lo. TOTAL DATE LAND IMPROVEMENT TOTAL DATE LAND IMPROVEMENT No. 31 1941-42 100 1919-20 100 1942-43 100 1920-21 100 100 190 1943-44 1921-22 31 1944-45 100 1922-23 100 31 1945-46 1923-24 100 100 200 31 100 1946-47 100 1924-25 200 200 1947-4 100 1925-26 100 1948-49 1926-27 1949-50 1927-28 100 100 1928-29 100 1950-51 100 1929-30 100 1951-52 100 1930-31 1952-53 100 100 1953-54 1931-32 100 1954-55 1932-33 100 100 1933-34 1955-56 100 1956-57 1934-35 100 1935-36 100 100 1957-58 100 1936-37 1958-59 100 100 1937-38 1959-60 1938-39 100 100 1960-61 1939-40 100 1961-62 1940-41 Copy of selection from 102-19B, Halifax Property Assessment Field Cards, 1927-1946, provided by Halifax Municipal Archives

TRE	ET (	afreer	efle		NO.		WARD	6		
WNE	ER 6	Das. R.	Johnson	- aug 31/	42-2994	TRANSFE	ER FROM See	can John	and	
DDR	ESS	Lattie 1	Grace John	son Robe	Johnson	n - Se	pt 11/44-3	994		
AND		LOT No.	PLAN No.		AREA 33	8 X/00	SQ. FT.		VALUE	
				# 44 4	le Kine					
LL io.	DATE	LAND	IMPROVEMENT	TOTAL	ROLL No.	DATE	LAND	IMPROVEMENT	TOTAL	
	1919-20					1941-42	This lot f	princily &	neludial	
	1920-21					1942-43	en le	and #30		
	1921-22				30 a.3	1943-44	50		50	
	1922-23				30 as	1944-45	50		50	
	1923-24				3 aas	1945-46	50		50	
	1924-25				30-0.3	1946-47	50		50	
	1925-26				52	1947-49	50		50	
	1926-27					1948-49				
	1927-28					1949-50				
	1928-29					1950-51				
	1929-30					1951-52				
	1930-31					1952-53				
	1931-32					1953-54				
	1932-33					1954-55				
	1933-34					1955-56				
	1934-35					1956-57				
	1935-36					1957-58				
	1936-37					1958-59				
	1937-38					1959-60				
	1938-39					1960-61				
	1939-40					1961-62				
	1940-41	Copy of selec	ction from 102-19B, Hali	fax Property Assess	sment Field Cards		provided by Halifax M	lunicipal Archives		

STI	REET	africa	rèle a Farres		NO.		WARD		
OW	NER	Len	a Fames	! Eak		TRANSF	ER FROM		
AD	DRESS	-711-55	9	a Theo.	4 Horoc			19	
LAI	ND	LOT N	o. PLAN No.		AREA /	10×100	SQ. FT.		VALUE
IMI	PROVEME	NTS	SIZE OF HOUSE		CUBIC FEE				
			SIZE OF ELL		CUBIC FEE	т			
CO	NSTRUCT	ION							
MAT	rERIAL	CELLAR	NO. OF ROOMS		SEWER		WATER	E. LIG	нт
HEA	т		BATH OR TOILET		HOW FINIS		ATTIC		
FINI	SHED ATTIC		BARN OR OU	THOUSE	co	NDITIONS FAI	R ST	REET	SIDEWALK
L.	DATE	LAND	IMPROVEMENT	TOTAL	ROLL No.	DATE	LAND	IMPROVEMENT	TOTAL
	1919-20					1935-36			
	1920-21				3013	1936-37	100	300	300
	1921-22				30 8	1937-38	100	200	300
	1922-23				30=	1938-39	100	200	300
	1923-24				305	1939-40	100	200	300
	1924-25			18	300	1940-41	100	200	300
	1925-26				30 5	1941-42	100	200	300
	1926-27				30 B.	1942-43	100	300	300
	1927-28				30-0	1943-44	100	200	300
	1928-29				30 B.	1944-45	100	200	300
	1929-30				30-B	1945-46	100	200	300
	1930-31				30-3	1946-17	100	200	300
	1931-32			*	54	1947-48	100	200	300
	1932-33					1948-49			
	1933-34					1949-50			
	1934-35	Conv. of s	selection from 102-19B, H	alifax Property Asses	ssment Field Care	1989-51046	provided by Halifay	Municipal Archives	

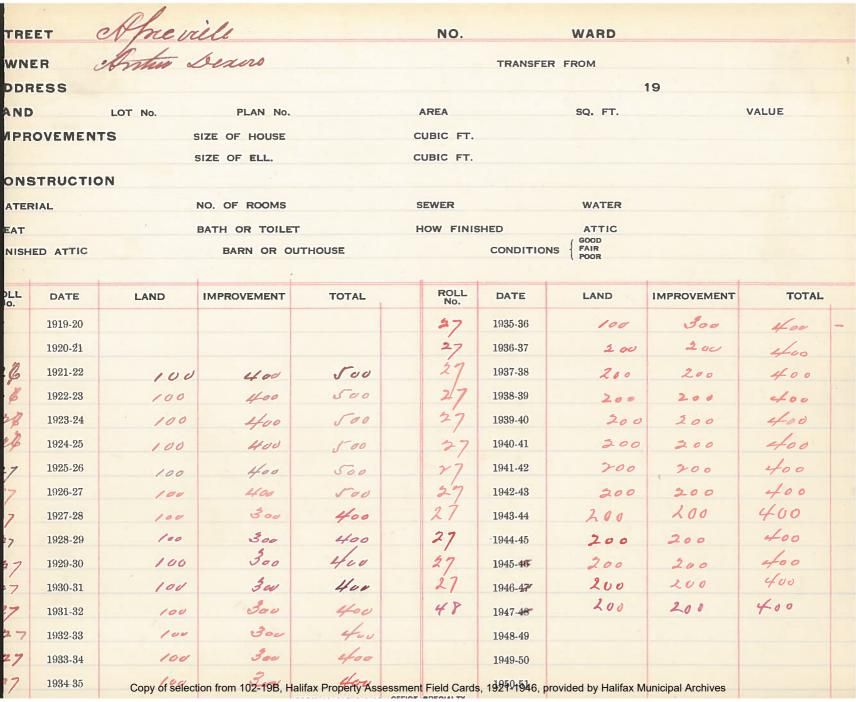




TRE	ET O	Amen	ile		NO.		WARD			
WNE		ruleau	ile Hour	5 Ar		TRANSFER	FROM			1
	ESS	- constant						19		
AND		LOT No.	PLAN No.		AREA		SQ. FT.	SQ. FT. VALUE		
/PR	OVEMENT	S s	SIZE OF HOUSE		CUBIC FT.					
	3.6()	5	SIZE OF ELL.		CUBIC FT.					
ONS	TRUCTIO	N								
ATER	NAL		NO. OF ROOMS		SEWER		WATER			
EAT			BATH OR TOILET		HOW FINIS	HED	ATTIC			
NISHI	ED ATTIC		BARN OR OU			CONDITIONS	GOOD FAIR POOR			
				Lug of	hut					
O.	DATE	LAND	IMPROVEMENT	TOTAL	ROLL No.	DATE	LAND	IMPROVEMENT	TOTAL	
	1919-20				33	1935-36	100	100	200	
	1920-21			1	33	1936-37	100	100	200	
34	1921-22	100	200	300	33	1937-38	100	100	200	
3	1922-23	100	200	300	33	1938-39	100	100	200	
3000	1923-24	100	200	300	33	1939-40	100	10.0	200	
33	1924-25	100	200	300	33	1940-41	100	100	200	
33	1925-26	100	200	300	33	1941-42	100	100	200	
33	1926-27	100	200	300	33	1942-43	100	100	200	
33	1927-28	100	100	200	33	1943-44	100	100	200	
3.5	1928-29	100	100	200	33	1944-45	100	100	200	
23	1929-30	100	100	200	33	1945- <b>45</b>	100	100	200	
33	1930-31	100	100	200	33	1946-47	100	100	200	
33	1931-32	100	100	200	5/	1947-48	100	100	200	
33	1932-33	100	100	200		1948-49				
33	1933-34	100	100	200		1949-50				
33	1934-35	Copy of selec	tion from 102-19B, Ha	alifax Property Asse	essment Field Card	s, 1921-1946, pro	ovided by Halifax	Municipal Archives		

ST	REET	afre	kele Lona Far		NO.		WARD						
OV	VNER	mo	Lena Far	rece bas		TRANS	FER FROM						
AL	DRESS							19					
LA	ND	LOT N	lo. PLAN No.		AREA		SQ. FT.		VALUE				
IM	PROVEME	NTS	SIZE OF HOUSE		CUBIC FEE	CUBIC FEET							
			SIZE OF ELL		CUBIC FEE	т							
CC	NSTRUCT	ION											
MA	TERIAL	CELLAR	NO. OF ROOMS		SEWER		WATER	E. LIG	нт				
HE	AT		BATH OR TOILET		HOW FINIS		ATTIC						
FIN	ISHED ATTIC		BARN OR OU	THOUSE	co	NDITIONS (F	GOOD FAIR POOR STF	REET	SIDEWALK				
L.	DATE	LAND	IMPROVEMENT	TOTAL	ROLL No.	DATE	LAND	IMPROVEMENT	TOTAL				
	1919-20		7			1935-36							
	1920-21				309	1936-37	300	100	300				
	1921-22				300	1937-38	200	100	300				
	1922-23				30 =	1938-39	200	100	300				
	1923-24				30 €	1939-40	200	100	300				
	1924-25				30°	1940-41	200	100	300				
	1925-26				309	1941-42	3-00	100	300				
	1926-27			2	309	1942-43	400	100	300				
	1927-28				30 a	1943-44	200	100	300				
	1928-29				30 a	1944-45	200	100	300				
	1929-30				30 a	1945-46	200	100	300				
	1930-31				30-a	1946-47	200	100	300				
	1931-32				53	1947-48	200	100	300				
	1932-33					1948-49	-						
	1933-34					1949-50							
	1934-35	Copy of	selection from 102-19B, Ha	alifax Property Asses	ssment Field Car	1950-51 ds, 1921-1946	6, provided by Halifax	Municipal Archives					

		4	6							
TRE		m pieve	P	0	NO.		WARD			
WNI	ER	mm Jaw	mune !	James		TRANSFE	R FROM			- 4
DDF	RESS		Bruse A	armee Ad	unel mi	4 3/1721	To lue	au Johnsta	m 21/193	13
AND		LOT No.	PLAN No.		AREA	E8×100	SQ. FT.		VALUE	
DLL No.	DATE	LAND	IMPROVEMENT	TOTAL	ROLL No.	DATE	LAND	IMPROVEMENT	TOTAL	
	1919-20			Mary 15	30	1941-42	200	200	400	
	1920-21				30	1942-43	400	200	400	
20	1921-22	300		300	30	1943-44	150	200	350	
30	1922-23	300		300	30	1944-45	150	200	350	
90	1923-24	300		300	30	1945-46	150	200	350	
PM .	1924-25	300		300	30	1946-47	150	200	350	
30	1925-26	300		300	57	1947-49	150	200	350	
30	1926-27	300		300		1948-49				
30	1927-28	200		200		1949-50				
30	1928-29	200		200		1950-51				
20	1929-30	200		200		1951-52				
30	1930-31	3.00		200		1952-53	*			
3c	1931-32	300	200	400		1953-54				
30	1932-33	200	200	400		1954-55				
30	1933-34	200	200	400		1955-56				
30	1934-35	200	200	400		1956-57				
80	1935-36	200	2.00	400		1957-58				
7c	1936-37	300	200	400		1958-59				
30	1937-38	200	200	400		1959-60				
50	1938-39	200	200	400		1960-61				
0	1939-40	200	200	400		1961-62				
5	1940-41	Copy of select	ion from 102-19B, H	alifax Property Asse	essment Field Card	1962-63 s, 1921-1946, <sub>l</sub>	provided by Halifax I	Municipal Archives		



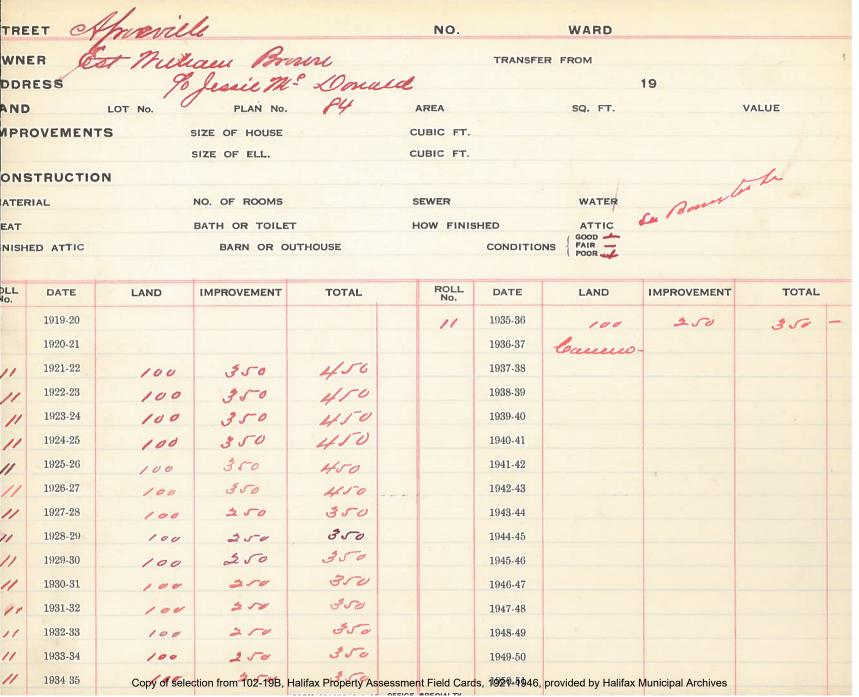
		M.	11.		210		144.6.77		THE PLANT	
TRE		n pieno	ce en e u	1	NO.		WARD			
WNE	100	m Jess	ie ME L	orgald		TRANSFER	-	0000 /		
DDR	RESS		10	fas n A	Namelter aprologe I			o beford Homelton- July 31/4		
AND		LOT No.	PLAN No.		AREA		SQ. FT.	,,	VALUE	
DLL lo.	DATE	LAND	IMPROVEMENT	TOTAL	ROLL No.	DATE	LAND	IMPROVEMENT	TOTAL	
	1919-20				39	1941-42	200	400	600	
	1920-21				49	1942-43	400	400	600	
P	1921-22	300		300	29	1943-44	200	400	600	
F	1922-23	300		300	29	1944-45	200	400	600	
1	1923-24	300		300	29	1945-46	200	400	600	
200	1924-25	300		300	29	1946-47	200	400	600	
9	1925-26	300		300	50	1947-48	200	400	600	
20	1926-27	300		300		1948-49				
9	1927-28	200		200		1949-50				
9	1928-29	200		200		1950-51				
9	1929-30	200		200		1951-52				
9	1930-31	3.00		300		1952-53				
9	1931-32	200		500		1953-54				
9	1932-33	200		200		1954-55				
29	1933-34	200		200		1955-56				
-9	1934-35	free to Bas				1956-57				
29	1935-36					1957-58				
9	1936-37	300	400	300		1958-59				
29	1937-38	300	400	3600		1959-60				
4	1938-39	200	400	600		1960-61				
9	1939-40	200	400	600		1961-62				
9	1940-41	Copy of selec	ction from 102-19B, Hal		sment Field Card	1962-63 Is, 1921-1946, p	provided by Halifax	Municipal Archives		

TRE		Africa	ile	-1-1	NO.		WARD 6		
WN		4. 71.0	Irhusmo	got lem	V. M. the	TRANSFE	-		Lugh
	RESS			1 0 200		King-		, Collector	Feb 78/44
AND		LOT No.	PLAN No.		AREA	0	SQ. FT.		VALUE
OLL No.	DATE	LAND	IMPROVEMENT	TOTAL	ROLL No.	DATE	LAND	IMPROVEMENT	TOTAL
	1919-20				28	1941-42	400		400
	1920-21			300	28	1942-43	400		400
20	1921-22	300		300	28	1943-44	400		400
Z	1922-23	300		300	28	1944-45	400		400
2	1923-24	300		300	28	1945-48	400		400
7	1924-25	300		300	28	1946-47	400		400
28	1925-26	300		300	49	1947	400		400
24	1926-27	300		300		1948-49			
28	1927-28	200		200		1949-50			
26	1928-29	200		200		1950-51			
28	1929-30	200		300		1951-52			
51	1930-31	200		300		1952-53			
24	1931-32	200		200		1953-54			
26	1932-33	200		200		1954-55			
28	1933-34	200		200		1955-56			
34	1934-35	200		200		1956-57			
2F	1935-36	200		200		1957-58			
2 6	1936-37	400		400		1958-59			
-8	1937-38	400		400		1959-60			
28	1938-39	400		400		1960-61			
9	1939-40	400		400		1961-62			
28	1940-41	Copy of select	tion from 102-19B, Hal	ifax Property Assess	ment Field Cards	1962-63 , 1921-1946, p	rovided by Halifax N	Municipal Archives	

TRE	ET C	Previe	le		NO.		WARD			
WNE	ER /	ellane	Canan	/		TRANSFER	FROM			3
DDR	ESS	7. 21. m	, the Ki	ng aug 11	1/41- 275	7		19		
AND		LOT No.	PLAN No.		AREA		SQ. FT.		VALUE	
MPR	OVEMENT	rs s	SIZE OF HOUSE		CUBIC FT.					
			SIZE OF ELL.		CUBIC FT.					
ONS	TRUCTIO	N								
ATER	IAL		NO. OF ROOMS		SEWER		WATER			
EAT			BATH OR TOILE	г	HOW FINIS	HED	ATTIC			
INISHI	ED ATTIC		BARN OR O	UTHOUSE		CONDITIONS	GOOD FAIR POOR			
OLL io.	DATE	LAND	IMPROVEMENT	TOTAL	ROLL No.	DATE	LAND	IMPROVEMENT	TOTAL	
	1919-20				36	1935-36	100	Pod	1000	-
	1920-21				36	1936-37	200	400	600	
36	1921-22	200	foo	1000	36	1937-38	200	400	600	
36	1922-23	200	1000	1500	36	1938-39	200	400	600	
36	1923-24	200	1000	1400	36	1939-40	200	400	600	
36	1924-25	200	1000	1400	36	1940-41	200	400	600	
36	1925-26	200	1000	1200	36	1941-42	200	400	600	
36	1926-27	300	1000	1200	36	1942-43	3000	Kemoned	3000	4
36	1927-28	200	foo	1000	36	1943-44	3000		3000	-
36	1928-29	200	for	1000	36	1944-45	3000		3000	
36	1929-30	200	Foo	1000	36	1945-4	3000		3000	
36	1930-31	200	Foo	1000	36	1946-47	3000		3000	
36	1931-32	200	Food	1000	60-61	1947-48	3000		3000	
36	1932-33	200	Foo	1000		1948-49				
36	1933-34	200	Foo	1000		1949-50				(8)
36	1934 35	Copy of select	tion from 102-19B, H	alifax Property Asses	ssment Field Cards	, 1 <mark>9250-19</mark> 46, prov	vided by Halifax M	lunicipal Archives		

Africanelle (Fairvised & W. S. Gattingen St) Land - 1.700 050 59.71 Impto. effice 38 x 20 x 15. 11. 400 cu. fr. Buns ( Nonce #1 52 x 2 6 x 15 - 18 720 " Staff stance 64×22×15 21120 " "

TRE	FT 0	Phen	ili		N	0.		WARD 6			8
WN	4		red A	11							2
	RESS	es cai	ra con	uu eu	u		TRANSFER	FROM	19		
AND		LOT No.	PLAN No.	AT-	AREA			SO ET	19	VALUE	
	OVEMEN		SIZE OF HOUSE		CUBIC			SQ. FT.		VALUE	
WIFN	OVENIEN		SIZE OF HOUSE		CUBIC						
ONS	STRUCTIO				00210						
ATER			NO. OF ROOMS		SEWEF	₹		WATER			
EAT			BATH OR TOILET	-		FINISH	ED	ATTIC			
	ED ATTIC		BARN OR OL				CONDITIONS	GOOD FAIR POOR			
			*							*	
DLL 40.	DATE	LAND	IMPROVEMENT	TOTAL	RO	DLL lo.	DATE	LAND	IMPROVEMENT	TOTAL	
	1919-20				2	5	1935-36	100	400	tor	
	1920-21				2	v-	1936-37	100	200	300	-
me	1921-22	100	400	500	2	5	1937-38	100	200	800	
me	1922-23	100	400	500	v 2	5	1938-39	100	200	300	
ref	1923-24	100	400	500	2	5	1939-40	100	200	300	
ry	1924-25	100	400	500	3	25	1940-41	100	200	300	
25	1925-26	100	400	500	7.	51	1941-42	100	200	300	
31	1926-27	100	400	100	2	5	1942-43	100	200	300	
21	1927-28	100	400	500	2.	5	1943-44	100	200	300	
25	1928-29	100	400	500	20	SE .	1944-45	100	200	300	
25	1929-30	100	400	500	2	5	1945-46	100	200	300	
35	1930-31	100	400	500	2:		1946-47	100	200	300	
21	1931-32	100	400	500	8	8	1947-48	100	200	300	
21	1932-33	100	400	500	8 1		1948-49				
25	1933-34	100	400	500			1949-50				
25	1934-35	Copy of selec	tion from 102-19B, Ha	alifax Property Ass	essment Field	Cards,	1950-51 1921-1946, prov	ided by Halifax I	Municipal Archives		



	1.00	M								
TRE	ET C	V previ	elle			NO.	41	WARD	11 - 1	kene,
WNE	ER 6	Pertraus	Shuck	shauk	1 se	e aces	TRANSFER	FROM	shelinko za	~11/41-1928
DDR	ESS		9	To love &	rona	u v	% N. 74. ~	the King &	7949 11/41-	2757,
AND		LOT No.	PLAN No.		AR	EA		SQ. FT.		VALUE
/PR	OVEMENT	S s	SIZE OF HOUSE		CUE	BIC FT.				
			SIZE OF ELL.		CUE	BIC FT.				
ONS	TRUCTIO	N								
ATER	IAL.		NO. OF ROOMS		SEV	WER		WATER		
EAT			BATH OR TOILET		НО	W FINIS	HED	ATTIC ( GOOD		
NISHI	ED ATTIC		BARN OR OUT	THOUSE			CONDITIONS			
o.	DATE	LAND	IMPROVEMENT	TOTAL		ROLL No.	DATE	LAND	IMPROVEMENT	TOTAL
	1919-20					37	1935-36	200	400	600 -
	1920-21					37	1936-37	200	true	888
37	1921-22	200	500	700		37	1937-38	200	400	600
77	1922-23	200	500	700		37	1938-39	200	400	600
37	1923-24	200	500	700		37	1939-40	200	400	600
37	1924-25	200	500	700		37	1940-41	200	200	500
37	1925-26	200	500	700		37	1941-42	200	300	500
	1926-27	200	For	700		37	1942-43	how seen	luded in G	J36.
37	1927-28	200	400	600			1943-44			
37	1928-29	200	400	600			1944-45			
97	1929-30	200	400	600			1945-46			
37	1930-31	500	400	600			1946-47			
37	1931-32	200	Hoc	600			1947-48			
37	1932-33	200	400	600			1948-49			
37	1933-34	200	400	600			1949-50			
37	1934-35	Copy of selec	ction from 102-19B, Ha	lifax Property Ass	essment f	Field Card	ls, <b>1929-</b> 4946, pi	rovided by Halifax I	Municipal Archives	

TRE	ET G	Phubiel	4		NO.		WARD		
	-	4/2 4	Muse	0)		TDANSEED E	POM		
	TRANSFER FROM  TRANSFER FROM  Jo Nora Lectica Bertity to Lection/Eple  D LOT NO. PLAN NO. AREA SQ. FT. VALUE  ROVEMENTS SIZE OF HOUSE CUBIC FT.  SIZE OF ELL. CUBIC FT.  STRUCTION  TRANSFER FROM  Jo Nora Lectica Bertity to Lection/Eple  CUBIC FT.  STRUCTION  TRANSFER FROM  JO NORA Lectica Bertity to Lection/Eple  CUBIC FT.  STRUCTION  TRANSFER FROM  JO NORA Lectica Bertity to Lection/Eple  CUBIC FT.  STRUCTION  TRANSFER FROM  JO NORA Lectica Bertity to Lection/Eple  CUBIC FT.  STRUCTION  TRANSFER FROM  JO NORA Lectica Bertity to Lection/Eple  CUBIC FT.  STRUCTION  TRANSFER FROM  JO NORA Lectica Bertity to Lection/Eple  CUBIC FT.  STRUCTION  TRANSFER FROM  JO NORA Lectica Bertity to Lection/Eple  CUBIC FT.  STRUCTION  TRANSFER FROM  JO NORA Lectica Bertity to Lection/Eple  CONDITIONS  FAIR  POOR  POOR  FAIR  POOR								
AND		LOT No.							/ALUE
					CUBIC FT.	2 4			
	0 1 2 111 2 1 1								
ONS	TRUCTION								
			NO. OF ROOMS		SEWER		WATER		
EAT			BATH OR TOILE	т	HOW FINIS	HED	ATTIC		
	ED ATTIC						FAIR		
							POOR		
DLL Io.	DATE	LAND	IMPROVEMENT	TOTAL	ROLL No.	DATE	LAND	IMPROVEMENT	TOTAL
	1919-20					1935-36			
	1920-21					1936-37	-		
38	1921-22	200	300			1937-38			
36	1922-23	200	300			1938-39			
16	1923-24	200	300			1939-40			
P	1924-25	new sections	de cu Frest	this Assence	-	1940-41			
	1925-26					1941-42			
	1926-27					1942-43			
	1927-28					1943-44			
	1928-29					1944-45			
	1929-30					1945-46			
	1930-31					1946-47			1737
	1931-32					1947-48			
	1932-33					1948-49			
	1933-34					1949-50			
	1934-35	Copy of selec	tion from 102-19B, F	Halifax Property Assessr	ment Field Card	s, 1921-1946, prov	ided by Halifax	Municipal Archives	

STREET	africe	viele ( Mentole ( au	est Side	NO.		WARD	6	
OWNER &	et. Elizah	eth mantel	ey		TRANSF	ER FROM		
ADDRESS	0	(au	ine man	tley)			19	
LAND	LOT N			AREA		SQ. FT.		VALUE
IMPROVEM	ENTS	SIZE OF HOUSE		CUBIC FEE	т			
		SIZE OF ELL		CUBIC FEE	т			
CONSTRUC	TION							
MATERIAL	CELLAR	NO. OF ROOMS		SEWER		WATER	E. LIC	энт
HEAT		BATH OR TOILET		HOW FINIS		ATTIC		
FINISHED ATTI	С	BARN OR OU	THOUSE	CO	NDITIONS (FAI	R OR S	FREET	SIDEWALK
L DATE	LAND	IMPROVEMENT	TOTAL	ROLL No.	DATE	LAND	IMPROVEMENT	TOTAL
1919-20					1935-36			
1920-21					1936-37			
1921-22					1937-38			
1922-23					1938-39			
1923-24					1939-40			
1924-25				166.	1940-41	100	100	200
1925-26				165	1941-42	100	100	200
1926-27				16B	1942-43	100	100	200
1927-28				16-3	1943-44	100	100	200
1928-29				16 8.	1944-45	100	100	200
1929-30				16B	1945-46	100	100	200
1930-31				16-8	1946-47	100	100	200
1931-32				35	1947-48	100	100	200
1932-33					1948-49		.,	
1933-34					1949-50			
1934-35		selection from 102-19B, Ha			1950-51			