Mobilizing Universities to Solve Wicked Problems in HRM: Where Does the Water Go?

Dr. Linda Campbell & Dr. Jonathan Fowler, Saint Mary's University



NYC skyline. SOURCE: Lower Manhattan Coastal Resiliency Project, https://www1.nyc.gov/site/Imcr/index.page



1

*TAIn exuberantly written and beautifully illustrated exploration of pre-European Gotham." San Francisco Chronicle

A NATURAL HISTORY OF NEW YORK CITY

ERIC W. SANDERSON Illustrated by Markley Boyer

MAN

Dr. Eric Sanderson, Founder and Director, The Mannahatta Project. Photo by Julie Larsen Maher ©WCS

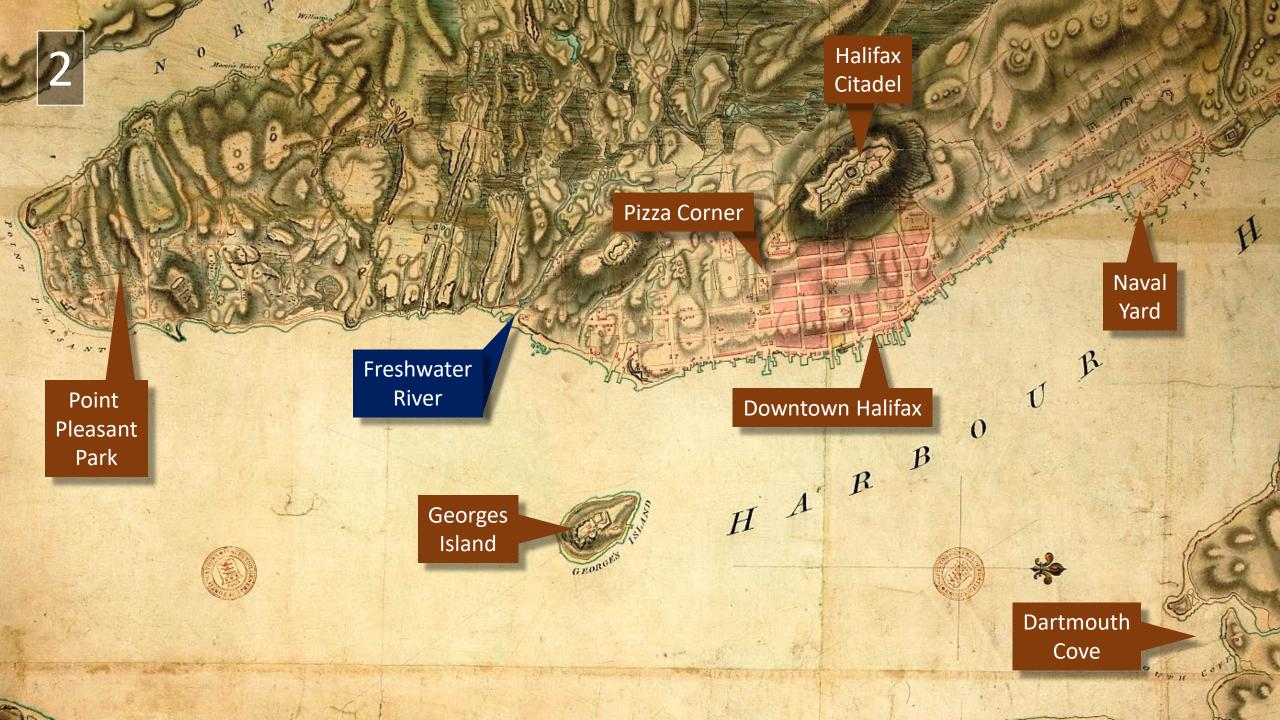
A DURING THE STORE STORE STORE STORE

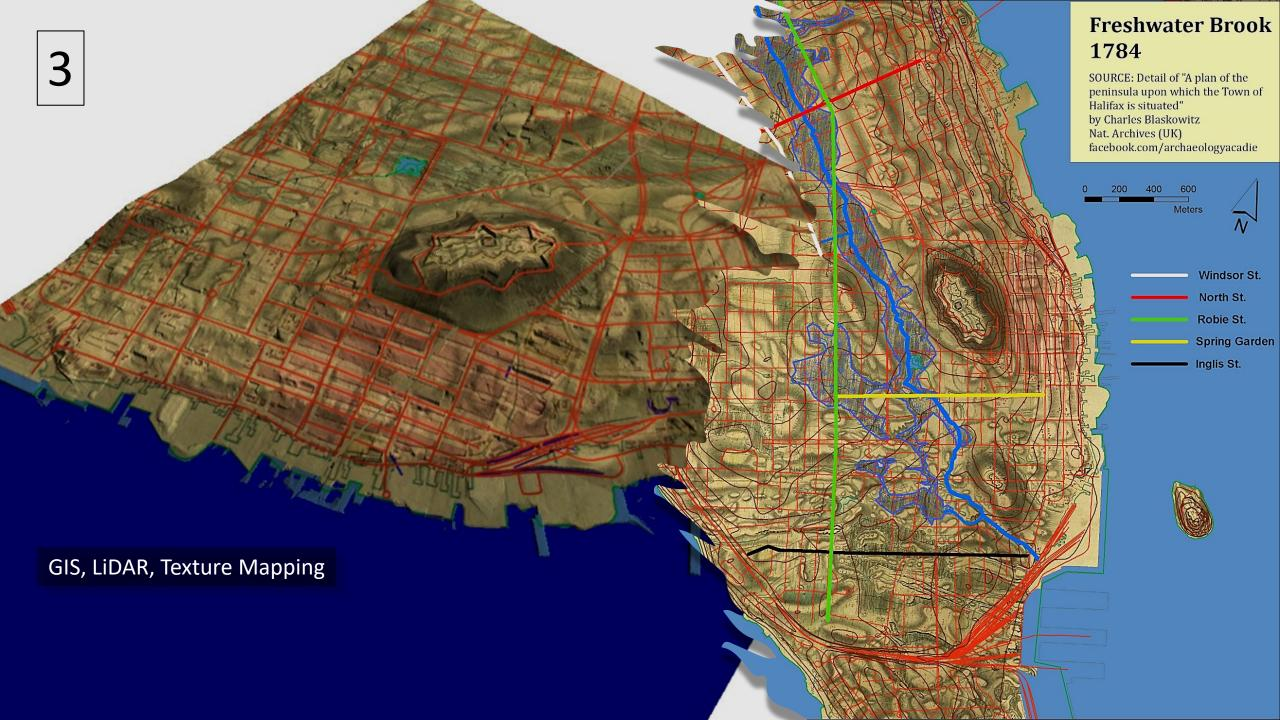
11

REFERENCES De Sur gene albert and Sense Autor als Barris albert and Sense Autor albert albert albert albert and albert albert albert albert albert albert de star functions

to a second second second second second

and showed in the Annual Ar





4 Why understanding historical water flows & water flow patterns is important?

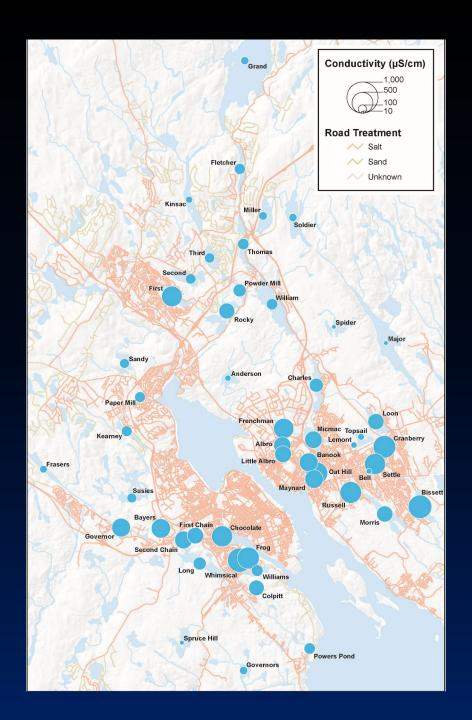
- Case study: road salt and brine from HRM Winter Operations & private winter maintenance.
- SMU Biology honours thesis Sahana Kanabar

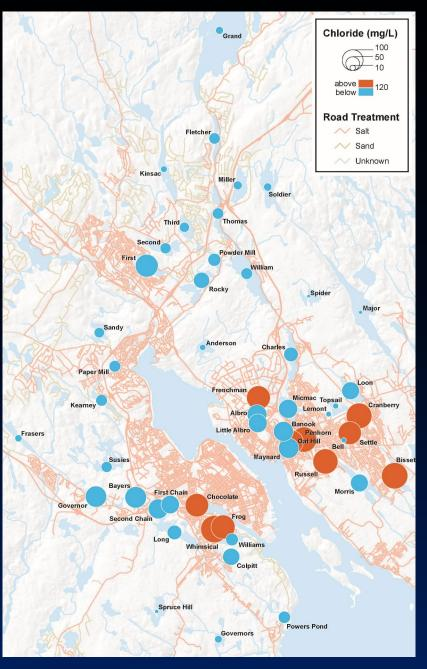












Data from:

- 2000 Synoptic Survey of HRM lakes.
- HRM Winter Operations.
- NS TIR Highways Maps by Greg Baker, SMU Geography

Results consistent with: Scott et al. 2019. J. Env Mgmt. Patriquin, 2015.





Shall we work together?

Dr. Linda Campbell Dept. of Environmental Science LM.Campbell@smu.ca Dr. JonathanFowler Dept. of Anthropology jonathan.fowler@smu.ca



One University. One World. Yours.