REVISED August 2, 2023



P.O. Box 1749 Halifax, Nova Scotia B3J 3A5 Canada

Item No. Info Item 2
Transportation Standing Committee
July 27, 2023

TO: Chair and Members of Transportation Standing Committee

SUBMITTED BY:

Cathie O'Toole, Chief Administrative Officer

DATE: June 27, 2023

SUBJECT: Strategic Road Safety Plan – 2023 Annual Report

INFORMATION REPORT

ORIGIN

Item 14.2.2 of the July 17, 2018, session of Halifax Regional Council:

MOVED by Councillor Nicoll, seconded by Councillor Cleary

THAT Halifax Regional Council:

3. Direct staff to provide annual information reports to Transportation Standing Committee regarding the implementation of the Strategic Road Safety Framework.

MOTION AS AMENDED PUT AND PASSED UNANIMOUSLY.

LEGISLATIVE AUTHORITY

Section 4(g) of the Terms of Reference for the Transportation Standing Committee provides that the duties and responsibilities of the Committee include "providing input and review of road and pedestrian safety".

BACKGROUND

The Strategic Road Safety Framework (SRSF), adopted by Regional Council in July 2018, is Halifax Regional Municipality's initial road safety framework that aims to reduce fatalities and injuries on roadways within the Region. The Framework is based on a Towards Zero approach, to reduce transportation fatalities and injuries to zero by the year 2038. The Framework also sets a short-term goal of a 20% reduction of fatal and injury collisions by the end of 2023. With the five-year Framework concluding at the end of 2023, a new Road Safety Strategy will be developed for Council approval in 2024, to build and improve upon the work achieved within the 2018 SRSF.

The progress achieved within 2022/23, as well as the planned actions and countermeasures which form the Plan for 2023/2024, are presented herein, with full details in **Attachment 1: Strategic Road Safety Plan – 2023 Annual Report**.

DISCUSSION

1. Strategic Road Safety Plan Projects, 2022/23

The progress on engineering countermeasures in 2022/23 continued to build and expand on existing programs and practices. Table 1 presents the target and completed values for engineering countermeasures in 2022/23.

Table 1: Engineering Countermeasures, Target and Completed (2022/23)

Action Item	2022/23 Target	2022/23 Completed
Leading Pedestrian Intervals (LPI)	20	23
Rectangular Rapid Flashing Beacons (RRFB)	20	58
Accessible Pedestrian Signals (APS)	15	13
Traffic Calming Installations	91	80 ¹
40 km/h Neighbourhoods	7	9
Advance Yield Lines (Expanded Pilot)	5	5
Concrete Curb Extensions	18	17
Tactical Temporary Curb Extensions	19	5
Protected Bike Lanes (km)	0.66	0.66
Multi-use pathways (km)	1.39	1.35
Sidewalk – Renewal (km)	3.9	2.9

¹ Note: Thirteen traffic calming projects from 2022 were unable to be completed within the construction season and were carried over to 2023/24.

In addition to the engineering countermeasures presented in **Table 1**, HRM worked on the following road safety projects and studies:

- Intersection Pilot Projects & Micro Traffic Evaluations
- Speed Display Signs
- School Zone Traffic Calming
- Speed Cushions
- Raised Crosswalks
- RA-5 Crosswalks
- Corridor Speed Management
- Education Efforts
- Enforcement Efforts

> Traffic enforcement reports for Halifax Regional Police and Halifax District RCMP are found in **Appendix C: 2022 Traffic Enforcement Statistics**.

2. Road Safety Program Results, 2022/23

In 2022 there were a total of 11 fatal collisions and 776 injury collisions which occurred on roadways within the Halifax Regional Municipality, including roadways under provincial jurisdiction. Fatal and injury collisions per 100,000 population have been reduced by 11.6% in comparison to the baseline statistics; an average of 2018 and 2019 collision data.

Figure 1 shows the fatal and injury collisions per 100,000 population, demonstrating the trendline required to meet Council's goal of a 20% reduction in fatal and injury collisions by 2023. It is assumed that the lower number of fatal and injury collisions in the year 2020 was influenced by changes to travel behaviour and reduced traffic volumes resulting from the Covid-19 pandemic.

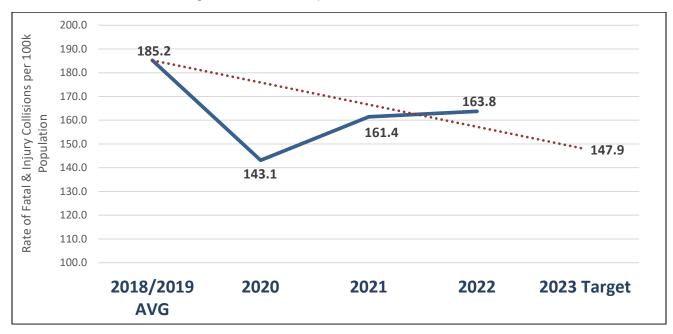


Figure 1: Road Safety Progress, Collision Rate per 100k Population 2018-2022

Data is drawn from closed collision files received from Halifax Regional Police and Royal Canadian Mounted Police as of April 13, 2023. Future reports may vary.

For comparison purposes, available public data was obtained from a selection of comparable Canadian jurisdictions. Figure 2 provides fatal and injury collisions for 2018 through 2021, normalized by 100,000 population. At the time of preparing this report, most jurisdictions contacted were not yet able to provide finalized fatal and injury collision statistics for 2022.

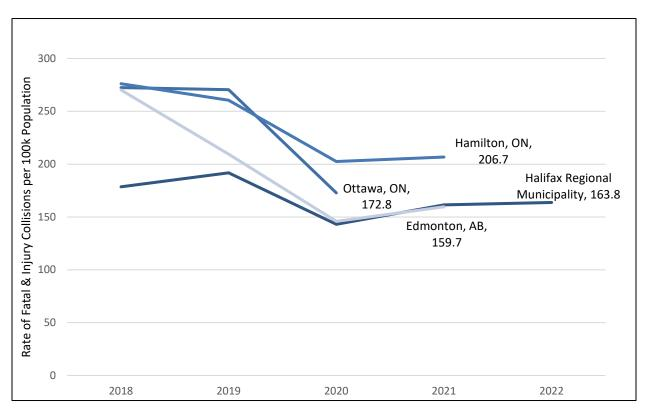


Figure 2: Rate of Fatal & Injury Collisions per 100k Population; Comparison of Canadian Cities

3. Strategic Road Safety Plan Projects, 2023/24

The Strategic Road Safety Plan for 2023/2024 will continue to build on previous work by expanding the data-driven engineering countermeasures and collaborating with partners to educate and enforce strategic initiatives.

Physical Countermeasures

Traffic Management will continue to expand the installation of traffic safety countermeasures such as leading pedestrian intervals (LPI), rectangular rapid flashing beacons (RRFB), accessible pedestrian signals (APS), advanced yield lines at multi-lane marked crosswalks, neighbourhood speed limit reductions, and traffic-calmed streets. The municipality will also continue to make improvements to pedestrian and bicycle facilities through the implementation of the Integrated Mobility Plan (IMP), the Active Transportation Priorities Plan, and the adoption of a complete streets design philosophy. The Tactical Urbanism program will also test pilot projects to enhance the pedestrian and bicycle realms. Specific installation targets for 2023/24 are identified in **Table 2** below.

Table 2: Planned Engineering Countermeasures 2023/24

Action Item	2023/24 Target
Leading Pedestrian Intervals (LPI)	20
Rectangular Rapid Flashing Beacons (RRFB)	49
Accessible Pedestrian Signals (APS)	15
Traffic Calming Installations	81
40 km/h Neighbourhoods	10
Advance Yield Lines	5
Concrete Curb Extensions	28
Tactical Temporary Curb Extensions	14
Protected Bike Lanes (km)	2.5
Local Street Bikeway (km)	5.9
Multi-use pathways (km)	1.8
Sidewalk - Renewal (km)	2.5
Sidewalk - New (km)	1.5

Further to the countermeasures and improvements presented in Table 2, work will be undertaken on the following road safety projects:

- Intersection Improvements
 - Road Safety will support the design and implementation of both new infrastructure and infrastructure upgrades at locations identified in the 2023/24 Capital Plan for Road Safety Improvements.
- Top Ten Priority Intersections
 - Staff will conduct road safety reviews at the ten highest priority intersections, as identified in **Appendix D**. Staff will develop an implementation plan and timeline for each of the priority intersections.
- Protected Turning Movements
 - > Staff will prepare a plan for implementing protected turning movements at intersections identified in the June 2022 report "Protected Turn Movements for Pedestrian Safety".
 - > Staff will consider the use of protected turning movements in the development of the road safety plans for each of the Top Ten Priority intersections identified in **Appendix D**.
- High Visibility Crosswalks at Signalized Intersections
 - > Staff will undertake a research project, using funding received through a federal grant, to evaluate the effectiveness of high visibility zebra crosswalk markings on improving pedestrian safety at signalized intersections.
- School Zone Traffic Calming
 - > Traffic Management will continue to prioritize traffic calming in school zones and will assess the use of speed display signs and flashing beacons where vertical deflections cannot be

used. There are 15 school zones scheduled to receive vertical deflections in the 2023/24 season. Upon completion of 2023 projects and pilots, 48 outstanding school zones remain on the list for action.

- Road Safety Open Data
 - > Staff will develop a new publicly available traffic calming application that will provide residents with a self-serve option to review traffic calming request status.
- Review of 2018-2023 Strategic Road Safety Framework (SRSF)
 - > Staff will conduct a review of the original SRSF, evaluating its strengths and areas for improvement. Staff will prepare a report to present to Council in the Fall of 2023.
- Road Safety Strategy 2024
 - Staff will develop the successor to the SRSF, the Road Safety Strategy 2024. The Strategy will set out guiding principles and performance indicators to inform and measure the work of the Road Safety program moving forward. The Strategy will be presented to Council at the end of the 2023/24 fiscal year.

Education is a significant component of the three E's of road safety countermeasures (engineering, enforcement, and education). As funding for road safety education was cut for the 2022/23 budget year, staff have continued to work through available internal resources for general communication efforts.

The capital budget approved by Regional Council for Road Safety Improvements in 2023/24 is \$5,500,000, representing the largest investment in the Road Safety Improvements budget to date. **Figure 3** shows the Road Safety Improvements budget allocations over the last several years of the Plan. In considering the investments below, it is important to note that HRM is experiencing considerable inflationary pressures in all construction work. Depending on the nature of the engineering countermeasures, HRM has experienced between 6-100% increases over the last year in construction costs, with an average of approximately 25%. Inflation is expected to be a factor for several years which means that, without further significant investment, the number of countermeasures that staff is able to deliver, will decline in future years.




Figure 3: Road Safety Improvements Approved Budgets, 2019/20 - 2023/24

Significant efforts have been made towards HRM's road safety goals with a 11.6% reduction in fatal and injury collisions per 100,000 population after the first three years of dedicated road safety countermeasure installations. 2022 recorded the second lowest number of fatal collisions since the plan's inception,

surpassed only by 2020, an unusual year because of the Covid-19 pandemic on traffic volumes. While progress has been made, the importance of prioritizing road safety remains, as no loss of life is acceptable.

FINANCIAL IMPLICATIONS

There are no immediate financial implications associated with this report. Additional staff resources may be identified in future capital and operating budgets to achieve road safety goals and support the evolution of the Plan.

COMMUNITY ENGAGEMENT

Community engagement was not conducted as part of this report.

ATTACHMENTS

Attachment 1 - Strategic Road Safety Plan - 2023 Annual Report

Attachment 2 - 2022 Pedestrian Collisions

Attachment 3 - 2022 Cyclist Collisions

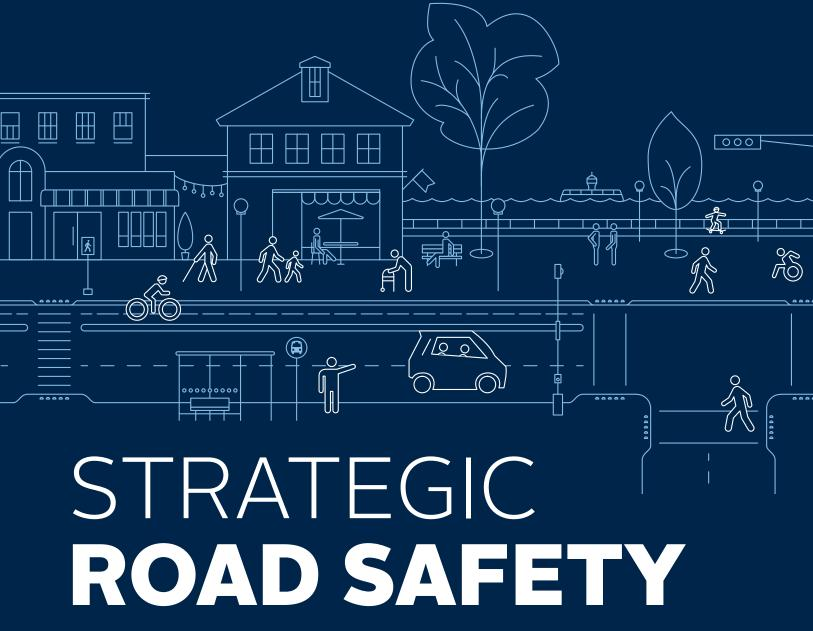
Attachment 4 - 2022 Traffic Enforcement Statistics

Attachment 5 - Top Ten Priority Intersections

A copy of this report can be obtained online at halifax.ca or by contacting the Office of the Municipal Clerk at 902.490.4210.

Report Prepared by: Sarah Rodger, P.Eng., Program Engineer, Road Safety & Transportation, 782.640.7229

Sam Trask, P.Eng., Supervisor, Road Safety & Transportation, 902.471.4393



PLAN

2023 ANNUAL REPORT

Submitted by:

Brad Anguish, Executive Director, Public Works Cathie O'Toole, Chief Administrative Officer

Report Prepared by:

Sarah Rodger, P.Eng., Program Engineer, Road Safety & Transportation Sam Trask, P.Eng., Supervisor, Road Safety & Transportation



1. Road Safety Update

In 2022, 11 fatal collisions and 768 injury collisions occurred on municipal and provincial roads within Halifax Regional Municipality. Table 1 presents the annual fatal and injury collision statistics from 2018 to 2022.

TABLE 1: FATAL AND INJURY COLLISIONS (2018 - 2022)

YEAR	TOTAL COLLISIONS	FATAL COLLISIONS	INJURY COLLISIONS	FATAL + INJURY COLLISIONS	FATAL + INJURY COLLISIONS PER 100,000 POPULATION	% REDUCTION FATAL + INJURY FROM BASELINE	% TRAFFIC REDUCTION DURING COVID-19 PANDEMIC**
2018	6,057	18	750	768	178.6	-	-
	BASELINE*				185.2		
2019	6,225	18	825	843	191.8	-	-
2020	4,575	8	634	642	143.1	22.7%	21.4%
2021	5,049	15	724	739	161.4	12.8%	11.7%
2022	5157	11	776	787	163.8	11.6%	8.3%

^{*} Baseline is average of 2018 and 2019 data

2022 recorded the second lowest number of fatal collisions since the plan's inception, surpassed only by 2020, an unusual year due to the effects of the Covid-19 pandemic on traffic volumes. Unfortunately, while fatal collisions were lower, collisions resulting in injuries increased slightly over 2021 totals, keeping the rate of total fatal and injury collisions per 100,000 population nearly consistent with the 2021 rate. While the fatality and injury (F&I) collision rate has decreased since the inception of the plan in 2018, more effort is required to continue to bring the rate down further. It is also noted that benefits related to road safety upgrades which have already been implemented may take time to be reflected in the collision data, and the cumulative effort of work to date should be assessed against the trend over multiple years, rather than a single year of data.



Figure 1 below, charts the fatal and injury collisions per 100 000 population, showing the trendline to meet Council's goal of a 20% reduction in fatal and injury collisions by 2023.

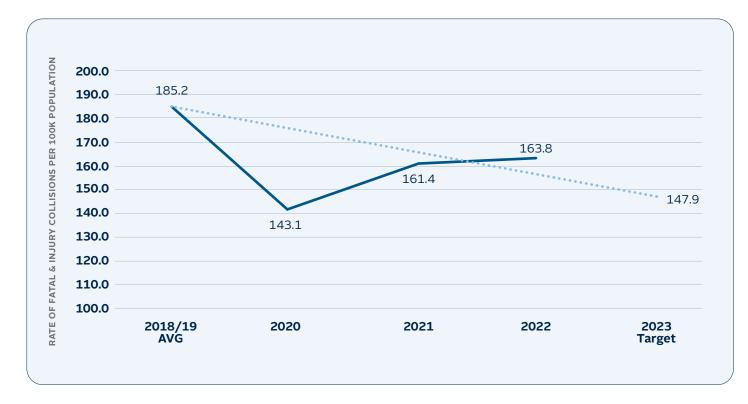


FIGURE 1: ROAD SAFETY PROGRESS, COLLISION RATE PER 100K POPULATION

Staff has reached out to other Canadian jurisdictions to seek comparison data for fatal and injury collision rates. Comparable data requested were the number of collisions resulting in at least one injury or fatality, on municipal and provincial roads within the city's jurisdiction (including provincial controlled access highways) and the population of the corresponding region. At the time of preparing this report, most jurisdictions contacted were not yet able to provide finalized fatal and injury collision statistics for 2022.

Data accuracy and consistency were cited as reasons why other jurisdictions were not prepared to provide final numbers for this report. Staff have committed to keeping in touch with colleagues nationwide to continue comparing fatal and collision rates as data becomes available.

As staff have discovered that most jurisdictions across the country do not release annual collision data for a significant period of time after the reporting year, we will be considering the same approach in the future to allow adequate time for all collision files to be closed and checked for accuracy.

^{**} Annual traffic volume reduction in comparison to 2019 traffic volumes on the Halifax Harbour Bridges. Data is drawn from closed collision files received from Halifax Regional Police and Royal Canadian Mounted Police as of April 13, 2023. Future reports may vary.

Figure 2 provides fatal and injury collisions for 2018 through 2022, normalized by 100,000 population.

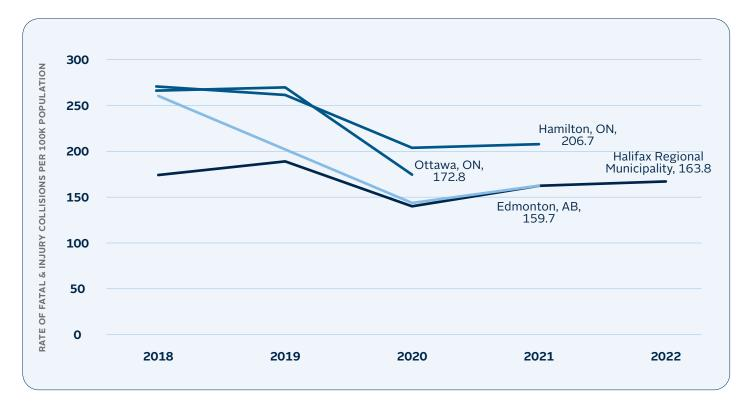


FIGURE 2: RATE OF FATAL & INJURY COLLISIONS PER 100,000 POPULATION: COMPARISON OF CANADIAN CITIES /



2. Breakdown of Collision Data

To better understand the dynamics of road safety within the municipality, annual collision data is analyzed to identify trends, and to see where efforts may be focused to move towards our road safety goals. Each breakdown presented is based on closed collision files from Halifax Regional Police and Halifax District RCMP, and future reports may vary slightly as further collision files are closed or as errors in collision files are corrected.

Figure 3 displays the type and jurisdiction of each of the 11 fatal collisions that occurred in 2022. This assessment identified three collision types. The most frequent was single vehicle, where the vehicle left the roadway due to driver inattention, excessive speed for the conditions, driver impairment by drugs or alcohol, medical distress or a combination thereof. The other two collision types included multi-vehicle incidents and a single mid-block event where a pedestrian was struck while crossing the road outside of a crosswalk.

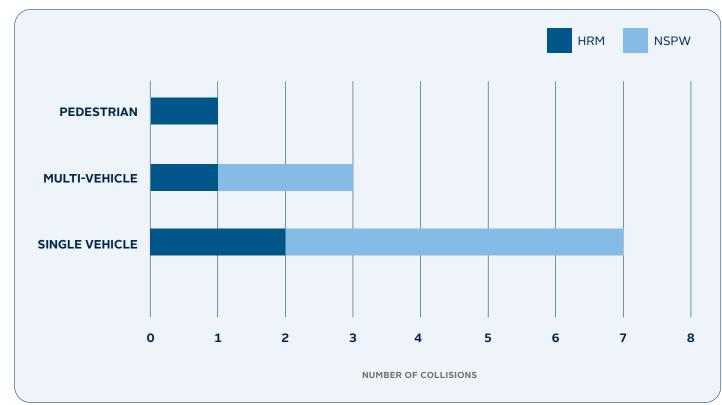


FIGURE 3: 2022 FATAL COLLISIONS BY TYPE AND JURISDICTION /

The Halifax region has a wide range of road types and contexts, from urban and suburban streets - operated by the municipality - to rural and controlled access highways operated by Nova Scotia Public Works.

Figure 4 presents a comparison of all collisions that occurred in 2022, based on collision severity type and road ownership as of 2022. While only 18 per cent of all 2022 collisions occurred on provincial roads, 64 per cent of collisions resulting in at least one fatality occurred on provincial roads. This included three fatal collisions on 100 series highways within the Halifax region, three fatal collisions on rural secondary highways and one fatal collision at a provincial urban highway interchange. For collisions resulting in injuries, the distribution between municipal and provincially owned roads experiences a similar distribution as all recorded collisions.

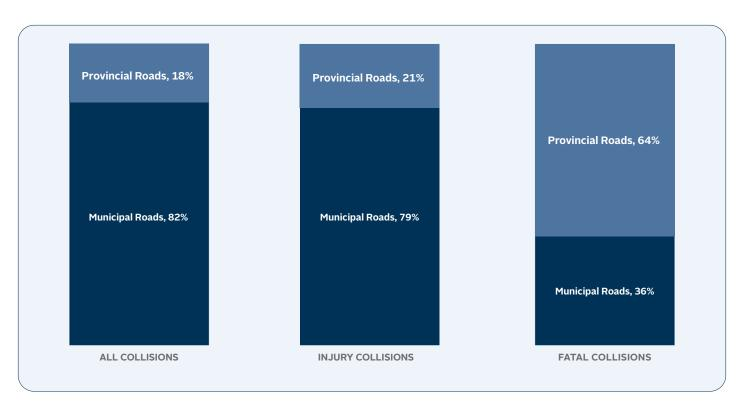


FIGURE 4: BREAKDOWN OF 2022 COLLISIONS BY MUNICIPAL AND PROVINCIAL OWNED ROADS /

The Strategic Road Safety Framework identifies seven emphasis areas for which collisions are to be tracked and countermeasures targeted. Collisions in these seven emphasis areas are tracked to determine trends and to help identify where more resources may be needed to have the greatest impact on improving road safety. Figure 5 presents the number of fatal and injury collisions for each emphasis area, since the inception of the Road Safety Framework in 2018. It is important to note there is crossover between emphasis areas (i.e. one collision could occur at an intersection, as well as involve aggressive driving and a pedestrian), therefore these values do not add up to the total number of fatal and injury collisions presented above.



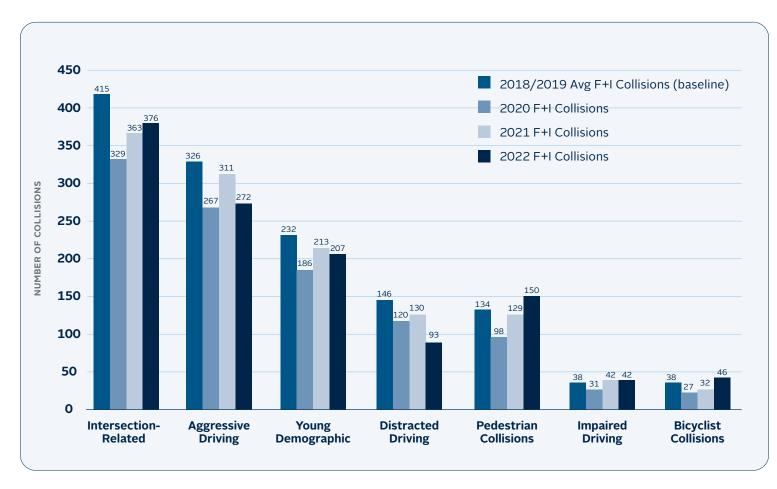


FIGURE 5: FATAL AND INJURY COLLISIONS – ALL EMPHASIS AREAS (2018-2022)

There are three emphasis areas related to enforceable driver behaviour: aggressive driving, distracted driving, and impaired driving. These emphasis areas are identified as contributing factors in 42 per cent of fatal and injury collisions in 2022. These behaviours also contribute to collisions in other emphasis areas including pedestrian and intersection related collisions. Aggressive driving, which encompasses behaviours such as exceeding the posted speed limit, excessive speed for conditions, improper passing, following too closely and failing to yield right-of-way, is implicated in 27 per cent of fatal and injury collisions in 2022. Enforcement as well as effective communication to encourage a culture of safer driving behaviours, will be critical measures to reduce this subset of fatal and injury collisions.

The number of collisions related to aggressive, distracted and impaired driving continues to make up a significant percentage of fatal and injury collisions and indicates that municipal road safety goals cannot be achieved through engineering measures alone. Education and enforcement efforts are critical elements of successful road safety programs and are necessary particularly for shifting these driver behaviours. Figure 6 breaks down 2022 fatal and injury collisions by the contributing driver behaviours and actions which were identified in the collision report.

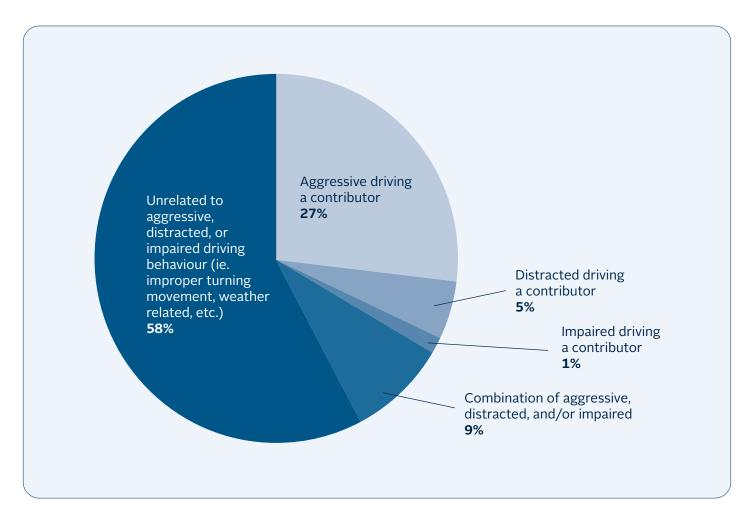


FIGURE 6: FATAL AND INJURY COLLISIONS – AGGRESSIVE, DISTRACTED AND IMPAIRED EMPHASIS AREAS (2022)

2.1 Collisions involving pedestrians

To assess risk factors and trends specific to pedestrian collisions, staff evaluated a list of 170 confirmed pedestrian collisions from 2022, all severities included. Due to the quality and limitations of data reported by police and the database analysis tools available, some small variations may occur in future reporting. The list of pedestrian collisions used for this evaluation may be found in **Appendix A – 2022 pedestrian collisions.**

In evaluating pedestrian collisions for trends, one area of focus that was applied was the vehicle manoeuvre involved or associated with the collision. **Figure 7** shows the breakdown of vehicle manoeuvres for all pedestrian collisions in 2022. This includes collisions occurring at intersections of all types, driveways and mid-block locations (not at a crosswalk). In this chart, 'other movement' includes movements such as merging in traffic, negotiating a curve, stopped in traffic, etc.

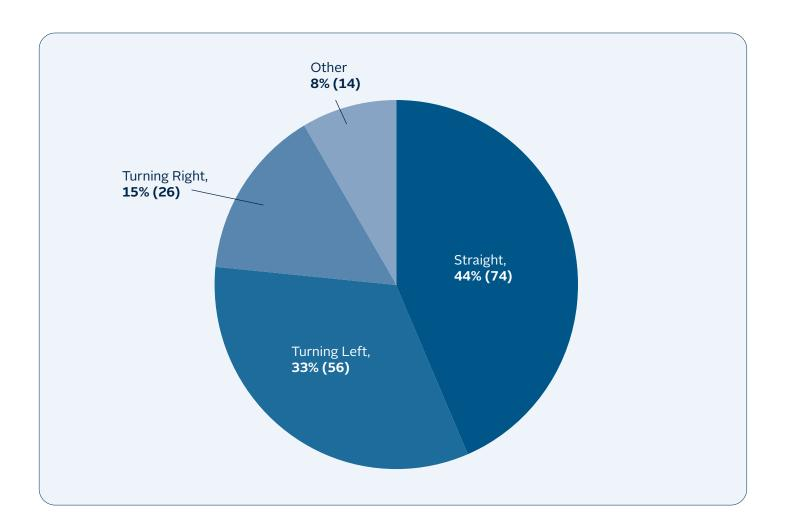


FIGURE 7: PEDESTRIAN-VEHICLE COLLISIONS BY VEHICLE MANOEUVRE, ALL LOCATIONS (2022)



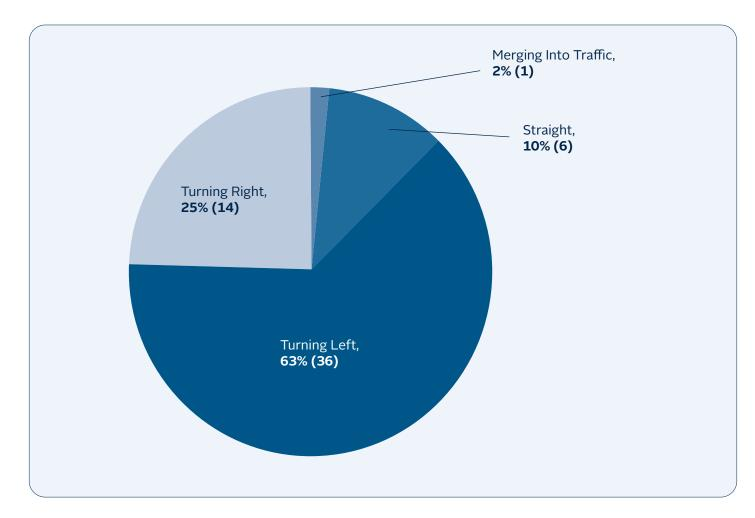


FIGURE 8: PEDESTRIAN-VEHICLE COLLISIONS BY VEHICLE MANOEUVRE, SIGNALIZED INTERSECTIONS (2022) /

Figure 8 shows the breakdown of vehicle manoeuvres associated with pedestrian collisions that occurred at signalized intersections only.

To assess the types of infrastructure where pedestrian collisions occurred in 2022, staff have evaluated and classified a traffic control type for each of the pedestrian collisions. The number of pedestrian collisions that occurred at each traffic control type in 2022 are presented in **Figure 9**. Note, that for this chart the collision is classified by the traffic control type that was present for the vehicle involved in the collision and not the overall intersection. For example, where there is a rectangular rapid flashing beacon (RRFB) on the major street with a marked crosswalk and stop control on the side street, the control type may be either RRFB or stop control depending on the collision configuration. Traffic control type may in some cases differ from the type listed in the police report, where further investigation was able to confirm a different traffic control type for the vehicle involved. Staff have made their best efforts to definitively determine the circumstances of each collision, however in some cases where it was challenging to confirm the type of traffic control from the details of the collision report, collisions were classified as an 'unconfirmed' traffic control type.

For reference, traffic control types presented in **Figure 9** include:

- Marked crosswalk (basic) includes RA-3 and RA-4 crosswalks
- Marked crosswalk (beacon) includes RRFB and RA-5 crosswalks
- Mid-block crossing (unmarked) occurs between intersections where there is no marked crosswalk and pedestrians do not have the right-of-way
- Private/parking lot includes collisions that occurred within a parking lot or private property o These are incorrectly tagged as municipal right-of-way and should be removed from the database
- Roadway/shoulder includes locations where there was no active crossing of a pedestrian o for example, a pedestrian may have been standing on the side of the road
- Sidewalk/driveway includes collisions where a pedestrian was on the sidewalk or crossing a driveway opening
- Stop control includes two-way stops and all-way stops for the vehicle where pedestrians may have a marked or unmarked crossing
- Traffic signal includes locations with traffic signals as a control device and may include collisions that occur within the right-turn channel of the signalized intersection
- **Uncontrolled** includes locations where there is no traffic control for the vehicle (free flow) but the driver must yield to pedestrians in a marked or unmarked crosswalk

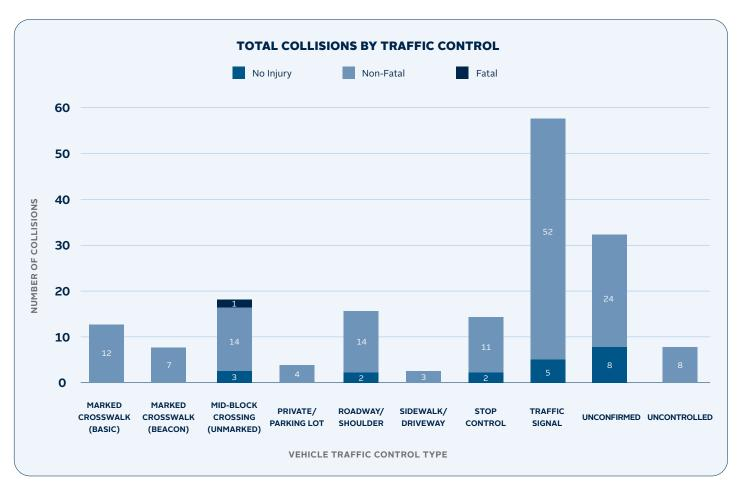


FIGURE 9: PEDESTRIAN-VEHICLE COLLISIONS BY TRAFFIC CONTROL TYPE/LOCATION (2022)

While evaluating the 2022 pedestrian collisions, a relatively high frequency of pedestrian-vehicle collisions (four) was confirmed to be at the intersection of Sackville Street at Brunswick Street. All four of these pedestrian-vehicle collisions involved a vehicle making a left turn manoeuvre at the intersection. A leading pedestrian interval (LPI) has recently been installed at this intersection to improve the visibility of pedestrians for turning vehicles at the intersection. The intersection will be monitored to determine the effectiveness of this countermeasure.

Other pedestrian-vehicle collisions that occurred in 2022 appear to be spread throughout the region, with a higher density occurring in the urban core.

2.2 Collisions involving cyclists

Similar to the evaluation of pedestrian collisions, staff evaluated a list of 73 confirmed cyclist-involved collisions from 2022, all severities included. As with the pedestrian collisions, note that some small variations may occur in future reporting. The list of cyclist collisions used for this evaluation is included in **Appendix B – 2022 Cyclist Collisions**.

Figure 10 presents a breakdown of cyclist-involved collisions by non-cyclist vehicle manoeuvres. In this chart, 'other' includes additional vehicle manoeuvres that may have occurred such as merging into traffic, negotiating a curve, etc.

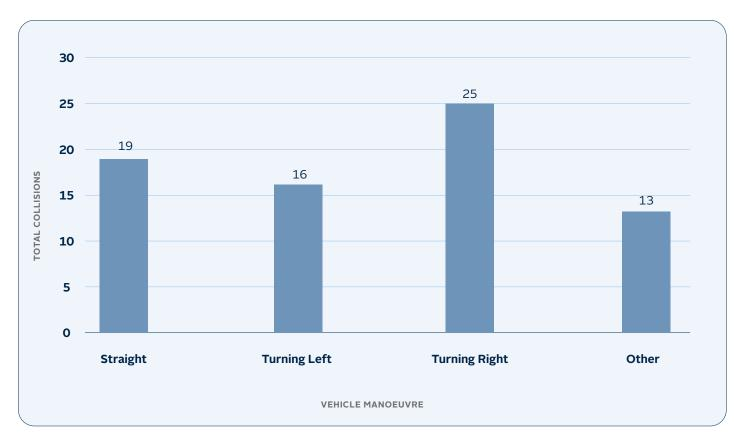


FIGURE 10: CYCLIST-VEHICLE COLLISIONS BY VEHICLE MANOEUVRE (2022)

To assess which types of infrastructure cyclist collisions occurred at in 2022, collisions were classified by traffic control type and by cycling facility type. **Figure 11** and **Figure 12** present the collisions broken down by each of these classifications, respectively. 'Roadway' refers to non-intersections, side of road, etc. 'Uncontrolled' refers to free-flow movement of vehicles such as turning onto a minor street from a major street. In Figure 11, 'Other' includes additional traffic control types such as all-way stop control, roundabouts, yield control, etc. In Figure 12, 'Other' includes unknown status of bike facility, unable to confirm or a cyclist on the sidewalk.

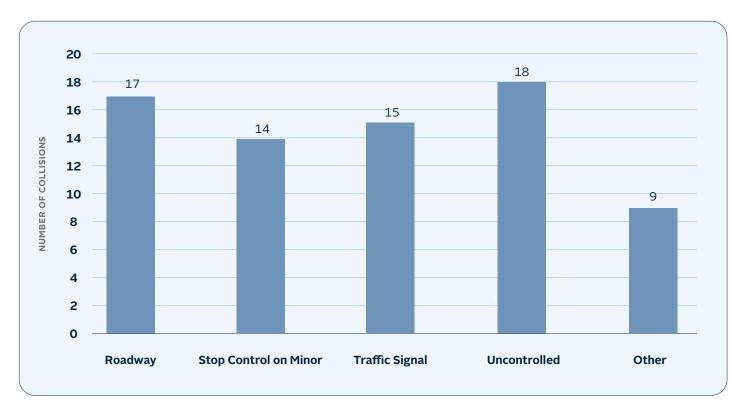


FIGURE 11: CYCLIST-VEHICLE COLLISIONS BY TRAFFIC CONTROL TYPE (2022)



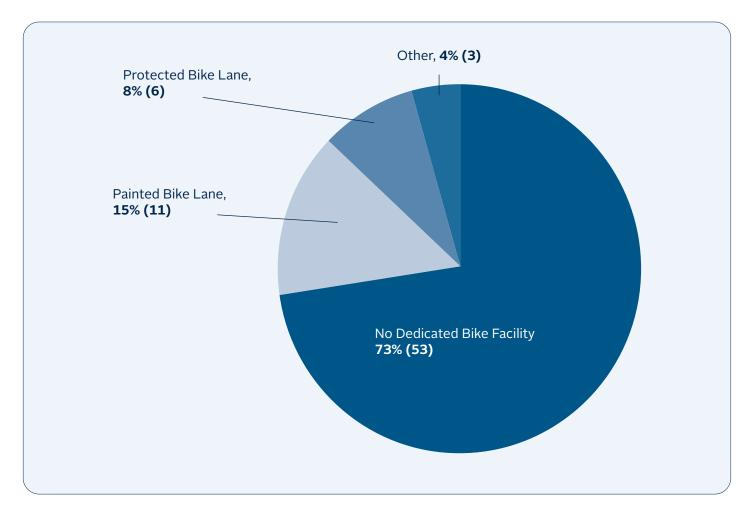



FIGURE 12: CYCLIST-VEHICLE COLLISIONS BY CYCLING FACILITY TYPE (2022)

While evaluating the cyclist collisions, there were three locations that experienced two collisions each in 2022:

- Windsor Street at Willow Street
- Alderney Drive at Kings Wharf Place
- Robie Street at Coburg Road

Collision types varied and there was no previous collision history experienced at any of these locations. Other cyclist-vehicle collisions that occurred in 2022 appear to be spread throughout the region with a higher density occurring in the urban core.



3. Strategic Road Safety Plan, 2022/23

3.1 Engineering

Engineering countermeasures in 2022/23 continued to build and expand on existing programs and practices established in previous years. **Table 2** presents the target and completion values of engineering countermeasures in 2022/23.

TABLE 2: ENGINEERING COUNTERMEASURES - TARGET AND COMPLETED (2022/23)

ACTION ITEM	2022/23 TARGET	2022/23 COMPLETED	COMMENTS
LEADING PEDESTRIAN INTERVALS (LPI)	20	23	
RECTANGULAR RAPID FLASHING BEACONS (RRFB)	20	58	
ACCESSIBLE PEDESTRIAN SIGNALS (APS)	15	13	Two outstanding locations prepared for installation, pending arrival of required parts.
TRAFFIC CALMING INSTALLATIONS	91	80	80 traffic calming projects were completed during the 2022 construction season, with another 13 projects carried forward and added to the proposed number for 2023/24.
40 KM/H NEIGHBOURHOODS	7	9	New neighbourhoods in 2022/23 included: Heritage Hills Erindale Estates Harbourview Area Dartmouth Flower Streets Central Spryfield Governors Brook Beechville Estates Eaglewood Ridgevale
ADVANCE YIELD LINES	5	5	Five new locations included: • Pleasant Street at Civic 300 • Lacewood Drive at Braeside Lane • Nantucket Avenue at Green Road • Old Sambro Road at Schnare Street • Young Street and Monaghan Drive
CONCRETE CURB EXTENSIONS	18	17	
TACTICAL TEMPORARY CURB EXTENSIONS	19	5	
PROTECTED BIKE LANES (KM)	0.66	0.66	
MULTI-USE PATHWAYS (KM)	1.39	1.35	
SIDEWALK – RENEWAL (KM)	3.9	2.9	Three locations carried over to 2024. Includes only full renewals, and not where spot repairs were completed.
SIDEWALK – NEW (KM)	3.59	1.41	New sidewalks tied to paving projects carried over to 2023/24

In addition to the ongoing engineering countermeasures presented in **Table 2**, the Road Safety team and partners worked on the engineering countermeasures detailed below.

Intersection Pilot Projects & MicroTraffic Evaluations

Two new intersection countermeasures were piloted in 2022, drawn from the recommendations of the intersection video analytics study completed by an engineering consultant, *MicroTraffic*, in 2021.

The first of the two countermeasures piloted in 2022 was high visibility 'zebra' crosswalk markings, shown in **Figure 13**. While zebra crosswalk markings are not new to the municipality, 2022 was the first year where they were used at signalized intersections. High-visibility crosswalk markings were installed at six locations in 2022:

- Lacewood Drive at Dunbrack Street
- Oxford Street at Chebucto Road
- Lacewood Drive at Parkland Drive
- Oxford Street at Quinpool Road
- Main Street at Major Street
- Portland Street at Eisener Blvd



FIGURE 13: HIGH VISIBILITY CROSSWALK MARKINGS AT MAIN STREET AND MAJOR STREET, 2022 🔨

The second new countermeasure was <u>left-turn traffic calming</u>, shown in **Figure 14**. This countermeasure added vertical deflections (speed bumps), extending the centreline of the road in a manner that encourages tighter turns and reduced turning speeds for left-turning traffic. Left-turn traffic calming design plans were created, with installation of measures in October and seasonal removal in December prior to the first snowfall. The locations of left-turn traffic calming included:

- South Park Street at Spring Garden Road
- Joseph Howe Drive at Dutch Village Road
- Lacewood Drive at Dunbrack Street
- Main Street at Major Street
- Lacewood Drive at Parkland Drive



FIGURE 14:

LEFT TURN CALMING AND HIGH VISIBILITY CROSSWALK MARKINGS AT

LACEWOOD DRIVE AND PARKLAND DRIVE, REGENCY PARK DRIVE, 2022

Following the installation of both pilot projects, video was collected to assess the effectiveness of these new countermeasures compared to the results of the original video analytics conducted at these locations prior to countermeasure installation. Results from this follow up analysis will be used to inform future use of these countermeasures.

Speed Display Signs (SDS)

In 2022, the SDS program was expanded to support a new model of installing two signs per district for a total of 32 signs. Note, that this inventory does not include signs installed under the separate traffic calming program. Signs will continue to be relocated twice per year as resources permit. This approach will also seek feedback from Councillors when selecting new locations for speed display signs. Installation locations must still meet municipal guidelines for the use of speed display signs and staff will make a recommendation for the highest priority locations for Councillor input.

School Zone Traffic Calming

Traffic calming in school zones continued to be a priority for the traffic calming program in 2022, in accordance with the goal to implement traffic calming in all school zones. In the 2022 construction season, vertical deflections were installed in 18 school zones.

School zone traffic calming pilots were also initiated within two school zones where typical vertical deflections could not be installed due to road grade and/or street classification. These school zone pilot projects included painted 'SCHOOL' markings on the pavement near the regulatory school zone signage at the entrance to the school zone (**Figure 15**). Additional pilots are planned for 2023 that will include the use of Speed Display Signs and flashing beacon enhanced school zone signage.




FIGURE 15: PAINTED 'SCHOOL' MARKINGS, PILOT ON PENHORN DRIVE, 2022

The status of traffic calming at all schools in the municipality are presented in Figure 16.

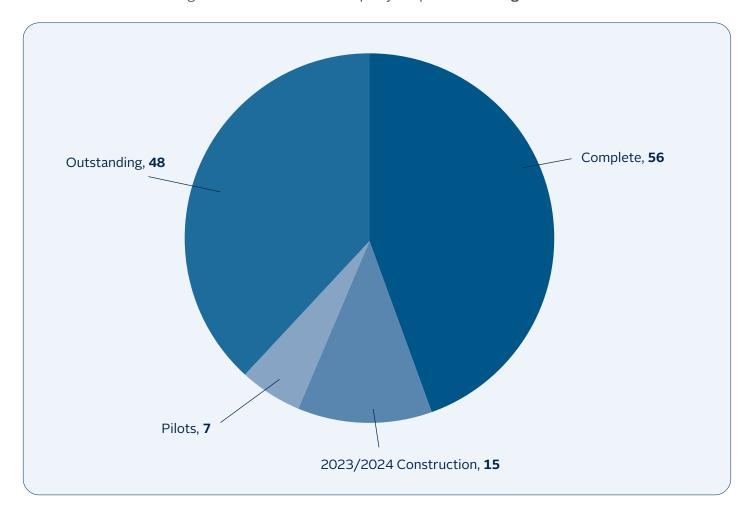


FIGURE 16: SCHOOL ZONE TRAFFIC CALMING

Speed Cushions

The first on-street installation of speed-cushions was implemented as a pilot project in 2022. Speed cushions were installed at six locations on Robie Street between Stairs Street and Wells Street, as shown in **Figure 17**. Data collected after installation showed speed reductions ranging from 4km/h - 8km/h along the corridor, with no significant change in overall vehicle volumes.

Winter operations staff were asked to provide feedback on the impact of the speed cushions over the 2022/23 winter season. Concerns were noted with snow clearing equipment unable to remove snow between the humps, leaving an eventual trail of snow from other vehicles driving through. This results in crews having to revisit the site to clear again.

Constructability of these measures also presented a challenge, with a relatively intensive construction method compared to speed humps/tables. Staff are continuing to work on refining a standard detail to improve overall constructability for future projects.



FIGURE 17: SET OF SPEED CUSHIONS ON ROBIE STREET, 2022

Raised Crosswalks

Raised Crosswalks (Figure 18) were installed at four locations in 2022:

- Colby Drive at Delta Drive
- Auburn Drive at Bradorian Drive
- Arklow Drive at George Bissett Elementary School
- Southgate Drive at Ravines Drive

After construction was complete, staff met with stakeholders from the visually impaired community at two of the raised crosswalk locations to solicit feedback on the new infrastructure to help refine and improve the design for future installations. Data is also being collected to assess the effectiveness of the raised crosswalks in reducing vehicle speed at each of the locations.



FIGURE 18: RAISED CROSSWALK INSTALLED ON AUBURN DRIVE, 2022 /

RA-5 Crosswalks

New RA-5 crosswalks with pedestrian activated beacons were installed in three locations in 2022:

- Dentith Road at the shopping plaza
- Washmill Lake Drive at Grandhaven Boulevard
- Larry Uteck Boulevard at Amesbury Gate (north)

Corridor Speed Management

Speed limit reductions were undertaken on nine roads, based on corridor speed limit reviews.

Reduced from 80km/h to 70km/h:

Hammonds Plains Road, between Pockwock Road and Northwood Road

Reduced from 70km/h to 60 km/h:

- Cole Harbour Road, between Ritcey Crescent and Ross Road
- Hammonds Plains Road, between Farmers Dairy Lane and Pockwock Road
- Beaver Bank Road, between Windgate Drive and Kinsac Road
- Windgate Drive, between Beaver Bank Road and Windsor Junction Road
- St. Margarets Bay Road, between Civic 5507 and Mason Point Road

Reduced from 60km/h to 50km/h:

- Portland Street, between Spring Avenue and Portland Hills Drive
- Lacewood Drive, between Radcliffe Drive and Hwy 102
- Hammonds Plains Road, between Symonds Road and Farmers Dairy Lane
- Hammonds Plains Road, between Scholars Road and St Margarets Bay Road
- Fall River Road, between Highway 2 and Garden View Drive
- Kinsac Road, between Beaver Bank Road and Silver Leaf Drive

3.2 Education

The road safety education campaign for 2022/23 used organic social media posts that focused primarily on showcasing specific road safety infrastructure changes the municipality is making. **Figure 19** shows the web traffic to municipal road safety webpage, indicating significant spikes in traffic in August and September of 2022.

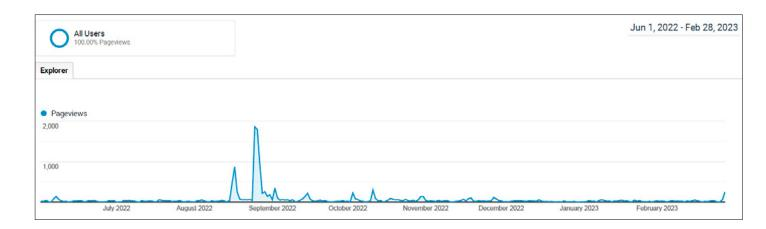


FIGURE 19: WEBSITE TRAFFIC TO HALIFAX.CA/ROADSAFETY IN 2022

This spike in online traffic during late August and September is a result of the following social media posts, including:

- A new Traffic Calming Administrative Order (AO) to better balance emphasis on all road users when considering which streets should receive traffic calming features
- Left-turn traffic calming which is intended to slow vehicle speeds and tighten the turn radius of vehicles when turning left
- Zebra crosswalks at six locations as part of a pilot project
- Speed limit changes in neighbourhoods
- Speed cushions as a pilot project

When compared to 2021, halifax.ca/roadsafety saw an 18.96 per cent increase in website traffic overall and a 25.94 per cent increase in time on page, meaning users are staying longer to read and potentially learning more. These metrics demonstrate that sharing posts about what we are doing to improve road safety perform better in every regard versus awareness messaging.

3.4 Enforcement

As demonstrated in **Figure 6**, enforcement plays a critical role in achieving road safety goals in the municipality. Halifax Regional Police and Halifax District RCMP both have active members on the Road Safety Steering Committee and have committed to moving the priority of road safety forward. Enforcement is a pillar of the framework, addressing the behavioural emphasis areas such as aggressive driving, impaired driving, and distracted driving, which make up 42 per cent of fatal and injury collisions in 2022.

In 2022, Halifax Regional Police and Halifax District RCMP worked together to create a reporting structure for enforcement statistics, which is consistent between the two organizations. Traffic enforcement reports for both organizations are found in **Appendix C - 2022 Traffic Enforcement Statistics**.

4. Strategic Road Safety Plan 2023/24

4.1 Engineering

The new capital budget approved by Regional Council for road safety improvements in 2023/24 is \$5,500,000 - representing the largest investment in the road safety improvements budget to date. **Figure 20** presents the Road Safety Improvements budget allocations over the last several years of the Framework. Details on the 2023/24 Road Safety Improvements capital budget can be found in the <u>2023/24 Capital Plan</u>.



FIGURE 20: ROAD SAFETY IMPROVEMENTS APPROVED BUDGETS, 2019/20 – 2023/24 /

Traffic Management will continue to expand the installation of traffic safety countermeasures such as leading pedestrian intervals (LPI), rectangular rapid flashing beacons (RRFB), accessible pedestrian signals (APS), advanced yield lines at multi-lane marked crosswalks, neighbourhood speed limit reductions and traffic calmed streets. The municipality will also continue to make improvements to pedestrian and bicycle facilities through the implementation of the Integrated Mobility Plan (IMP), the Active Transportation Priorities Plan and the adoption of a complete streets design philosophy. The Tactical Urbanism program will test pilot projects to enhance the pedestrian and bicycle realms in advance of street recapitalization projects. Specific installation targets for 2023/24 are identified in **Table 5**.

TABLE 5: PLANNED ENGINEERING COUNTERMEASURES 2023/24

ACTION ITEM	2023/24 TARGET
LEADING PEDESTRIAN INTERVALS (LPI)	20
RECTANGULAR RAPID FLASHING BEACONS (RRFB)	49
ACCESSIBLE PEDESTRIAN SIGNALS (APS)	15
TRAFFIC CALMING INSTALLATIONS	81
40 KM/H NEIGHBOURHOODS	10
ADVANCE YIELD LINES	5
CONCRETE CURB EXTENSIONS	28
TACTICAL TEMPORARY CURB EXTENSIONS	14
PROTECTED BIKE LANES (KM)	2.5
LOCAL STREET BIKEWAY (KM)	5.9
MULTI-USE PATHWAYS (KM)	1.8
SIDEWALK - RENEWAL (KM)	2.5
SIDEWALK - NEW (KM)	1.5



Further to the countermeasures and improvements presented in **Table 5**, work will be undertaken on the following road safety projects:

Intersection Improvements

The work plan for road safety Improvements in 2023/24 identifies upgrades to several intersections. Included in the work plan are the following projects:

- Oxford Street at Jubilee Road; Traffic Signal Design
- St Margaret's Bay Road at Timberlea Village Parkway; Traffic Signal Design
- Herring Cove Road at Drysdale Road; New Traffic Signal Installation
- Spring Avenue at Portland Street; Traffic Signal Modification
- Lacewood Drive at Dunbrack Street; Traffic Signal Modification
- Connaught Avenue at Almon Street; Traffic Signal Replacement / Upgrade
- Larry Uteck Boulevard at Amesbury Gate (south); New RA-5 Crosswalk

Key Actions:

• Road safety will support the design and installation of upgrades and new infrastructure, as outlined in the 2023/24 Road Safety Improvements detailed work plan

Top Ten Priority Intersections

Traffic Management will develop road safety action plans for the ten highest priority intersections in the municipality. Prioritization of intersections is based primarily on the number of fatal and injury collisions over the last five years, with other factors including number of pedestrian fatal & injury collisions, previous road safety studies and improvements, and integration with other Municipal projects considered. The top ten priority intersections identified by Traffic Management are presented in **Table 6**. Due to the quality and limitations of data reported by police and the database analysis tools available, note that some small variations may occur in future reporting. Additional notes and annual collision numbers are included in **Appendix D – Top Ten Priority Intersections**.

TABLE 6: TOP TEN PRIORITY INTERSECTIONS FOR ROAD SAFETY IMPROVEMENTS, 2023-2027

INTERSECTION	VEH F+I¹	PED F+I	BIKE F+I	TOTAL F+I
Burnside Dr at Wright Ave	13	0	0	13
Bayers Rd at Connaught Ave	13	0	0	13
Albro Lake Rd at Victoria Rd	7	5	0	12
Bayers Rd at Joseph Howe Dr and Dutch Village Rd	8	4	0	12
Mumford Rd at Halifax Shopping Centre	2	8	1	11
Burnside Dr at Commodore Dr and Ronald Smith Ave	10	0	1	11
Bedford Highway at Hammonds Plains Rd	8	0	1	9
Portland St at Spring Ave and Portland Estates Blvd	9	0	0	9
Dutch Village Rd (N) at Joseph Howe Dr	9	0	0	9
Chebucto Rd at Connaught Ave	4	3	1	8

¹F+I refers to fatal and injury collisions.

Collision data which was categorized as an intersection collision was used to determine the frequency of fatal + injury collisions over the period from 2018-2022. Collisions that were categorized as non-intersection collisions were not included in this review. The intersection vs non-intersection collision category is included in the collision report prepared by police.

The top ten fatal and injury collision intersections for vulnerable road users only (pedestrians and cyclists) over the period from 2018-2022 are included in **Table 7** for reference only.

TABLE 7: TOP TEN FATAL & INJURY COLLISION LOCATIONS FOR VULNERABLE ROAD USERS, 2018-2022

INTERSECTION	PED F+I ¹	BIKE F+I	TOTAL F+I
Mumford Rd at Halifax Shopping Centre	8	1	9
Oxford St at Quinpool Rd	6	0	6
Albro Lake at Victoria Rd	5	0	5
Albro Lake at Wyse Rd	5	0	5
Brunswick St at Sackville St	5	0	5
Baker Dr at Norm Newman Dr	4	0	4
Bayers Rd at Joseph Howe Dr and Dutch Village Rd	4	0	4
Brunswick St at Cogswell St	4	0	4
Dentith Rd at Herring Cove Rd	4	0	4
Jubilee Rd at Oxford St	4	0	4

¹F+I refers to fatal and injury collisions.

Collision data which was categorized as an intersection collision was used to determine the frequency of fatal + injury collisions over the period from 2018-2022. Collisions that were categorized as non-intersection collisions were not included in this review. The intersection vs non-intersection collision category is included in the collision report prepared by police

Key Actions:

- Perform Road Safety reviews at each of the ten priority intersections.
 - Reviews will include conflict analysis through video analytics
- Develop an implementation plan and timeline for the ten priority intersections over the next five years, with consideration given to integration with other municipal projects

Protected turning movements

Protected turning movements will be integrated into the road safety program as a potential safety-enhancing countermeasure, to be considered when performing road safety reviews at signalized intersections.

Key Actions:

- Staff will prepare a plan for implementing protected turning movements at intersections identified in the June 2022 report *Protected Turn Movements for Pedestrian Safety*
- Consider the use of protected turning movements in the development of the road safety action plans for each of the top ten intersections presented in Table 6

High Visibility Crosswalks at Signalized Intersections

Through a grant received from the *Federal Active Transportation Fund*, Traffic Management will undertake a research project to evaluate the safety impacts of installing high visibility (zebra) crosswalk markings at signalized intersections.

Key Actions:

- Paint high visibility crosswalk markings at a select group of study intersections, with before and after video data collected
- Analyze video to obtain data regarding pedestrian-vehicle conflicts at study intersections
- Develop evidence-based guidelines for future use of high-visibility crosswalks, based upon the findings of this research project

School Zone Traffic Calming

Traffic Management will continue to prioritize traffic calming in school zones.

Key Actions:

- Install vertical deflections in 15 school zones in the 2023/24 construction season
- Pilot speed display signs and flashing beacons at 5 school zones in the 2023/24 year
 one additional pilot to be conducted within a school zone on a provincial road within the municipality
- Review the results of the 2022 school zone pilot projects (on-road pavement markings)
- Determine how to proceed with outstanding school zones on streets that are ineligible for vertical deflections

Road Safety Open Data

Staff has been working to develop a new public traffic calming app, which will put more information regarding traffic calming requests in resident's hands.

Key Actions:

• Publish the traffic calming application, which will allow residents to easily look up a street's request status for traffic calming

4.2 Review of 2018-2023 Strategic Road Safety Framework

With the end of the 2018-2023 *Strategic Road Safety Framework* (SRSF) nearing, staff will perform a high-level review of the original SRSF, evaluating its strengths and areas for improvement. The results of this will inform the development of the next guiding document for the road safety program. A report will be presented to Council in the fall of 2023.

Key Actions:

- Conduct a review of original SRSF, assessing the overall successes and shortcomings
- Staff will prepare a report to present to Council in the fall of 2023

4.3 Development of Road Safety Strategy 2024

Staff is beginning to undertake the development of the successor to the 2018 Strategic Road Safety Framework. A scope has been drafted for a proposed Road Safety Strategy (RSS), which will continue the municipality's commitment to the towards zero approach and set out guiding principles and performance indicators to inform and measure the work of the Road Safety Program.


The proposed Road Safety Strategy will not have a pre-determined end date, unlike the previous SRSF, and will make use of the annual reports already being produced by the Road Safety group to identify specific annual plans and projects and to report on progress and performance indicators for accountability. It is proposed that this guiding strategic document include the following components:

- a vision statement for the Road Safety Program, incorporating a towards zero approach
- guiding principles for decision making, including which factors will be evaluated or prioritized when planning road safety projects
- identifications of focus areas for road safety efforts and investments, based on a review of five years of collision data, 2018-2023 (Intersections, Speed Management, Pedestrians, Schools, etc.)
- a commitment to incorporating advancements in emerging technologies
- a set of meaningful, measurable performance indicators; for which goals and outcomes will be reported on in Road Safety Annual Reports to measure progress and to continue to have desirable outcomes

Staff expect that the Road Safety Strategy will be prepared to be presented to the HRM Transportation Standing Committee in April of 2024, with succession to Regional Council for approval.

4.4 Education

The 2023/24 communications strategy will continue with the approach of the 2022/23 strategy, leveraging internal resources such as municipally owned communications channels. The strategy will focus on generating awareness of new infrastructure that contributes to road safety and highlighting specific road safety behaviours. Road Safety staff rely heavily on assistance from the Corporate Communications team to facilitate educational components as we do not have the expertise or staffing capacity to manage campaigns.





4.5 Engagement

To enhance engagement activity, staff are creating a new Road Safety External Stakeholder Committee. The intent of the new committee is to gain direct feedback from external stakeholders on road safety priorities to be considered within future road safety plans.

The list of proposed stakeholders includes those who were previously engaged in the initial development of the Strategic Road Safety Framework as well as a few additional organizations:

- CNIB
- Walk n' Roll Halifax
- Crosswalk Safety Society of Nova Scotia
- Halifax Cycling Coalition
- Ecology Action Centre
- CAA (Canadian Automobile Association)
- Young Drivers of Canada

- Safety Services NS
- Canadian Paraplegic Association (Nova Scotia)
- Nova Scotia Association of Black Social Workers
- It's More Then Buses
- Bicycle Nova Scotia
- Halifax Regional Trails Association

Meetings will be scheduled twice per year to align with an opportunity for input on annual plans, as well as a mid-year check-in. The first meeting of this committee is anticipated to be held in the spring of 2023.

4.6 Equity

Through the development of the next Road Safety Strategy for 2024, staff will explore equity lenses which may be applied to collision data and road safety improvement programs. Current best practice in road safety recognizes that there is often an inequity of harm, for groups which include, among others, age, income level, cultural background and gender. A preliminary review of other Canadian jurisdictions with Road Safety Strategies will serve as a starting point for municipal staff to identify practical applications of equity lenses in the Road Safety Strategy. This work will require coordination with other Road Safety Stakeholders, both inside and outside of the municipality, to identify available data and community knowledge which can help to target road safety programs in a more equitable manner. Particularly, staff will be seeking more details from police collision reports to better understand the demographic trends in collision history.

4.7 Enforcement

Enforcement efforts will continue to target high-risk behaviours determined to be contributing to fatal and injury collisions. Together, the Halifax Regional Police (HRP), the RCMP and the rest of the Road Safety Steering Committee will work towards identifying data-driven enforcement efforts to target higher risk behaviours and locations.

Aggressive driving actions continue to be a priority for enforcement efforts for both HRP and RCMP. Data from Traffic Management will be shared to help focus speed enforcement in areas that contribute to fatal and injury collisions, taking into consideration neighbourhood and Councillor concerns.

Impaired and distracted driving will continue to be priorities for enforcement for both Halifax Regional Police and Halifax District RCMP. The proactive approach to identifying and intercepting for enforcement of impaired driving will continue.



HALIFAX

COLLISION					DIRECTION		VEHICLE		
REPORT #	DATE_TIME	COLLISION REPORT COMMENTS	INJURY	LOCATION	OF TRAVEL	CONTRIBUTING FACTOR	MANOEUVRE	VEHICLE TRAFFIC CONTROL2	NOTES
		V1 Southwest on Ochterloney St turned right into a							
		parking lot. Pedestrian attempting to move a cone							
		from the roadway near same parking lot was	Non-Fatal						
22-89794	7/23/2022 21:16	contacted by V1.	Injury	ALDERNEY DR - 2 OCHTERLONEY ST	SOUTHWEST	FOLLOWING TOO CLOSE	TURNING RIGHT	PARKING LOT	Non-ROW, to be removed from dataset
		V1 Eastbound on Herring Cove Rd pulling V2. V2							
		lost its tire which continued down the RD and	Non-Fatal						
22-135930	11/4/2022 16:56	struck a pedestrian.	Injury	HERRING COVE RD - ALDERGROVE DR	EAST	NONE	STRAIGHT	ROADWAY	Potential to be removed from dataset
		V1 executed a left turn as pedestrian was							
		proceeding in a marked crosswalk. V1 didnt observe	Non-Fatal						
22-144603	11/25/2022 20:49	pedestrian and struck them.	Injury	Portland St - ALDERNEY DR	SOUTHWEST	NONE	TURNING LEFT	TRAFFIC SIGNAL	Limited visibility, glare or reflection
		Unknown V1 executed a left turn from Barrington							
		St onto South St and struck a pedestrian in a							
22-132166	10/27/2022 10:13	marked crosswalk.	No Injury	SOUTH ST - BARRINGTON ST	WEST	UNKNOWN	TURNING LEFT	AWS	
		V1 executed a left turn onto Hammonds Plains Rd							
		and struck child on a bicycle being pushed by its	Non-Fatal			FAILING TO YIELD TO RIGHT OF WAY,			
22-82570	7/8/2022 12:19	parents.	Injury	HAMMONDS PLAINS RD - BASINVIEW DR	SOUTH	INATTENTIVE	TURNING LEFT	TRAFFIC SIGNAL	
		V1 turning left onto Bayers Rd from Oxford St	Non-Fatal						
22-105224	8/26/2022 17:11	struck a pedestrian crossing the RD	Injury	OXFORD ST - BAYERS RD	WEST	FAILING TO YIELD TO RIGHT OF WAY	TURNING LEFT	TRAFFIC SIGNAL	Glare or reflection
		V1 struck pedestrian in marked crosswalk then fled							
22-154090	12/18/2022 17:57	scene.	No Injury	ROMANS AVE - BAYERS RD	NORTH	UNKNOWN	STRAIGHT	TRAFFIC SIGNAL	
		V1 outbound on Bedford Hwy when it struck a	Non-Fatal						
22-150355	12/9/2022 21:47	pedestrian on Flamingo Dr.	Injury	BEDFORD HWY - FLAMINGO DR	NORTH	NONE	TURNING LEFT	TRAFFIC SIGNAL	
		V1 Northbound on Barrington St struck pedestrian							
		in a marked crosswalk at the intersection with	Non-Fatal						
22-145677	11/28/2022 20:42	Bishop St.	Injury	BARRINGTON ST - BISHOP ST	NORTH	NONE	STRAIGHT	RA-4	
			Non-Fatal						
22-120806	9/30/2022 6:28	V1 inbound on Herring Cove Rd struck a pedestrian.	Injury	HERRING COVE RD - BRIGHTON AVE	EAST	NONE	STRAIGHT	UNCONFIRMED	
			Non-Fatal						
22-119470	9/27/2022 10:38	V1 contacted pedestrian in intersection.	Injury	SACKVILLE ST - BRUNSWICK ST	NORTH	NONE	TURNING LEFT	TRAFFIC SIGNAL	
		V1 struck pedestrian in the intersection of Sackville	Non-Fatal			IMPROPER TURNING, SUSPECTED USE			
22-153833	12/17/2022 23:19	St and Brunswick St	Injury	SACKVILLE ST - BRUNSWICK ST	WEST	OF ALCOHOL, INATTENTIVE	TURNING LEFT	TRAFFIC SIGNAL	
		V1 Eastbound turned left into intersection and	Non-Fatal						
22-52813	5/5/2022 10:16	struck pedestrian in a crosswalk.	Injury	SACKVILLE ST - BRUNSWICK ST	EAST	FAILING TO YIELD TO RIGHT OF WAY	TURNING LEFT	TRAFFIC SIGNAL	
		Pedestrian was progressing through the crosswalk							
		at Spring Garden Rd and Brunswick St when they							
		were struck by V1. V1 was attempting to make a							
			Non-Fatal						
22-12716	1/31/2022 12:15	when accident occurred.	Injury	SPRING GARDEN RD - BRUNSWICK ST	EAST	NONE	TURNING LEFT	RA-4	
		,	Non-Fatal						
22-117862	9/23/2022 22:40	off Calidonai Rd at Rolika Dr.	Injury	ROLEIKA DR - CALEDONIA RD	UNKNOWN	UNKNOWN	TURNING LEFT	UNCONTROLLED - MARKED	Limited visibility
		Pedestrian was crossing RD at the corner of							
		Cathedral LN and University Ave and was bumped	Non-Fatal	l					
22-8137	1/20/2022 17:37	in crosswalk by V1 which then left scene	Injury	UNIVERSITY AVE - Cathedral LN	EAST	UNKNOWN	STRAIGHT	RA-4	
		V1 struck a pedestrian crossing the street in marked							
22-150252	12/9/2022 17:18		Injury	DUTCH VILLAGE RD - CENTRAL AVE	SOUTH	NONE	STRAIGHT	UNCONFIRMED	Limited visibility, view obstructed
		V1 making a left turn and struck pedestrian crossing							
22-103922	8/24/2022 9:23	Charles St.	Injury	AGRICOLA ST - CHARLES ST	NORTHEAST	NONE	TURNING LEFT	UNCONTROLLED - UNMARKED	

			Non-Fatal						
22-27665	3/9/2022 8:16	V1 hit pedestrian in marked crosswalk.	Injury	CONNAUGHT AVE - CHEBUCTO RD	EAST	FAILING TO YIELD TO RIGHT OF WAY	TURNING RIGHT	TRAFFIC SIGNAL	
22 27003	3/3/2022 0:10	12 me pedestrian in marked drosswami	,,					THURT THE STOTE ALL	
		V1 was traveling on Alderley from Windmill.	Non-Fatal						
22-150498			Injury	ALDERNEY DR - CHURCH ST	SOUTH	NONE	STRAIGHT	UNCONFIRMED	
		,	J. 7			-			
		V1 executing a right turn from Clovis to Herring	Non-Fatal						
22-133131	10/29/2022 10:21	Cove Rd struck pedestrian in a marked crosswalk.	Injury	CLOVIS AVE - CIRCLE DR	EAST	NONE	TURNING RIGHT	UNCONFIRMED	
		Pedestrian crossed the ST on the crosswalk when	Non-Fatal						
22-149495	12/7/2022 20:14	was hit by V1.	Injury	BRUNSWICK ST - COGSWELL ST	NORTH	NONE	TURNING LEFT	TRAFFIC SIGNAL	
		Pedestrian Northbound Connolly St toward Bayers							
		Rd When pedestrian reached intersection they							
		crossed toward the Northwest corner. As the							
		pedestrian entered the Westbound lane they were	Non-Fatal						
22-141163	11/17/2022 17:57	struck by V1	Injury	BAYERS RD - Connolly Street	WEST	NONE	STRAIGHT	UNCONFIRMED	
		V1 was proceeding with a Green Light when							
		,	Non-Fatal						
22-104703	8/25/2022 17:32		Injury	SPRING GARDEN RD - DRESDEN ROW	WEST	NONE	STRAIGHT	TRAFFIC SIGNAL	
		Complainant was struck by a vehicle while crossing							
		over Isleville St. at Duffus St. No injuries at that							
		time and complainant did not obtain any							
		information from the DRr who stopped to assist	Non-Fatal	101514115 07 01155110 07					
22-6268	1/16/2022 15:32		Injury	ISLEVILLE ST - DUFFUS ST	UNKNOWN	UNKNOWN	UNKNOWN	UNCONFIRMED	
		Pedestrian working as traffic control person							
		observed V1 proceeding in wrong Northbound LN							
		on Windsor St and motioned V1 to proper LN which V1 ignored. V1 struck pedestrians foot then				DISOBEYING TRAFFIC CONTROL			
22-48877		proceeded West onto Chebucto Rd.	No Injury	WINDSOR ST - DUNCAN ST	NORTH	DEVICE OR OFFICER	STRAIGHT	ROADWAY	
22-400//	4/20/2022 14.46	proceeded west onto chebacto Na.	ivo irijury	WINDSON ST - DONCAN ST	NORTH	DEVICE ON OTTICEN	STIVAIGITI	ROADWAT	
		V1 was traveling west on Dutch Village Rd, V1 made							
			Non-Fatal						
22-11690		struck a pedestrian that was in the crosswalk area		SUPREME CRT - DUTCH VILLAGE RD	WEST	NONE	TURNING LEFT	TRAFFIC SIGNAL	
22 22000		Pedestrian proceeding in marked crosswalk at	,,					I I I I I I I I I I I I I I I I I I I	
		intersection of Dutch Village Rd and Supreme Crt.							
		V1 Westbound from Dutch Village Rd towards							
		Supreme Crt executed left turn with Green Light	Non-Fatal						
22-138301	11/10/2022 13:43	and struck pedestrian.	Injury	SUPREME CRT - DUTCH VILLAGE RD	SOUTH	FAILING TO YIELD TO RIGHT OF WAY	TURNING LEFT	TRAFFIC SIGNAL	
		V1 WESTBOUND ON LACEWOOD DR IN RIGHT LANE							
		V1 CROSSING INTERSECTION WITH FAIRFAX DR ON							
			Non-Fatal						
22-148221		INTO PATH OF V1 AND WAS STRUCK.	Injury	LACEWOOD DR - FAIRFAX DR	WEST	NONE	STRAIGHT	TRAFFIC SIGNAL	
		V1 proceeding along Falkland St. Pedestrian began							
		crossing Falkland St from Maynard St. V1 drove							
		through intersection brushing the pedestrian and	Non-Fatal						
22-59230		falling to stop or yield.	Injury	MAYNARD ST - FALKLAND ST	WEST	UNKNOWN	STRAIGHT	UNCONTROLLED - UNMARKED	
		V1 SOUTHBOUND ON WYSE RD STRUCK	Non-Fatal						
22-116994		PEDESTRIAN IN A CROSSWALK.	Injury	WYSE RD - FAULKNER ST/ Driveway?	SOUTH	NONE	CHANGING LNS	RA-5	
22 440222		V1 struck pedestrian in crosswalk while executing a		DEDECORD HIMAN ELANAPAGO DE	COLITY	NONE	TUDNING	TRAFFIC CICNIAL	a street
22-110288	9/4/2022 21:15	iert turn.	Injury	BEDFORD HWY - FLAMINGO DR	SOUTH	NONE	TURNING LEFT	TRAFFIC SIGNAL	Animal

		V1 Northbound on Alderney Dr when a Pedestrian							
		not in a crosswalk ran out in front of V1. Pedestrian							
		struck the drivers side mirror and windshield then							
22-137363	11/8/2022 7:43	3 continued without stopping.	No Injury	ALDERNEY DR - FLOTILLA LANE	NORTH	NONE	STRAIGHT	MID-BLOCK	
22 13/303	11/0/2022 7.43	Pedestrian Westbound on Clayton Park Dr entered	i vo mjary	/ TEOTILE VENTE	I I I I I I I I I I I I I I I I I I I	NONE	3110110111	WIID BEOCK	
		the roadway and was struck by undetermined V1	Non-Fatal						
22-126488	10/12/2022 16:30) which then fled scene.	Injury	CLAYTON PARK DR - FORESTSIDE CRES	NORTHEAST	NONE	STRAIGHT	MID-BLOCK	
22-120488	10/13/2022 10.30	which then hed seene.	Non-Fatal	CLATTON FARR DR. TORESTSIDE CRES	INORTHEAST	NONE	JIIAIGIII	WIID-BLOCK	
22-120167	0/28/2022 20:13	Pedestrian was struck by V1 in a marked crosswalk.		VICTORIA RD - FRANCES ST	SOUTH	NONE	STRAIGHT	RA-4	Limited visibility
22-120107	3/28/2022 20.13	V1 struck V2 which was stopped with Emergency	Non-Fatal	VICTORIA RD TRANCES ST	300111	IMPROPER PASSING OR LANE	JIIAIGIII	IVA-4	Limited visibility
22-104813	8/25/2022 21:01	Lights activated and V2s DRr out of the vehicle.	Injury	MAIN ST - GORDON AVE	EAST	CHANGES	STRAIGHT	ROADWAY	
22-104813	6/23/2022 21.01	V1 Northbound stopped at crosswalk on Gottingen	ilijuiy	WAIN 31 - GORDON AVE	LASI	CHANGES	STICALOTTI	NOADWAT	
		St. Pedestrian entered into ROADWAY to cross							
		Gottingen St onto Cunard St when V1 moved	Non-Fatal						
22-107565	0/21/2022 16:00	5 forward and contacted pedestrians leg.		CUNARD ST - GOTTINGEN ST	SOUTH	NONE	STRAIGHT	RA-5	Animal
22-10/303	6/31/2022 10.00	Pedestrian crossed the street as V1 was turning	Injury	CONARD 31 - GOTTINGEN 31	300111	NONE	JINAIGHI	RA-3	Allillai
22-95017	7/21/2022 1:22		No Injury	PRINCE ST - GRAFTON ST	UNKNOWN	UNKNOWN	TURNING RIGHT	UNCONFIRMED	
22-33017	//31/2022 1.32	2 and was struck by V1 which then fled scene V1 struck pedestrian then proceeded without	No Injury Non-Fatal	FININCE 31 - GRAFION 31	CINKINOVIN	OIVINIVOVVIV	I ONIMINO NIONI	UNCONFINIVIED	
22-150416	12/10/2022 0.25	providing information.		DUKE ST - GRANVILLE ST	SOUTH	NONE	STRAIGHT	UNCONFIRMED	
22-150416	12/10/2022 0.27	providing information.	Injury	DOKE 31 - GRAINVILLE 31	300111	NONE	STRAIGHT	UNCONFIRMED	
		V1 WAS MAKING A LEFT TURN AT INTERSECTION.							
		PEDESTRIAN WAS HALFWAY THROUGH CROSSWALK	,						
		AND WAS STRUCK BY V1. SLIPERY ROADWAY AND	Non-Fatal						
22-23030	2/25/2022 11:46	SNOWING HEAVILY AT THE TIME.		TACOMA DR - HARTLEN ST	NORTH	IMPROPER TURNING	TURNING LEFT	AWS	
22-23030	2/23/2022 11.40	V1 Eastbound on Crichton Ave struck pedestrian	Injury Non-Fatal	TACOMA DR - HARTLEN 31	NONTH	IMPROPER TORNING	TORNING LEFT	AWS	
22-86864	7/17/2022 16:00) proceeding in a marked crosswalk	Injury	CRICHTON AVE - HAWTHORNE ST	EAST	NONE	TURNING LEFT	UNCONFIRMED	
22-00004	//1//2022 10.00	Pedestrian walking across Prince Albert Rd in	iiijui y	CRICITION AVE - HAW ITIORNE 31	LAST	NONE	TORNING LLI I	UNCONFINIVED	
		marked crosswalk. V1 made left turn from							
		Hawthorne St onto Prince Albert Rd and struck the							
22-39776	4/6/2022 7:59		No Injury	PRINCE ALBERT RD - HAWTHORNE ST	EAST	NONE	TURNING LEFT	TRAFFIC SIGNAL	
22-39770	4/0/2022 7.33	pedestrian.	Non-Fatal	TRINCE ALBERT RD TIAWTHORNEST	LAST	NONE	TORRING ELIT	TRAITIC SIGNAL	
22-17550	2/11/2022 19:4/	Pedestrian ran out into traffic and was struck by V1.		LYNETTE RD - herring cove rd	SOUTH	NONE	STRAIGHT	UNCONTROLLED - UNMARKED	
22 17550	2/11/2022 15.4-	r redestrian run out into traine and was struck by vi.	Non-Fatal	ETTERE HETTING COVE TO	300111	NONE	3110110111	GIVEOIVINGEEED GIVINARRED	
22-15659	2/7/2022 14:47	V1 hit P1	Injury	BAYERS RD - HFX SHOPPING CTR (262UN)	EAST	NONE	TURNING RIGHT	TRAFFIC SIGNAL	
13033	2, , , 2022 14.47	Pedestrian was crossing the ST with Green Light	,,						
		when they were struck by V1 which was executing a	Non-Fatal			IMPROPER PASSING OR LANE			
22-97004	8/8/2022 20:00	eleft turn onto Mumford Rd	Injury	MUMFORD RD - HFX SHOPPING CTR (262UN)	SOUTH	CHANGES	TURNING LEFT	TRAFFIC SIGNAL	
22 37004	0,0,2022 20.03	V1 Westbound on Highfield Park Dr turning left	,,	mem end na maximen me em (2020)	333111	0.11.11020		THURT TO STOTULE	
1		onto Victoria Rd. Pedestrian was crossing Victoria							
		Rd in a marked crosswalk. V1 struck the pedestrian	Non-Fatal						
22-101218	8/18/2022 11:41	as they crossed.	Injury	VICTORIA RD - HIGHFIELD PARK DR	SOUTH	NONE	TURNING LEFT	TRAFFIC SIGNAL	
	5, 10, 2022 11.41		J ,		1	1 -			
		V1 Eastbound on Inlgis St through the intersection							
		of South Park St intending to . P1 crossed road in	Non-Fatal						
22-154452	12/19/2022 17:21	marked crosswalk on Inglis St and struck by V1.	Injury	SOUTH PARK ST - INGLIS ST	EAST	NONE	TURNING RIGHT	AWS	
	, ==, ==== 2, 123	V1 Westbound on Inglis St made left turn onto	J. ,						
		Young Ave and struck a pedestrian proceeding in a	Non-Fatal						
22-122202	10/3/2022 13:50		Injury	YOUNG AVE - INGLIS ST	SOUTH	FAILING TO YIELD TO RIGHT OF WAY	TURNING LEFT	AWS	
	., ., .,		Non-Fatal	<u> </u>				<u> </u>	'
22-91119	7/26/2022 20:10	v1 hit pedestrian in crosswalk	Injury	GARY MARTIN DR - INNOVATION DR	NORTHWEST	FAILING TO YIELD TO RIGHT OF WAY	TURNING LEFT	RA-4	Glare or reflection

Proceedings of proceeding in an entire of the control of the con						1				
## A PROPERTY OF THE PROPERTY			Pedestrian proceeding in marked crosswalk on							
10/15/2007 14.51 10/15/2007			Joseph Howe Dr with walk light illuminated. V1							
Visual managing eth un the own work of South and A systematic Control of A s			attempted a right turn onto Joseph Howe Dr from	Non-Fatal						
2-2-005 2/16/02/2 Harmonian was unable the name decided to the Park to was washing the control of the Park to	22-126014	10/12/2022 14:51	Bayers Rd and struck the pedestrian.	Injury	BAYERS RD - Joseph Howe Dr	SOUTH	NONE	TURNING RIGHT	TRAFFIC SIGNAL	
2-2-005 2/16/02/2 Harmonian was unable the name decided to the Park to was washing the control of the Park to			V1 was making left turn from West to South at 4			'		'		
22-20205			•							
2-28(0) 21/\$12022 \$4 Information Water Visit Author Selectivine proceedings in arranted Visit Author Selectivine proceedings in a remarked Visit Author Selectivine proceedings in a remarked Visit Author Selectivine process Visit Author Selectivi			•							
Vistancia procedura procedura in a mandred Non- Haal Non- Ha	22-20105	2/18/2022 8:11	<u> </u>	No Injury	OXEORD ST - ILIBII FE RD	SOUTH	LINKNOWN	TURNING LEFT	TRAFFIC SIGNAL	Limited visibility
2-9-00 3-7/202 141 Cossourial Coss	22 20103								THE STORKE	Limited visibility
Ven 1 Traveling Resempt Lake to Bedford My Non-Tatal	22 02670				OVEODD ST. II IDII EE DD	WEST	INIATTENITIVE	TUDNING LEET	TRACEIC SIGNAL	
24-9233 84/47022 2428 struck profession from roomania Injury SEG-ORD HWV - KEARREY LAKE RD BLANK NANDOWN TURNING RIGHT TAFFIC SIGNAL	22-93079				OXFORD 31 - JUBILEE KD	WEST	INATIENTIVE	TORNING LEFT	TRAFFIC SIGNAL	
Car I was coming down Coafe Hill and turning right on a real light on to Reamy Leve RD. Petestrates was crossing the intersection of Coafe Hill Car I have sharing into the pedestrate as the was wishing into the pedestrate as the was wishing into the pedestrate in the was was from the pedestrate in crosswalk. VI then field leaves scene in Petersection. 22-128551 10/18/2022 1502 (alling to provide information. VI executing a left turn from Famingo Dr onto Kinghtringge Dr onto Kinghtringg	22.05020				DEDECORD LIVACY - KEARNIEV LAKE DD	DLANIZ	LINUXNIONAIN	TURNING DIGUT	TD A FFIC CICAIAI	
on a red light on to Reamey Lake DD. Peterstrian was crossing the intersection of class HILL OR 1 his struck the pedestrian in crosswalk Southbound on youngs from kempt first 0, collede with Pedestrian proceeding in crosswalk Southbound on youngs from kempt first 0, collede with Pedestrian in crosswalk VI then finded insensation Right Will provide information VI executing a left turn from Famings Dr roth Right Will provide information VI executing a left turn from Famings Dr roth Right Will provide information VI executing a left turn from Famings Dr roth Right Will provide information VI executing a left turn from Famings Dr roth Right Will provide information VI executing a left turn from Famings Dr roth Right Will provide information VI executing a left turn from Famings Dr roth Right Will provide information VI executing a left turn from Famings Dr roth Right Will provide information VI executing a left turn from Famings Dr roth Right Will provide information VI executing a left turn from Famings Dr roth Right Will provide information VI executing a left turn from Famings Dr roth Right Will provide information VI executing a left turn from Famings Dr roth Right Will provide information VI executing a left turn from Famings Dr roth Right Will provide information VI executing a left turn from Famings Dr roth Right Will provide information VI executing a left turn from Famings Dr roth VI executing a left turn from Famings Dr roth Right Will roth Will roth VI executing a left turn from Famings Dr roth VI executing a left turn from Famings Dr roth VI executing a left turn from Famings Dr roth VI executing a left turn from Famings Dr roth VI executing a left turn from Famings Dr roth VI executing a left turn from Famings Dr roth VI executing a left turn from Famings Dr roth VI executing a left turn from Famings Dr roth VI executing will be a section of the famings o	22-95030	8/4/2022 12:08		injury	BEDFORD HWY - KEARNEY LAKE RD	BLANK	UNKNOWN	TURNING RIGHT	TRAFFIC SIGNAL	
was crossing the intersection of Castle Hill. Car 1 hill stratch the pedestrian as he was valleding that the processor in the was valled in in the										
his struck the pedestrain a like was walking into the Non-Fatal Injury ASTE HILL DR - KEARNEY LAKE RD SOUTHWEST NATTENTIVE STRAIGHT RAFIC SIGNAL			,							
1/1/20/20 25/5 Internettion										
Pedestrian proceeding in crosswalk X U collided with Pedestrian was crosswalk X in proceeding in Crosswalk X in			_							
22-128551 10/18/2022 15-02 failing to provide information. V1 executing a left turn from Flamings Dr onto Knight-ring Br. V1 struck the pedestrian. V1 executing a left turn from Flamings Dr onto Knight-ring Br. V1 struck the pedestrian. V1 executing a left turn from Flamings Dr onto Knight-ring Br. V1 struck the pedestrian. V1 executing a left turn from Flamings Dr onto Knight-ring Br. V1 struck the pedestrian. V1 executing a left turn specification entered No injury V1 turn V1 victor depth of the V1	22-98391	8/11/2022 20:56		Injury	CASTLE HILL DR - KEARNEY LAKE RD	SOUTHWEST	INATTENTIVE	STRAIGHT	TRAFFIC SIGNAL	
Pedestrian in crosswalk. V1 then field leaves scene 1/9/18/2022 1505 10/18/202			Pedestrian proceeding in crosswalk Southbound on							
22-14642 11/30/2021 15:02 failing to provide information. Injury VOUNG ST - KEMPT RD WEST FAILING TO VIELD TO RIGHT OF WAY TURNING RIGHT TRAFFIC SIGNAL			Young St from Kempt Rd. V1 collided with							
VI executing a left turn from Flamingo Dr onto Knighturidge Dr. Pedestrian was crossing Flamingo and the control of the contro			Pedestrian in crosswalk. V1 then fled leaves scene	Non-Fatal						
Kinghtsridge Dr. Pedestrian was crossing Hamingo. Non-Fatal Injury FLAMINGO DR. KNIGHTSRIDGE DR NORTH MPROPER TURNING TURNING LEFT STOP CONTROL	22-128551	10/18/2022 15:02	failing to provide information.	Injury	YOUNG ST - KEMPT RD	WEST	FAILING TO YIELD TO RIGHT OF WAY	TURNING RIGHT	TRAFFIC SIGNAL	
Kinghtsridge Dr. Pedestrian was crossing Hamingo. Non-Fatal Injury FLAMINGO DR. KNIGHTSRIDGE DR NORTH MPROPER TURNING TURNING LEFT STOP CONTROL										
Kinghtsridge Dr. Pedestrian was crossing Hamingo Non-Fatal Injury FLAMINGO BR - KNIGHTSRIDGE DR NORTH MPROPER TURNING TURNING LEFT STOP CONTROL			V1 executing a left turn from Flamingo Dr onto							
22-146882 11/39/2022 14-35 pr onto Knightsridge Dr. VI struck the pedestrian. VI wexcured a left turn as pedestrian entered 22-155600 12/22/2022 16:14 intersection and struck pedestrian. VI West on Larry Unker but any but when traffic ahead stopped suddenly. VI swerved to the left to avoid uninvolved whicle, crossed to the left to avoid uninvolved whicle, crossed to the wallway before coming to rest against a guard her wallway before coming			Knightsridge Dr. Pedestrian was crossing Flamingo	Non-Fatal						
V1 secouted a left turn as pedestrian entered 22-155600 12/22/2022 16:14 intersection and stroke pedestrian. V1 West on Larry Uteck Blvd in the Roundabout when traffic ahead stopped sudereh; V1 severed to the left to avoid uninvolved vehicle, crossed over the median and stuck a pedestrian that was in the walkway before coming to rest against a guard injury 22-30299 3/15/2022 15:16 rail. V2-100560 8/17/2022 15:16 rail. V2-100660 8/17/2022 15:16 rail. V2-100660 8/17/2022 15:16 rail. V2-100660 8/17/2022 15:16 rail. V2-100680 8/17/2022 15:16 rail. V3-1006-1006-1006-1006-1006-1006-1006-100	22-146482				FLAMINGO DR - KNIGHTSRIDGE DR	NORTH	IMPROPER TURNING	TURNING LEFT	STOP CONTROL	
22-155500 12/22/2022 15:14 intersection and struck pedestrian. VI West on Larry Utek Blvd in the Roundabout when traffic ahead stopped suddenly. VI swerved to the left to avoid uninvolved vehicle, crossed over the median and stuck a pedestrian that was in the walkway before coming to rest against a guard injury 22-30299 3/15/2022 15:15 rail. Pedestrian was proceeding in crosswalk at Windford Rd struck pedestrian. VI proceeding towards intersection and injury WIMFORD RD - LEPPERT ST OUARTZ DR - LIER RG VI 10/20/202 17:36 istruck a pedestrian in marked crosswalk. 10/10/2022 19:39 vi hit pedestrian in marked crosswalk. VI westbound executed a left turn and struck pedestrian or anxieved in marked crosswalk. VI travelling when unknown pedestrian or anxieved in marked crosswalk. VI travelling when unknown pedestrian or anxieved pedes	22 110 102			, ,	TE HIMTOO EN HINGHIE GEEN	1	IIIII NOI EN TONIUNE	101111110 2211	0.0.00111102	
V1 West on Larry Uteck Blvd in the Roundabout when traffic abead stopped suddenly. V1 swered to the left to avoid uninvolved vehicle, crossed over the median and stuck a pedestrian that was in the walkway before coming to rest against a guard over the median and stuck a pedestrian that was in the walkway before coming to rest against a guard over the median and stuck a pedestrian that was in the walkway before coming to rest against a guard over the median and stuck a pedestrian that was in the walkway before coming to rest against a guard over the median and stuck a pedestrian was proceeding in crosswalk at Mumford Rd and Leppert St. V1 Southbound on Rd and Leppert St. V1 Southbound on Injury Mumford Rd and Leppert St. V1 Southbound on Injury Mumford Rd and Leppert St. V1 Southbound on Injury Mumford Rd and Leppert St. V1 Southbound on Injury Mumford Rd and Leppert St. V1 Southbound on Injury V1 Injury Rd Podestrian in marked crosswalk. Injury QUARTZ DR - LIER RG WEST INATTENTIVE STRAIGHT STOP CONTROL V1 Westbound executed a left turn and struck Injury CALEDONIA RD - Main St. V1 Westbound executed a left turn and struck Injury CALEDONIA RD - Main St. V1 Westbound executed a left turn and struck Injury CALEDONIA RD - Main St. V1 Westbound executed a left turn and struck Injury CALEDONIA RD - Main St. V1 Westbound executed a left turn and struck Injury CALEDONIA RD - Main St. V1 Westbound executed a left turn and struck Injury CALEDONIA RD - Main St. V1 Westbound executed a left turn and struck Injury CALEDONIA RD - Main St. V1 West None STRAIGHT MID-BLOCK Pedestrian walked behind V1 V1 reversed then Rough Midney V1 Westers Main St. V1 West Main walked away. No Injury CALEDONIA RD - MONASTERY LN UNKNOWN UNKNOWN REVERSING UNCONFIRMED	22-155600		•	No Injury	VIMY AVE - LACEWOOD DR	FΔST	NONE	TURNING LEFT	LINCONFIRMED	
when traffic ahead stopped suddenly, V1 swerwed to the left to avoid uninvolved vehicle, crossed over the median and stuck a pedestrian that was in the walkway before coming to rest against a guard injury and the guard injury and the walkway before coming to rest against a gua	22 133000			i i i i i i i i i i i i i i i i i i i	VIIII AVE BROEWOOD BR	L7131	NONE	TOMINIO EEL T	ONCOM MINIED	
to the left to avoid uninvolved vehicle, crossed over the median and stuck a pedestrian that was in the walkway before coming to rest against a guard in lipury and the walkway before coming to rest against a guard in lipury and the walkway before coming to rest against a guard in lipury and the walkway before coming to rest against a guard in lipury and the walkway before coming to rest against a guard in the walkway before coming to rest against a guard in lipury and the walkway before coming to rest against a guard in lipury and the walkway before coming to rest against a guard in lipury and the walkway before coming to rest against a guard in lipury and the walkway before coming to rest against a guard in lipury and the walkway before coming to rest against a guard in lipury and the walkway before coming to rest against a guard in lipury and the walkway before coming to rest against a guard in lipury and the walkway before coming to rest against a guard in lipury and the walkway before coming to rest against a guard in lipury and the walkway before coming to rest against a guard in lipury and the walkway before coming to rest against a guard in lipury and the walkway before coming to rest against a guard in lipury and the walkway before coming to rest against a guard in lipury and the walkway before coming to rest against a guard in lipury and the walkway before coming the walkway and the walkway			-							
over the median and stuck a pedestrian that was in the walkway before coming to rest against a guard [Injury] and the walkway before coming to rest against a guard [Injury] and the walkway before coming to rest against a guard [Injury] and the walkway before coming to rest against a guard [Injury] and the walkway before coming to rest against a guard [Injury] and the walkway before coming to rest against a guard [Injury] and the walkway before coming to rest against a guard [Injury] and the walkway before coming to rest against a guard [Injury] and the walkway before coming to rest against a guard [Injury] and the walkway before coming to rest against a guard [Injury] and the walkway before coming to rest against a guard [Injury] and the walkway before coming to rest against a guard [Injury] and the walkway before coming to rest against a guard [Injury] and the walkway before coming to rest against a guard [Injury] and the walkway before coming to rest against a guard [Injury] and the walkway before coming to rest against a guard [Injury] and the walkway before coming to rest against a guard [Injury] and the walkway before destrian in a marked crosswalk. Injury and the properties of the properties o										
22-30299 3/15/2022 15:16 rall. the walkway before coming to rest against a guard injury and some pedestrian was proceeding in crosswalk at Mumford Rd and Leppert St. VI Southbound on 22-100686 8/17/2022 8:55 Mumford Rd struck pedestrian. Injury MUMFORD RD - LEPPERT ST SOUTH DEVICE OR OFFICER STRAIGHT RA-5 VI proceeding towards intersection and intentive. VI then ran through Stop Sign and 22-129497 10/20/2022 17:36 struck a pedestrian in marked crosswalk. Injury SACKVILLE ST - LOWER WATER ST NONE STRAIGHT STOP CONTROL VI Westbound executed a left turn and struck Non-Fatal 10/25/2022 22:39 pedestrian in a marked crosswalk. Injury SACKVILLE ST - LOWER WATER ST NONE TURNING LEFT TRAFFIC SIGNAL VI travelling when unknown pedestrian walked in front of VI causing minor collision. Pedestrian got Pedestrian walked behind VI VI reversed then Pedestrian walked behind VI VI reversed then Pedestrian walked Delind VI VI reversed then Pedestrian walked Struck the pedestrian Pedestrian walked Struck the pedestrian Pedestrian walked Struck when it Non-Fatal 10/12/2022 14:10 struck the pedestrian Pedestrian walked Struck when it Non-Fatal 10/12/2022 14:10 struck the pedestrian Pedestrian walked Struck when it Non-Fatal 10/12/2022 14:10 struck the pedestrian										
22-120099 3/15/2022 15:16 rail. roil. redestrian was proceeding in crosswalk at Mumford Rd and Leppert St. V1 Southbound on Mumford Rd struck pedestrian. linjury MUMFORD RD - LEPPERT ST SOUTH DEVICE OR OFFICER STRAIGHT RA-5 22-129497 10/20/22 17:36 struck a pedestrian in marked crosswalk. Injury QUARTZ DR - LIER RG WEST INATTENTIVE STRAIGHT STOP CONTROL 22-83364 7/10/2022 1:19 v1 hit pedestrian in crosswalk Injury SACKVILLE ST - LOWER WATER ST EAST NONE TURNING LEFT STOP CONTROL 22-131616 10/25/2022 2:23 p destrian in a marked crosswalk. Injury CALEDONIA RD - MAIN ST EAST NONE TURNING LEFT TRAFFIC SIGNAL 22-28704 3/11/2022 1:15 v1 under Struck a pedestrian in a marked crosswalk. Injury CALEDONIA RD - MAIN ST EAST NONE STRAIGHT RA-5 10/10/2022 1:19 v1 hit pedestrian was proceeding in crosswalk injury SACKVILLE ST - LOWER WATER ST EAST NONE TURNING LEFT TRAFFIC SIGNAL 10/25/2022 2:23 p destrian in a marked crosswalk. Injury CALEDONIA RD - MAIN ST EAST NONE STRAIGHT MID-BLOCK 10/10/25/2022 1:19 v1 with in a marked crosswalk. Injury CALEDONIA RD - MAIN ST WEST NONE STRAIGHT MID-BLOCK 10/10/25/2022 1:19 v1 with pedestrian walked behind V1 V1 reversed then grow and walked away. No lnjury HELENE AVE - MAIN ST WEST NONE STRAIGHT MID-BLOCK 10/10/25/2022 1:10 struck the pedestrian walked behind V1 V1 reversed then was crossing Morris St. V1 was making a right turn from Morris St onto Queen St when it Non-fatal right turn from Morris St onto Queen St when it Non-fatal right turn from Morris St onto Queen St when it Non-fatal right turn from Morris St onto Queen St when it Non-fatal right turn from Morris St onto Queen St when it Non-fatal right turn from Morris St onto Queen St when it Non-fatal right turn from Morris St onto Queen St when it Non-fatal right turn from Morris St onto Queen St when it Non-fatal right turn from Morris St onto Queen St when it Non-fatal right turn from Morris St onto Queen St when it Non-fatal right was recommended to the force of the fata of the fata of the fata of the fata of the f			-	No. Falal						
Pedestrian was proceeding in crosswalk at Mumford Rd and Leppert St. V1 Southbound on Mon-Fatal 22-100686 8/17/2022 8:55 Mumford Rd struck pedestrian. In jury MUMFORD RD - LEPPERT ST SOUTH DEVICE OR OFFICER STRAIGHT RA-5 V1 proceeding towards intersection and inattentive. V1 then ran through Stop Sign and Non-Fatal 22-12947 10/20/2022 17:36 struck a pedestrian in marked crosswalk. In jury Non-Fatal 22-83364 7/10/2022 1:19 v1 hit pedestrian in crosswalk In jury SACKVILLE ST - LOWER WATER ST EAST NONE TURNING LEFT STOP CONTROL V1 Westbound executed a left turn and struck Non-Fatal 22-131616 10/25/2022 22:39 pedestrian in a marked crosswalk. In jury CALEDONIA RD - MAIN ST EAST NONE TURNING LEFT TRAFFIC SIGNAL V1 travelling when unknown pedestrian walked in front of V1 causing minor collision. Pedestrian got 22-28704 3/11/2022 14:57 up and walked away. No Injury Pedestrian walked behind V1 V1 reversed then 22-129171 10/12/2022 14:10 Struck the pedestrian walked struck a pedestrian walked struck the pedestrian walked struck a pedestrian walked struck the pedestrian walked struck and struck a pedestrian walked stru			,							
Mumford Rd and Leppert St. VI Southbound on 8/17/2022 8:55 Mumford Rd struck pedestrian. Injury MUMFORD RD - LEPPERT ST SOUTH DEVICE OR OFFICER STRAIGHT RA-5 VI proceeding towards intersection and inattentive. VI then ran through Stop Sign and Non-Fatal Injury QUARTZ DR - LIER RG WEST INATTENTIVE STRAIGHT STOP CONTROL 22-83364 7/10/2022 1:19 vI hit pedestrian in crosswalk Injury SACKVILLE ST - LOWER WATER ST EAST NONE TURNING LEFT STOP CONTROL VI Westbound executed a left turn and struck Injury CALEDONIA RD - MAIN ST EAST NONE TURNING LEFT TRAFFIC SIGNAL VI travelling when unknown pedestrian walked in front of VI causing minor collision. Pedestrian got VI travelling when unknown pedestrian walked in front of VI causing minor collision. Pedestrian got Pedestrian walked behind VI VI reversed then right turn from Morris St. VI was making a right turn from Morris St. VI was making a right turn from Morris St. vI was making a right turn from Morris St. vI was making a right turn from Morris St. vI was making a right turn from Morris St. vI was making a right turn from Morris St. vI was making a right turn from Morris St. vI was making a right turn from Morris St. vI was making a right turn from Morris St. vI was making a right turn from Morris St. vI was making a right turn from Morris St. vI was making a right turn from Morris St. vI was making a right turn from Morris St. vI was making a right turn from Morris St. vI was making a right turn from Morris St. vI was making a right turn from Morris St. vI was making a right turn from Morris St. vI was making a right turn from Morris St. vI was making a right turn from Morris St. vI was making a right turn from Morris St. vI was making a ri	22-30299	3/15/2022 15:16		Injury	HOGAN CRT - LARRY UTECK BLVD	WEST	NONE	STRAIGHT	UNCONFIRMED	
22-129497 10/20/2022 13-136 struck a pedestrian in marked crosswalk. Injury MUMFORD RD - LEPPERT ST SOUTH DEVICE OR OFFICER STRAIGHT RA-5 22-129497 10/20/2022 13-136 struck a pedestrian in marked crosswalk. Injury QUARTZ DR - LIER RG WEST INATTENTIVE STRAIGHT STOP CONTROL 22-83364 7/10/2022 13-19 v1 hit pedestrian in crosswalk Injury SACKVILLE ST - LOWER WATER ST EAST NONE TURNING LEFT STOP CONTROL 22-131616 10/25/2022 23-39 pedestrian in a marked crosswalk. Injury CALEDONIA RD - MAIN ST EAST NONE TURNING LEFT TRAFFIC SIGNAL 22-28704 3/11/2022 14-150 struck the pedestrian walked behind V1 V1 reversed then for of V1 causing minor collision. Pedestrian go right turn from Morris St onto Queen St when it No Injury Pedestrian walked a right turn from Morris St onto Queen St when it No Injury Pedestrian walked be not Quinopart to the pedestrian walked a right turn from Morris St onto Queen St when it No Injury Pedestrian walked in No Injury Pedestrian walked be not Quinopart to Quinopart turn from Morris St onto Queen St when it No Injury Pedestrian walked be not Quinopart turn from Morris St onto Queen St when it No Injury Pedestrian walked be not Quinopart turn from Morris St onto Queen St when it No Injury Pedestrian was crossing Morris St. V1 was making a right turn from Morris St onto Queen St when it No Injury Pedestrian was crossing Morris St. V1 was making a right turn from Morris St onto Queen St when it No Injury Pedestrian was crossing Morris St. V1 was making a right turn from Morris St onto Queen St when it No Injury Pedestrian was crossing Morris St. V1 was making a right turn from Morris St onto Queen St when it No Injury Pedestrian was crossing Morris St. V1 was making a right turn from Morris St onto Queen St when it No Injury Pedestrian was crossing Morris St. V1 was making a right turn from Morris St onto Queen St when it No Injury Pedestrian was crossing Morris St. V1 was making a right turn from Morris St onto Queen St when it No Injury Pedestrian SOUTH PEDENT TO THE PEDENT TO THE PEDENT TO T			, •							
V1 proceeding towards intersection and inattentive. V1 then ran through Stop Sign and Non-Fatal Non-			• •	Non-Fatal						
Inattentive. V1 then ran through Stop Sign and Injury QUARTZ DR - LIER RG WEST INATTENTIVE STRAIGHT STOP CONTROL	22-100686	8/17/2022 8:55	Mumford Rd struck pedestrian.	Injury	MUMFORD RD - LEPPERT ST	SOUTH	DEVICE OR OFFICER	STRAIGHT	RA-5	
22-129497 10/20/2022 1:19 v1 hit pedestrian in marked crosswalk. Injury QUARTZ DR - LIER RG WEST INATTENTIVE STRAIGHT STOP CONTROL 22-83364 7/10/2022 1:19 v1 hit pedestrian in crosswalk Injury SACKVILLE ST - LOWER WATER ST EAST NONE TURNING LEFT STOP CONTROL 22-131616 10/25/2022 2:39 pedestrian in a marked crosswalk. Injury CALEDONIA RD - MAIN ST EAST NONE TURNING LEFT TRAFFIC SIGNAL V1 travelling when unknown pedestrian walked in front of V1 causing minor collision. Pedestrian got 22-28704 3/11/2022 14:57 up and walked away. No Injury HELENE AVE - MAIN ST WEST NONE STRAIGHT MID-BLOCK Pedestrian walked behind V1 V1 reversed then struck the pedestrian was crossing Morris St. V1 was making a right turn from Morris St onto Queen St when it Non-Fatal			, ,							
Non-Fatal 22-83364 7/10/2022 1:19 v1 hit pedestrian in crosswalk Injury SACKVILLE ST - LOWER WATER ST EAST NONE TURNING LEFT STOP CONTROL V1 Westbound executed a left turn and struck Injury CALEDONIA RD - MAIN ST EAST NONE TURNING LEFT TRAFFIC SIGNAL V1 travelling when unknown pedestrian walked in front of V1 causing minor collision. Pedestrian got 22-28704 3/11/2022 14:57 up and walked away. No Injury HELENE AVE - MAIN ST WEST NONE STRAIGHT MID-BLOCK Pedestrian walked behind V1 V1 reversed then 22-129171 10/12/2022 14:01 struck the pedestrian Pedestrian Pedestrian Pedestrian walked a right turn from Morris St onto Queen St when it Non-Fatal			inattentive. V1 then ran through Stop Sign and	Non-Fatal						
22-8364 7/10/2022 1:19 v1 hit pedestrian in crosswalk Injury SACKVILLE ST - LOWER WATER ST EAST NONE TURNING LEFT STOP CONTROL V1 Westbound executed a left turn and struck Non-Fatal Injury CALEDONIA RD - MAIN ST EAST NONE TURNING LEFT TRAFFIC SIGNAL V1 travelling when unknown pedestrian walked in front of V1 causing minor collision. Pedestrian got V2-28704 3/11/2022 14:57 up and walked away. No Injury HELENE AVE - MAIN ST WEST NONE STRAIGHT MID-BLOCK Pedestrian walked behind V1 V1 reversed then No Injury QUINPOOL RD - MONASTERY LN UNKNOWN UNKNOWN REVERSING UNCONFIRMED Pedestrian was crossing Morris St. V1 was making a right turn from Morris St onto Queen St when it Non-Fatal	22-129497	10/20/2022 17:36	struck a pedestrian in marked crosswalk.	Injury	QUARTZ DR - LIER RG	WEST	INATTENTIVE	STRAIGHT	STOP CONTROL	
V1 Westbound executed a left turn and struck 22-131616 10/25/2022 22:39 pedestrian in a marked crosswalk. V1 travelling when unknown pedestrian walked in front of V1 causing minor collision. Pedestrian got 22-28704 3/11/2022 14:57 up and walked away. No Injury HELENE AVE - MAIN ST WEST NONE STRAIGHT MID-BLOCK Pedestrian walked behind V1 V1 reversed then struck the pedestrian No Injury QUINPOOL RD - MONASTERY LN UNKNOWN UNKNOWN REVERSING UNCONFIRMED Pedestrian was crossing Morris St. V1 was making a right turn from Morris St onto Queen St when it Non-Fatal Non				Non-Fatal						
V1 Westbound executed a left turn and struck pedestrian in a marked crosswalk. Injury CALEDONIA RD - MAIN ST EAST NONE TURNING LEFT TRAFFIC SIGNAL V1 travelling when unknown pedestrian walked in front of V1 causing minor collision. Pedestrian got 22-28704 3/11/2022 14:57 up and walked away. No Injury HELENE AVE - MAIN ST WEST NONE STRAIGHT MID-BLOCK Pedestrian walked behind V1 V1 reversed then struck the pedestrian was crossing Morris St. V1 was making a right turn from Morris St onto Queen St when it Non-Fatal	22-83364	7/10/2022 1:19	v1 hit pedestrian in crosswalk	Injury	SACKVILLE ST - LOWER WATER ST	EAST	NONE	TURNING LEFT	STOP CONTROL	
22-131616 10/25/2022 22:39 pedestrian in a marked crosswalk. Injury CALEDONIA RD - MAIN ST EAST NONE TURNING LEFT TRAFFIC SIGNAL V1 travelling when unknown pedestrian walked in front of V1 causing minor collision. Pedestrian got 22-28704 3/11/2022 14:57 up and walked away. No Injury HELENE AVE - MAIN ST WEST NONE STRAIGHT MID-BLOCK Pedestrian walked behind V1 V1 reversed then struck the pedestrian Pedestrian was crossing Morris St. V1 was making a right turn from Morris St onto Queen St when it Non-Fatal				1						
V1 travelling when unknown pedestrian walked in front of V1 causing minor collision. Pedestrian got 22-28704 3/11/2022 14:57 up and walked away. No Injury HELENE AVE - MAIN ST WEST NONE STRAIGHT MID-BLOCK Pedestrian walked behind V1 V1 reversed then struck the pedestrian No Injury QUINPOOL RD - MONASTERY LN UNKNOWN UNKNOWN REVERSING UNCONFIRMED Pedestrian was crossing Morris St. V1 was making a right turn from Morris St onto Queen St when it Non-Fatal	22-131616				CALEDONIA RD - MAIN ST	EAST	NONE	TURNING LEFT	TRAFFIC SIGNAL	
front of V1 causing minor collision. Pedestrian got 22-28704 3/11/2022 14:57 up and walked away. No Injury HELENE AVE - MAIN ST WEST NONE STRAIGHT MID-BLOCK Pedestrian walked behind V1 V1 reversed then struck the pedestrian No Injury QUINPOOL RD - MONASTERY LN UNKNOWN UNKNOWN REVERSING UNCONFIRMED Pedestrian was crossing Morris St. V1 was making a right turn from Morris St onto Queen St when it Non-Fatal				, , ,	-				3 3 3 3 3 3 3 3 3 3 3 3 3 3 3 3 3 3 3 3	
22-28704 3/11/2022 14:57 up and walked away. No Injury HELENE AVE - MAIN ST WEST NONE STRAIGHT MID-BLOCK Pedestrian walked behind V1 V1 reversed then Struck the pedestrian was crossing Morris St. V1 was making a right turn from Morris St onto Queen St when it Non-Fatal			· ·							
Pedestrian walked behind V1 V1 reversed then 22-129171 10/12/2022 14:10 struck the pedestrian No Injury QUINPOOL RD - MONASTERY LN UNKNOWN UNKNOWN REVERSING UNCONFIRMED Pedestrian was crossing Morris St. V1 was making a right turn from Morris St onto Queen St when it Non-Fatal	22-28704		•	No Injury	HELENE AVE - MAIN ST	WEST	NONE	STRAIGHT	MID-BLOCK	
22-129171 10/12/2022 14:10 struck the pedestrian Pedestrian was crossing Morris St. V1 was making a right turn from Morris St onto Queen St when it Non-Fatal	22-20/04			110 Injury	TIELETTE TALE INITIALITY	*****	TOTE	JIMAIGITI	WIID DEOCK	
Pedestrian was crossing Morris St. V1 was making a right turn from Morris St onto Queen St when it Non-Fatal	22 120171			No Inium	OLUMBOOL BD. MONASTERVIN	LINIKNIOVAVNI	LINKNOWN	DEVEDSING	LINCONFIRMED	
right turn from Morris St onto Queen St when it Non-Fatal	22-1291/1	10/12/2022 14:10		NO INJURY	QUINFOUL RD - IVIONASTERY LIV	OINKINOVIN	UNNINUWIN	VEAEVOINA	UNCUNFIKIVIED	
·			· · · · · · · · · · · · · · · · · · ·	No. Est.						
122-91291 7/27/2022 9:21 struck the pedestrian. Injury QUEEN ST - MORRIS ST EAST NONE TURNING RIGHT AWS			_							
	22-91291	7/27/2022 9:21	struck the pedestrian.	Injury	QUEEN ST - MORRIS ST	EAST	NUNE	TURNING RIGHT	AWS	

		Pedestrian was struck by unknown vehicle while in	Non-Eatal						
22 40254		•		CLADSTONE ST. NORTH ST	EAST	EALLING TO VIELD TO BIGHT OF WAY	STRAIGHT	DDED	
22-40354	4///2022 12:16	crosswalk. Vehicle then fled the scene.	Injury	GLADSTONE ST - NORTH ST	EAST	FAILING TO YIELD TO RIGHT OF WAY	STRAIGHT	RRFB	
		Pedestrian began to cross Old Ferry Rd within a							
		crosswalk. Unknown V1Northbound on Portland St							
		turned left onto Old Ferry Rd. The drivers side							
		mirror of V1 struck Pedestrians elbow. V1 stopped	Non-Fatal						
22-94262	8/2/2022 17:17	to check on Pedestrian before leaving scene	Injury	Portland St - OLD FERRY RD	NORTH	UNKNOWN	TURNING LEFT	UNCONTROLLED - MARKED	
		V1 was turning left onto Beaver Bank RD from Old							
		Sackville RD towards Sackville DR and struck a							
		pedestrian in the cross walk. The status of the lights	Non-Fatal						
22-54442	5/8/2022 22:09		Injury	BEAVER BANK CONN - OLD SACKVILLE RD	SOUTH	UNKNOWN	TURNING LEFT	TRAFFIC SIGNAL	
22 34442		V1 turning left from Old Sambro Rd onto Dentith Rd		BETTVER BY WIN COUNTY OF BY TORVIELE NO	300111	OTHER CONTROL	TOWNING ELIT	THE STORKE	I.
		and struck Pedestrian crossing Dentith Rd along Old							
22 45674		•		DENITITU DD. OLD CAMADDO DD.	MECT	LINIANOMAN	TURNUNGUEET	TD A FFIC CICAIAI	12.50.4 0.000
22-45674	4/19/2022 22:21	Sampro Kd.	Injury	DENTITH RD - OLD SAMBRO RD	WEST	UNKNOWN	TURNING LEFT	TRAFFIC SIGNAL	Limited visibility
		The light turned green and V1 slowly proceeded							
		into the intersection, waiting for the vehicle							
		opposite to proceed since that vehicle had the right							
		of way. That vehicle proceeded forward a bit and							
		then stopped. V1 thought the vehicle was							
		stopping to allow him to turn in front of it so he							
		proceeded slowly through the intersection. He							
		said at the last minute, he saw the person walking							
			Non Fatal						
22 42222		across the ST in the crosswalk. It was dark so he	Non-Fatal					TD 4 5510 0101111	
22-10283		did not see the ped until then.	Injury	COLE HARBOUR RD - Otago dr	WEST	FAILING TO YIELD TO RIGHT OF WAY	TURNING LEFT	TRAFFIC SIGNAL	
		v1 struck pedestrian in marked crosswalk as it	Non-Fatal						
22-88040	7/20/2022 7:44		Injury	COLE HARBOUR RD - OTAGO DR	NORTH	UNKNOWN	TURNING LEFT	TRAFFIC SIGNAL	
		V1 Southbound on Oxford and made a left turn							
		onto Coburg Rd and struck a pedestrian near the	Non-Fatal						
22-103363	8/23/2022 6:39	intersection.	Injury	COBURG RD - OXFORD ST	EAST	UNKNOWN	TURNING LEFT	TRAFFIC SIGNAL	
		V1 turn right and struck a pedestrian in a marked	Non-Fatal						
22-51984	5/3/2022 14:51	crosswalk.	Injury	QUINPOOL RD - OXFORD ST	UNKNOWN	NONE	TURNING RIGHT	TRAFFIC SIGNAL	
		Pedestrian wearing dark clothing laid down in the	Non-Fatal						
22-147021		middle of the road and was run over by V1.	Injury	OXFORD ST - PEPPERELL ST	SOUTH	NONE	TURNING LEFT	UNCONFIRMED	Limited visibility, view obstructed
		V1 Southbound on Prince Arthur Ave collided with	91						, , , , , , , , , , , , , , , , , , , ,
			Non-Fatal						
22 22002				DRINGE ARTHUR AVE. DIFACANT CT	COLITU	LINKNOWN	CTDAICHT	STOR CONTROL	
22-33892	3/23/2022 16:03		Injury	PRINCE ARTHUR AVE - PLEASANT ST	SOUTH	UNKNOWN	STRAIGHT	STOP CONTROL	
		Pedestrian grazed by unknown V1 while proceeding			===				
22-97043		in marked crosswalk.	Injury	LAKEFRONT RD - PORTLAND ST	WEST	UNKNOWN	STRAIGHT	RA-5	
		V1 was turning left onto Quinpool from Preston St.							
		Pedestrian was crossing Quinpool to Preston St in a	Non-Fatal						
22-76715	6/25/2022 19:11	marked crosswalk. V1 struck Pedestrian.	Injury	QUINPOOL RD - PRESTON ST	WEST	NONE	TURNING LEFT	TRAFFIC SIGNAL	
		V1 Southbound on Hollis St. Pedestrian travelling							
		same direction next to V1. V1 turned right at							
		intersection of Hollis and Prince St then struck							
		Pedestrian proceeding straight thru crosswalk with	Non-Fatal						
22-26992	3/7/2022 15:24		Injury	HOLLIS ST - PRINCE ST	UNKNOWN	UNKNOWN	TURNING RIGHT	TRAFFIC SIGNAL	
22-20332			iiijui y	HOLLIS ST - FIMINGE ST	CINKINOWIN	CHANACAMIA	I DIMINIO NIGHT	INAPPIC SIGNAL	
		Vehicle 1 travelling West on Prince, turned North	N						
		on Brunswick. Female ran across the street not in a					-		
22-66667	6/4/2022 3:59	crosswalk and struck his vehicle.	Injury	BRUNSWICK ST - PRINCE ST	NORTH	NONE	TURNING RIGHT	TRAFFIC SIGNAL	

		V1 turned left on Creen Light Dedectrion entered							
		V1 turned left on Green Light. Pedestrian entered	Nam Fatal			FALLING TO VIELD TO DIGUT OF WAY			
		crosswalk to proceed in same direction from which		DRUMSWICK CT. DRINGS CT.	MEST	FAILING TO YIELD TO RIGHT OF WAY,	TUDAUNG LEET		
22-86040			Injury	BRUNSWICK ST - PRINCE ST	WEST	INATTENTIVE	TURNING LEFT	TRAFFIC SIGNAL	
		·	Non-Fatal						
22-154078			Injury	BEECH ST - QUINPOOL RD	WEST	NONE	STRAIGHT	TRAFFIC SIGNAL	
		V1 EASTBOUND ON QUINPOOL RD. PEDESTRIAN							
		ENTERED ROAD WITH NO CROSSWALK AND							
		ATTEMPTED TO CROSS FOUR LANES OF TRAFFIC. V1	Non-Fatal						
22-41414	4/9/2022 21:56	STRUCK PEDESTRIAN	Injury	ROSEBANK AVE - QUINPOOL RD	EAST	NONE	STRAIGHT	MID-BLOCK	
		V1 was at the Red Lght on Quinpool Rd and Vernon							
		St. The light turned Green and V1 turned left. V1							
		one struck Pedestrian that was crossing the ST on	Non-Fatal						
22-61529	5/24/2022 11:52	Quinpool Rd in a marked crosswalk.	Injury	VERNON ST - QUINPOOL RD	NORTH	FAILING TO YIELD TO RIGHT OF WAY	TURNING LEFT	TRAFFIC SIGNAL	
		V1 Westbound on Wright Ave preparing to turn left							
		onto Raddall when it struck an Eastbound travelling							
		pedestrian crossing from the Raddall side in a	Non-Fatal	JOSEPH ZATZMAN DR - RADDALL AVE and					
22-22102	2/23/2022 8:29	crosswalk.	Injury	WRIGHT AVE	WEST	FAILING TO YIELD TO RIGHT OF WAY	TURNING LEFT	TRAFFIC SIGNAL	Limited visibility
		V1 executed a left turn from Drysdale turning onto	Non-Fatal						
22-14527	2/4/2022 10:39	River and striking a pedestrian.	Injury	DRYSDALE RD - RIVER RD	NORTH	UNKNOWN	TURNING LEFT	UNCONTROLLED - UNMARKED	
		V1 Southbound on Robie St. The Pedestrian							
		proceeding East across Robie St at Cedar St was	Non-Fatal						
22-127071	10/15/2022 6:37	struck by V1	Injury	CEDAR ST - ROBIE ST	SOUTH	NONE	STRAIGHT	UNCONTROLLED - UNMARKED	
		Pedestrian crossing intersection in a marked							
		crosswalk was struck by unknown V1 turning right	Non-Fatal						
22-153804	12/17/2022 21:58	onto Robie St from Spring Garden Rd.	Injury	SPRING GARDEN RD - ROBIE ST	NORTH	IMPROPER TURNING	TURNING RIGHT	TRAFFIC SIGNAL	
		V1 turning left from Robie St onto Quinpool Rd							
		struck a pedestrian in marked crosswalk proceeding							
22-142407	11/20/2022 18:26	across Quinpool Rd.	No Injury	QUINPOOL ROAD - ROBIE STREET	WEST	NONE	TURNING LEFT	TRAFFIC SIGNAL	
		V1 exited the Bus Terminal parking lot proceeded			'	<u>'</u>	'		
		to execute a left turn onto Mumford Rd with a							
		Green Light then struck a pedestrian crossing the	Non-Fatal						
22-116572	9/20/2022 20:09	ROADWAY.	Injury	MUMFORD RD - ROMANS AVE	WEST	UNKNOWN	TURNING LEFT	TRAFFIC SIGNAL	
		V1 stopped waiting for pedestrians to cross. V1							
		started moving with no one crossing when another							
22-77989			No Injury	MUMFORD RD - ROMANS AVE	EAST	UNKNOWN	STRAIGHT	UNCONFIRMED	
			Non-Fatal						<u>'</u>
22-150992			Injury	BAYERS RD - ROWE AVE	EAST	NONE	STRAIGHT	UNCONTROLLED - UNMARKED	
			, ,						
		V1 executed a left turn from Sackville St onto							
		Brunswick St. Pedestrian was walking through the							
		crosswalk with the "Walk" Sign activated. V1 made	Non-Fatal						
22-36231		_	Injury	SACKVILLE ST - BRUNSWICK ST	EAST	FAILING TO YIELD TO RIGHT OF WAY	TURNING LEFT	TRAFFIC SIGNAL	
55251			Non-Fatal		== ·= ·				
22-128830		·	Injury	BARRINGTON ST - SACKVILLE ST	EAST	FAILING TO YIELD TO RIGHT OF WAY	TURNING LEFT	TRAFFIC SIGNAL	View obstructed, glare or reflection
		V1 Southbound on Barrington St. V1 stopped to	.,,						
		continue left onto Sackville St with Green Light.							
		Pedestrian in crosswalk with light to proceed when	Non-Fatal						
22-28359	3/10/2022 18:56		Injury	BARRINGTON ST - SACKVILLE ST	SOUTHEAST	NONE	TURNING LEFT	TRAFFIC SIGNAL	
20000		V1 struck Pedestrian in a crosswalk while turning	,,		3332.131				
22-85752			No Injury	QUEEN ST - SACKVILLE ST	EAST	NONE	TURNING RIGHT	STOP CONTROL	
03/32	7 1 13 2022 0.33			Z	27.07			J.J. COMMOL	

22-135969	11/4/2022 18:45 V1 reversing on Slater St struck a pedestrian.	No Injury	BARRINGTON ST - SALTER ST	EAST	BACKING UNSAFELY	REVERSING	UNCONFIRMED	1
22-133909		NO IIIJury	BARRINGTON ST - SALTER ST	EAST	BACKING UNSAFELY	REVERSING	UNCONFIRMED	
	V1 Eastbound on Inlgis St at four way Stop with	No. Fatal						
	Tower Rd. Pedestrian crossing in marked crosswalk							
22-27154	3/7/2022 23:14 struck by V1.	Injury	INGLIS ST - SOUTH BLAND ST	EAST	NONE	STRAIGHT	RA-4	Limited visibility
	V1 Eastbound on Fenwick St struck a pedestrian on							
	the left side of body with the passenger side	Non-Fatal						
22-27762	3/9/2022 11:57 window.	Injury	FENWICK ST - SOUTH PARK ST	EAST	UNKNOWN	STRAIGHT	ROADWAY	
	V1 Westbound on Sackville Dr turned left onto							
	South Park St. Pedestrian was walking through the							
	crosswalk at Sackville and South Park St. V1 collided	Non-Fatal						
22-5473	1/14/2022 20:25 with Pedestrian	Injury	SACKVILLE ST - SOUTH PARK ST	SOUTHWEST	FAILING TO YIELD TO RIGHT OF WAY	TURNING LEFT	TRAFFIC SIGNAL	Glare or reflection
	V1 struck a pedestrian proceeding across roadway	Non-Fatal						
22-124061	10/7/2022 16:55 not in a marked crosswalk	Injury	BARRINGTON ST - SPRING GARDEN RD	SOUTH	NONE	STRAIGHT	MID-BLOCK	
	Pedestrian Northwest on Barrington St crossing the							
	intersection with Spring Garden Rd. V1 Eastbound							
	on Spring Garden Rd attempting to turn right to							
		Non-Fatal						
22-8075	1/20/2022 14:07 lifted them off the ground.	Injury	BARRINGTON ST - SPRING GARDEN RD	EAST	NONE	TURNING RIGHT	TRAFFIC SIGNAL	
22 00/3	Pedestrian walking across entrance to retail outlets	,,						
	on Chain Lake Dr. V1 stopped, turned right then	Non-Fatal						
22-39374	4/3/2022 11:30 struck the pedestrian.	Injury	CHAIN LAKE DR - TA35 RD	WEST	NONE	TURNING RIGHT	TRAFFIC SIGNAL	
22-39374	4/3/2022 11:30 Struck the pedestrian.	iiijui y	CHAIN LAKE DK - TASS KD	WLST	NONE	TORIVING RIGHT	TRAFFIC SIGNAL	
	V1 negotiating as curve at the end of River Rd and							
	went wide on the turn. V1 crossed center into							
	oncoming LN and aggressively applied brakes. V1							
	front tire locked up on gravel and slid out, causing							
	the bike to fall to its right side and slide on the							
	asphalt. There were two pedestrians standing on							
	the bridge looking at the river when V1 went down.							
	V1 slid into the side of the bridge striking both							
	pedestrians and causing serious injury to both							
	parties who were on the opposite side of the RD	Non-Fatal			DRIVING TOO FAST FOR CONDITIONS,	NEGOTIATING A		
22-70083	6/11/2022 11:27 from V1s driving LN.	Injury	RIVER RD - Terence Bay RD	SOUTH	INATTENTIVE	CURVE	ROADWAY	
	V1 Southbound on Hollis St didnt stop at Stop Sign	Non-Fatal						
22-129826	10/21/2022 13:58 then struck pedestrian in marked crosswalk.	Injury	HOLLIS ST - TERMINAL RD	SOUTH	FAILING TO YIELD TO RIGHT OF WAY	TURNING LEFT	AWS	
	V1 Southbound on Nine Mile Dr from Oceanview Dr							
	struck a pedestrian which had run across street just							
22-72147	6/15/2022 16:07 before Trenan Gate Rd.	No Injury	NINE MILE DR - TERNAN GATE	SOUTH	NONE	STRAIGHT	MID-BLOCK	
	V1 rolled over pedestrians foot when they stepped							
22-101658	8/19/2022 11:31 into ST.	Injury	VICTORIA RD - THISTLE ST?	WEST	NONE	TURNING RIGHT	TRAFFIC SIGNAL	
	V1 Southwest on Lacewood Dr. turned left onto	J /						
	Thomas Raddall Dr Pedestrian in marked crosswalk							
	proceeding Northeast across Thomas Raddall DRrs							
		Non-Fatal						
22 91204			LACEWOOD DR - THOMAS BADDALL DR	SOUTHWEST	NONE	TUDNING DIGUT	TRACEIC SIGNAL	View obstructed, glare or reflection
22-81394	7/5/2022 20:16 the pedestrian	Injury	LACEWOOD DR - THOMAS RADDALL DR	JOUINWEST	INOINE	TURNING RIGHT	INACTIC SIGNAL	view obstructed, glare of reflection
l		Non-Fatal	ATLANTIC ST - TOWER RD	COLUTI	NONE	CTDAICUT		
22 (0252	C/0/2022 17:02 1/1 struck podost-i i		A LI ANGLIL NI - ILIMVER RII	SOUTH	NONE	STRAIGHT	RA-4	
22-69252	6/9/2022 17:03 V1 struck pedestrian in a marked crosswalk.	Injury	ATEANTICST TOWERRD	300111				
	V1 struck a pedestrian in a crosswalk then fled	Non-Fatal						
22-69252 22-123745	V1 struck a pedestrian in a crosswalk then fled 10/6/2022 23:23 scene.	Non-Fatal Injury	BELL RD - TROLLOPE ST?	UNKNOWN	UNKNOWN	STRAIGHT	UNCONFIRMED	
	V1 struck a pedestrian in a crosswalk then fled 10/6/2022 23:23 scene.	Non-Fatal			UNKNOWN FAILING TO YIELD TO RIGHT OF WAY	STRAIGHT MERGING INTO TRAFFIC	UNCONFIRMED TRAFFIC SIGNAL	

		Pedestrian proceeding through crosswalk near Bell							
		St and and Trollope St when struck by V1. V1							
		stopped and asked if pedestrian was alright.	Non-Fatal						
22-63289	5/28/2022 1:22	Pedestrian replied in the affirmative and V1 left.	Injury	BELL RD - TROLLOPE ST	NORTH	UNKNOWN	STRAIGHT	UNCONFIRMED	
		Pedestrian Southbound on Waverly Rd was struck							
		by V1 as it turned South on Waverly from	Non-Fatal						
22-140804	11/16/2022 17:58	Mountbatten Ave.	Injury	MOUNTBATTEN AVE - WAVERLEY RD	SOUTH	UNKNOWN	TURNING RIGHT	STOP CONTROL	Limited visibility
		V1 stopped at Transit Stop 8497 to unload							
		passengers. One of the passengers lost their							
		balance after disembarking fell and their arm went	Non-Fatal						
22-130420	10/22/2022 22:47	underneath rear tire of V1.	Injury	WILLETT ST - WESTRIDGE DR	NORTH	NONE	STRAIGHT	TRANSIT STOP	
		V1 was making a left at an intersection, D1 did not							
		see a male walking across the sidewalk and struck	Non-Fatal						
22-115309	9/17/2022 15:31	him, minor scratches, no damage to V1	Injury	HAMMONDS PLAINS RD - WESTWOOD BLVD	UNKNOWN	FAILING TO YIELD TO RIGHT OF WAY	TURNING LEFT	TRAFFIC SIGNAL	
		V1 Southbound on Windsor St collided with	Non-Fatal						
22-156002	12/23/2022 18:27	Pedestrian in marked crosswalk	Injury	WINDSOR ST - WILLOW ST	SOUTH	NONE	STRAIGHT	RA-3	Limited visibility
		V1 at Red Light intersection of Akerley and							
		Windmill attempted to turn right onto Windmill Rd.							
		V1 struck a pedestrian proceeding with the "Walk	Non-Fatal						
22-128823	10/19/2022 7:05	Signal" activated.	Injury	AKERLEY BLVD - WINDMILL RD	NORTH	NONE	TURNING RIGHT	TRAFFIC SIGNAL	
		V1 a pedestrian in the crosswalk of Roulston and	Non-Fatal						
22-3705	1/10/2022 17:28	Windmill Rd	Injury	RALSTON AVE - WINDMILL RD	NORTH	NONE	TURNING LEFT	TRAFFIC SIGNAL	
		PEDESTRIAN CROSSING WOODLAND FROM MIC							
		MAC BLVD. V1 EXECUTED LEFT TURN FROM MIC							
		MAC BLVD ONTO WOODLAND AND STUCK THE	Non-Fatal						
22-142395	11/20/2022 17:41	PEDESTRIAN IN A MARKED CROSS WALK.	Injury	MICMAC BLVD - WOODLAND AVE	SOUTHWEST	NONE	TURNING LEFT	TRAFFIC SIGNAL	Limited visibility, glare or reflection
		V1 failed to stop at red light, speeding through							
		intersection and hitting pedestrian with passenger	Non-Fatal			DISOBEYING TRAFFIC CONTROL			
22-17541	2/11/2022 19:03	side mirror.	Injury	ALBRO LAKE RD - WYSE RD	WEST	DEVICE OR OFFICER	STRAIGHT	TRAFFIC SIGNAL	
		V1 Westbound on Thistle St toward Wyse Rd.							
		Pedestrian in marked crosswalk walking from one							
		side of Thistle to the other. Pedestrian was almost	Non-Fatal						
22-8872	1/22/2022 14:02	through crosswalk when they were struck by V1.	Injury	THISTLE ST - WYSE RD	WEST	NONE	STRAIGHT	RA-4	
		VEH 1 PULLING OUT INTO TRAFFIC, DID NOT SEE							
		PEDS WALKING ON HIS PASSENGER SIDE, BUMPED							
		PEDS, STOPPED PROVIDED INFO, CALLED FOR EHS,	Non-Fatal						
22-61142	5/23/2022 13:18	MINOR INJURIES	Injury	1015 HIGHWAY 7 -	WEST	NONE	TURNING RIGHT	SIDEWALK/ DRIVEWAY	
		V1 executing a left turn from Gordon Ave onto							
22-153759	12/17/2022 19:10	Main St struck a pedestrian in crosswalk on Main St.	No Injury	MAIN ST - GORDON AVE	EAST	NONE	TURNING LEFT	TRAFFIC SIGNAL	
		V1 exiting Driveway on Old Sambro Rd struck	Non-Fatal				STARTING IN		
22-50193	4/29/2022 14:42	pedestrian on sidewalk Westbound for Dentith Rd.	Injury	108 OLD SAMBRO RD - DRIVEWAY ACCESS	NORTH	UNKNOWN	TRAFFIC	SIDEWALK/ DRIVEWAY	
		Passenger claimed V1 rolled forward onto their							
		foot while they were outside the vehicle attempting	Non-Fatal		PARKED		STOPPED OR		
22-31520	3/18/2022 9:16	to secure a child in car seat.	Injury	124 ADELAIDE AVE -	VEHICLE	NONE	PARKED ILLEGALLY	ROADWAY	
		PEDESTRIAN PROCEEDING ACROSS IN MARKED							
		CROSSWALK AT ARMDALE ROUNDABOUT. V1							
		INBOUND ST MARGARETS BAY RD STRUCK							
22-124450	10/8/2022 15:08	PEDESTRIAN WHILE IN THE CROSWALK.	No Injury	1278 SOUTH PARK ST -				UNCONFIRMED	
			-						

	V1 was travelling Southwest on Highfield Park Dr							
	when V1 struck a pedestrian proceeding in a	Non-Fatal						
22-131938	10/26/2022 18:45 marked crosswalk.	Injury	14 HIGHFIELD PARK DR -	SOUTHWEST	NONE	STRAIGHT	RA-4	Limited visibility
	V1 parked on Westside of Birmingham St Subject a	, ,· ,			-		1.0.1	
	Transit Supervisor issued parking ticket to DRr of					STOPPED OR		
22-41327	4/9/2022 18:45 V1. as V1 moved it brushed against Subject.	No Injury	1540 BIRMINGHAM ST -	EAST	NONE	PARKED ILLEGALLY	Y ROADWAY	
	Pedestrian was in a working construction site							
	having an active LN drop in place. Pedestrian was							
	within the coned off area in the LN drop. V1							
	proceed to go through the construction area and							
	struck the pedestrian while it passed by. V1 did not	Non-Fatal			IMPROPER PASSING OR LANE			
22-84506	7/12/2022 16:15 stop.	Injury	168 HIGNEY AVE -	NORTHEAST		STRAIGHT	ROADWAY	
	V1 proceeding on Grafton St when a pedestrian				<u>'</u>	'	'	'
	walked into its path. V1 attempted to maneuver							
	around the pedestrian but the passenger side of							
	the car made contact with the pedestrian and							
	knocked them down. The vehicles wheels rolled	Non-Fatal						
22-35380	3/27/2022 0:57 over the pedestrian and then V1 fled the scene.	Injury	1743 GRAFTON ST -	NORTH	NONE	STRAIGHT	ROADWAY	
	V1 exited parking garage and turned left							
	Northbound onto Grafton St when it struck							
	pedestrian. V1 continued without stopping and	Non-Fatal						
22-108700	9/2/2022 23:41 turned right onto Carmichael St Eastbound.	Injury	1744 GRAFTON ST -	NORTH	UNKNOWN	STRAIGHT	ROADWAY	
		Non-Fatal						
22-9811	1/24/2022 18:19 V1 struck pedestrian in crosswalk	Injury	1785 BARRINGTON ST -	NORTH	INATTENTIVE	STRAIGHT	UNCONFIRMED	
	Truck drove by and its passenger side mirror struck	Non-Fatal			FAILING TO YIELD TO RIGHT OF WAY,			
22-123476	10/6/2022 10:42 pedestrians shoulder.	Injury	1900 OLD SAMBRO RD -	WEST	INATTENTIVE	STRAIGHT	ROADWAY	
	Eastbound Pedestrian proceeding in marked							
	crosswalk spanning four LNs. V1 struck pedestrians	Non-Fatal						
22-110276	9/6/2022 16:46 foot as they crossed centerline.	Injury	1903 BARRINGTON ST -	NORTH	FAILING TO YIELD TO RIGHT OF WAY	STRAIGHT	RA-5	
	Pedestrian Northbound on Upper Water St. V1	Non-Fatal						
22-132389	10/27/2022 18:29 exited the Parkade and struck the pedestrian.	Injury	1977 UPPER WATER ST - DRIVEWAY ACCESS	WEST	NONE	STRAIGHT	SIDEWALK/ DRIVEWAY	
	Pedestrian entered traffic outside of marked	Non-Fatal						
22-150238	12/9/2022 16:47 crosswalk and was struck by V1.	Injury	2044 GOTTINGEN ST -	NORTH	NONE	STRAIGHT	MID-BLOCK	
	V1 struck pedestrian walking into a commercial	Non-Fatal						
22-117658	9/23/2022 11:54 business.	Injury	210 CHAIN LAKE DR -	EAST	UNKNOWN	STRAIGHT	PRIVATE/ PARKING LOT	Non-ROW, to be removed from dataset
	Vehicle was making right hand turn out of the							
	parking lot of 210 Wyse rd, onto Wyse Rd, and							
	struck a pedestrian was was stepping off the curb,							
	running over his leg. Alcohol was determined to be				ABILITY IMPAIRED BY ALCOHOL,			
22-152328	12/14/2022 12:45 a factor in the accident.	Injury	210 WYSE RD - DRIVEWAY ACCESS	WEST	COMMUNICATION DEVICE	TURNING RIGHT	STOP CONTROL	
	V1 proceeding slowly toward intersection when		225 CHAIN LAKE DR. BRIVEWAY ACCESS	I INIONO I CO	NONE	CTD A I CLUT		
22-157339	12/16/2022 18:30 pedestrian ran out in front and was struck.	No Injury	225 CHAIN LAKE DR - DRIVEWAY ACCESS	UNKNOWN	NONE	STRAIGHT	UNCONFIRMED	
22 422 462	do los losses de la Paristia de la Maria della Maria de la Maria de la Maria della Maria d	Non-Fatal	2406 COTTINGEN ST	NODTHEAST	NONE	CTDAIGUT		
22-129462	10/20/2022 16:04 Pedestrian ran out into traffic and was struck by V1.	injury	2406 GOTTINGEN ST -	NORTHEAST	NUNE	STRAIGHT	UNCONFIRMED	
	V1 was pulling out of Northwood Manor heading	N						
22 00527	north on Gottingen St.P1 ran across the street in	Non-Fatal	2620 COTTINGEN CT	NODTU	NONE	TUDNING	AND DIOCK	
22-90537	7/25/2022 14:35 front of V1 causing an accident.	Injury	2630 GOTTINGEN ST -	NORTH	NONE	TURNING LEFT	MID-BLOCK	
	V1 was Northbound on Agricola St between Ontario							
22 20455	and Bloomfield when Pedestrian walked out into	Non-Fatal	2725 ACRICOLA CT	NODTU	NONE	CTDAICUT	AMB BLOCK	
22-28166	3/10/2022 10:58 traffic and was struck by V1.	Injury	2725 AGRICOLA ST -	NORTH	NONE	STRAIGHT	MID-BLOCK	

	VA touring left and of Willett Ct blinded by							
	V1 turning left out of Willett St was blinded by	Nan Fatal						
	headlights of oncoming vehicle then struck a	Non-Fatal	200 MILLETT CT. DRIVENAVA COFFC	N/FCT	NONE	TURNUNGLEET		
22-136401	11/5/2022 21:02 pedestrian in a crosswalk.	Injury	290 WILLETT ST - DRIVEWAY ACCESS	WEST	NONE	TURNING LEFT	UNCONFIRMED	
	1/1 driving Dodoctrian ran out into the road to cross							
	V1 driving. Pedestrian ran out into the road to cross							
22 425522	traffic without looking both ways. V1 struck	Non-Fatal	295 BEAVER BANK RD -	NORTH	NONE	STRAIGHT	LINCONFIDMED	
22-125523	10/11/2022 11:49 Pedestrian. Pedestrian at fault for j-walking. Pedestrian got out of vehicle during a traffic stop	Injury	293 BEAVER BAINK KD -	NORTH	NONE	STRAIGHT	UNCONFIRMED	
	for speeding and Vehicle 1 hit him. Pedestrian had							
	a small laceration on hand. Pedestrian declined	Non-Fatal						
22-148167	12/4/2022 15:11 EHS.	Injury	295 HIGHWAY 101 -	WEST	INATTENTIVE	STRAIGHT	ROADWAY	
22-146107	12/4/2022 13.11 Ens.	Non-Fatal	293 HIGHWAT 101 -	WEST	INATIENTIVE	STRAIGHT	ROADWAY	
22-71308	6/13/2022 21:25 v1 struck pedestrian	Injury	298 FLYING CLOUD DR -	NORTH	NA	TURNING LEFT	UNCONFIRMED	Limited visibility
22-71306	Pedestrian attempted to cross Robie St and didnt	ilijui y	298 I ETING CLOOD DIX -	NORTH	IVA	TORNING LET I	UNCONFINIVED	Littlited visibility
	see approaching V1. V1 attempted to stop but							
	lightly struck the pedestrians wheel chair which	Non-Fatal						
22-78337	6/29/2022 11:39 then fell over.	Injury	3157 ROBIE ST -	SOUTH	NONE	STRAIGHT	MID-BLOCK	
22 70337	Unknown V1 Westbound on Acadia St turned North		3137 110012 31	300111	HONE	3110 113111	WIID BEOCK	
	onto Pleasant St and struck a pedestrian in marked							
22-149839	12/8/2022 16:24 crosswalk.	Injury	325 PLEASANT ST -	WEST	UNKNOWN	TURNING RIGHT	LINCONFIRMED	
22 143033	2022-02-12 V1 was travelling north bound on Hwy	injury	32312273744131	WES1			ONCOM IMMED	
	2. A pedestrian entered the roadway with no							
	crosswalk present and no street lights and V1 struck	<						
	the pedestrian. V1 attempted to brake but could							
	not avoid collision. Pedestrian taken to hospital but	Non-Fatal						
22-18055	2/12/2022 23:46 released with no injuries.	Injury	3401 HIGHWAY 2 -	NORTH	NONE	STRAIGHT	ROADWAY	
	, , ,	, , ,					-	
	V1 NORTHBOUND WINDSOR ST. PEDESTRIAN							
	CROSSED STREET NOT IN A MARKED CROSSWALK.							
	V1 STRUCK PEDESTRIAN IN THE ROADWAY.	Non-Fatal						
22-52645	5/4/2022 21:44 VISIBILITY REDUSED AS IT DARK AT THE TIME.	Injury	3547 WINDSOR ST -	NORTH	NONE	STRAIGHT	MID-BLOCK	
	V1 Southbound Joseph Howe Dr when a pedestrian	Non-Fatal						
22-144602	11/25/2022 20:44 entered roadway in front of V1 and was struck.	Injury	3601 JOSEPH HOWE DR -	SOUTH	NONE	STRAIGHT	UNCONFIRMED	
	DRr parked vehicle in Driveway which is sloped. DRi	r						
	exited the vehicle when it began to roll backwards							
	down the Driveway. DRr attempted to stop the							
	vehicle and was dragged down the Driveway. The							
	vehicle went over the curb and trapped the DRr							
	under the vehicle and against hard-packed snow	Non-Fatal		PARKED		RUNAWAY OR		
22-8087	1/20/2022 14:38 bank.	Injury	41 SWAN CRES -	VEHICLE	NA	ROLLWAY VEHICLE	PRIVATE/ PARKING LOT	Potential to be removed from dataset
	Pedestrian attempted to cross the RD. V1 stopped,							
	V2 however didnt stop in time and struck V1	Non-Fatal				STOPPED IN		
22-144088	11/24/2022 14:46 causing V1 to strike the pedestrian.	Injury	456 WINDMILL RD -	UNKNOWN	NONE	TRAFFIC	RA-4	
	V1 was inbound on Herring Cove Rd. V1 did not see							
	the pedestrian who ran out into the road from	Non-Fatal						
22-40846	4/8/2022 15:14 behind a stopped vehicle. V1 struck the pedestrian.	Injury	532 HERRING COVE RD -	NORTH	NONE	STRAIGHT	MID-BLOCK	
	V1 proceeding in parking lot. At intersection of							
	parking lot and Peakview. V1 proceeded through							
	Stop Sign then and struck Pedestrians 1 and 2 in	Non-Fatal						
22-119655	9/27/2022 19:02 marked crosswalk.	Injury	55 PEAKVIEW WAY - DRIVEWAY ACCESS	EAST	FAILING TO YIELD TO RIGHT OF WAY	TURNING RIGHT	PRIVATE/ PARKING LOT	Non-ROW, to be removed from dataset

		V1 Westbound on Morris St when a pedestrian	Non-Fatal						
22-109437	9/4/2022 16:45	failed to yield to V1 and ran out in front of it.	Injury	5607 MORRIS ST -	WEST	NONE	STRAIGHT	MID-BLOCK	
22 105457	3/4/2022 10.43	Unknown V1 struck pedestrian proceeding in a	Non-Fatal	3007 (41011113 31		NONE	3110 113111	WIID BLOCK	
22-152033	12/13/2022 20:41	marked crosswalk.	Injury	5657 SPRING GARDEN RD -	UNKNOWN	UNKNOWN	STRAIGHT	UNCONFIRMED	
22 132033	12/13/2022 20.41	marked crosswark.	mjury	5057 STRING GAMBEN NO	OTTRICO VITE	onino viii	3110 110111	ONCOM MINIED	
		V1 Westbound on Main St in center lane when							
22-137647	11/8/2022 20:11	pedestrian entered roadway and was struck by V1.	Fatal	575 MAIN ST -	SOUTH	NONE	STRAIGHT	ROADWAY	
			Non-Fatal				STARTING IN		
22-80060	7/2/2022 18:15		Injury	5821 UNIVERSITY AVE -	NORTH	UNKNOWN	TRAFFIC	UNCONFIRMED	
			, ,						
		V1 struck pedestrian who proceeding across the ST.							
		Unknown if in crosswalk. Visibility very poor due to	Non-Fatal						
22-140792	11/16/2022 17:29	darkness and heavy rain at the time of accident.	Injury	5869 UNIVERSITY AVE -	EAST	UNKNOWN	STRAIGHT	MID-BLOCK	Limited visibility
		Pedestrian was crossing Robie St outside of							
		crosswalk. V1 was exiting parking lot making a left							
		turn onto Robie St. Pedestrian between cars was	Non-Fatal						
22-32532	3/20/2022 15:12	struck by V1 as it turned.	Injury	6020 YOUNG ST -	NORTHEAST	NONE	TURNING LEFT	UNCONFIRMED	
		Pedestrian not at a crosswalk ran into the side of V1	Non-Fatal						
22-82545	7/8/2022 11:37	proceeding between intersections.	Injury	6062 QUINPOOL RD -	EAST	NONE	STRAIGHT	MID-BLOCK	
		V1 travelling westbound on BROADWAY St. 2							
		pedestrians on toboggan slid onto RD from south							
		side of RD. Toboggan with pedestrians went under							
	- /- /	V1. V1 came to stop just prior to pedestrians sliding							
22-15287	2/6/2022 15:02	under V1.	Injury	63 BROADWAY ST -	WEST	NONE	STRAIGHT	ROADWAY	
		Pedestrian was struck in marked crosswalk by V2 V2	Non Fatal						
22-152430	12/14/2022 15:26	then left scene failing to provide information.	Injury	7004 MUMFORD RD -	UNKNOWN	UNKNOWN	STRAIGHT	PRIVATE/ PARKING LOT	Non-ROW. to be removed from dataset
22-132430	12/14/2022 13.20	V1 Northbound on Quinpool Rd in the right LN,	iiijui y	7004 MIGINII OND ND -	ONKNOWN	ONKNOWN	JINAIGITI	PRIVATE/ PARKING LOT	Non-Row, to be removed from dataset
		changed LNs to the left and failed to yield to							
		pedestrian in a marked crosswalk proceeding with	Non-Fatal			FAILING TO YIELD TO RIGHT OF WAY,			
22-92932	7/30/2022 19:56		Injury	7121 QUINPOOL RD -	SOUTH	INATTENTIVE	CHANGING LNS	RA-5	
22 32302	7,00,2022 23.30	Pedestrian proceeding Westbound on Chebucto	, ,	7.121 Q0 001	333111		0.0.00000000000000000000000000000000000	1.0.1.5	
		Rd., V1 Eastbound on Chebucto Rd executed a left							
		turn across Chebucto Rd and struck pedestrian in a	Non-Fatal						
22-150982	12/11/2022 12:19	marked crosswalk.	Injury	7156 CHEBUCTO RD -	EAST	NONE	TURNING LEFT	UNCONFIRMED	
		Pedestrian proceeding in crosswalk on Waverley Rd	Non-Fatal						
22-69664	6/10/2022 15:53	when they were struck by V1.	Injury	742 WAVERLEY RD -	SOUTH	FAILING TO YIELD TO RIGHT OF WAY	STRAIGHT	RA-4	
		Pedestrian entered the roadway perpendicular							
		while pushing shopping cart and was struck by V1							
		who had no time to stop. Non-life threatening	Non-Fatal						
22-143120	11/22/2022 12:46	injuries.	Injury	77 BEAVER BANK RD -	NORTH	NONE	STRAIGHT	MID-BLOCK	
		V1 was traveling East on Hwy 7 near 7868 Highway							
		7. The pedestrian was walking East on the side of							
		Highway 7 near 7868. There is no side walk in the							
		area. The passenger mirror of V1 struck the elbow							
		of the pedestrian. The pedestrian and V1 attended							
		the gas station at 7868. The pedestrian and a	Non Fetel						
22 24802	2/25/2022 45 45	family member confronted the DRr who refused to		7969 UICUMAY 7	EAST	UNKNOWN	CTDAIGUT	BO A DIMAY	
22-34803	3/23/2022 15:45	report incident to police.	Injury	7868 HIGHWAY 7 -	EAST	UNNINUWIN	STRAIGHT	ROADWAY	

		V1 travelling East on Cole Harbour Rd, Cole Harbour							
		in outermost right lane near civic # 908. Pedestrian							
		crossed Cole Harbour Rd walking South with a							
		group of as many as 8 teenagers. Pedestrian was							
		not at a crosswalk and not at an intersection. V1	Non-Fatal						
22-18019	2/12/2022 21:51	struck pedestrian with front of vehicle.	Injury	920 COLE HARBOUR RD -	EAST	NONE	STRAIGHT	MID-BLOCK	
		V1 stopped at crosswalk before pedestrian entered							
		then proceeded as pedestrian entered crosswalk.							
		V1 attempted to merge right into traffic and struck							
22-121509	10/1/2022 19:20	pedestrian	No Injury	936 BEDFORD HWY -	NORTH	NONE	TURNING RIGHT	UNCONFIRMED	

COLLISION						DIRECTION	CONTRIBUTING	VEHICLE	VEHICLE TRAFFIC		
REPORT #	DATE_TIME	COLLISION REPORT COMMENTS	INJURY2	ROAD_LOCATION_1	ROAD LOCATION 2	OF TRAVEL	1	MANOEUVRE	CONTROL2	BIKE FACILITY	NOTES
		V2 a cyclist Southbound on Wyse Rd. V1 proceeding in same direction									
		on Wyse. V1 turned right and crossed path of V2. V2 struck the								UNKNOWN STATUS OF BIKE	RT INTO DRIVEWAY, MOBILITY
22-114291	9/15/2022 10:34	passenger side of V1.	No Injury	217 WYSE RD		SOUTH	NONE	TURNING RIGHT	ROADWAY	FACILITY	SCOOTER
		V2 a cyclist inbound on Bedford Hwy. V1 pulled out of owners driveway									
22-132423	10/27/2022 19:33	and didnt see V1. V2 thought V1 had seen it proceeded and struck V1.	No Injury	788 BEDFORD HWY		EAST	NONE	TURNING RIGHT	ROADWAY	PAINTED BIKE LANE	RT FROM DRIVEWAY
									UNABLE TO		
22-52393	5/4/2022 11:40	V1 exiting parking lot collided with V2.	No Injury	565 LARRY UTECK BLVD		NORTH	NONE	STRAIGHT	CONFIRM	UNABLE TO CONFIRM	EXIT FROM DRIVEWAY
											EXIT FROM DRIVEWAY,
22-72227	6/15/2022 20:15	V1 reversing from driveway was struck by Southbound V2	No Injury	29 KENNEDY DR		SOUTH	NONE	REVERSING	ROADWAY	NO DEDICATED BIKE FACILITY	REVERSE
		V1 from the MacDonald Bridge making a left turn on to Wyse Rd with an									
		advance Green Arrow. V2 Cyclist Westbound on Nantucket in the bike									
22-79588		lane unable to stop due to lack of brakes and collision resulted.	, ,	WYSE RD	NANTUCKET AVE	WEST	NONE	TURNING LEFT	TRAFFIC SIGNAL	PROTECTED BIKE LANE	BIKE BRAKE MALFUNCTION
		V1 stopped to make a right hand turn. V1 started motion and was struck									CYCLIST TRAVELLING IN
		by an e-bike riding the wrong way against traffic. No injuries. Ped didnt		CA CIO III I E D.D.	EVECUENCE DD			TURNING DIGUT	STOP CONTROL	DAINITED DIVE LANG	WRONG DIRECTION
22-122575		provide any information.	No Injury	SACKVILLE DR	EXECUTIVE DR	SOUTH	UNKNOWN	TURNING RIGHT	ON MINOR	PAINTED BIKE LANE	E-BIKE
		V1 SOUTHBOUND ON SOUTH PARK ST INTENDING TO TURN ONTO									CYCLIST TRAVELLING IN
22-124809		SPRING GARDEN RD. V1 TURNED LEFT AND STRUCK V2 A CYCLIST PROCEEDING STRAIGHT THROUGH THE INTERSECTION.	No Injuny	SOUTH PARK ST	SPRING GARDEN RD	SOUTH	NONE	TURNING LEFT	TRAFFIC SIGNAL	PROTECTED BIKE LANE	OPPOSITE DIRECTION
22-124809		Bicycle 1 travelling Southbound on Kempt Rd., near entrance to parking	NO ITIJUTY	SOUTH PARK ST	SPRING GARDEN RD	300 IH	INOINE	TORINING LEFT	TRAFFIC SIGNAL	PROTECTED BIKE LAINE	OPPOSITE DIRECTION
		lot near 6061 Young St., Halifax NS was struck by Vehicle 1 travelling									
22-126822		Southbound on Kempt Rd.	No Injury	3125 KEMPT RD		SOUTH	UNKNOWN	STRAIGHT	ROADWAY	NO DEDICATED BIKE FACILITY	
22-120822		V1 SOUTHBOUND ON HOLLIS TURNING RIGHT INTO LOT. V2 A CYCLIST	140 Ilijuly	S125 KLIVII T KD		300111	OWKNOWN	STICALOTTI	NOADWAT	NO DEDICATED BIKE TACIETY	
		SOUTHBOUND IN BIKE LANE. V1 TURNED IN FRONT OF V2 AND V2									
22-131532		COLLIDED WITH PASSENGER SIDE OF V1.	No Injury	1724 HOLLIS ST		SOUTH	NONE	TURNING RIGHT	ROADWAY	PROTECTED BIKE LANE	RT INTO DRIVEWAY
		VEH 1 TRAVELLING NORTH ON BEAVER BANK RD. CYCLIST	, ,								
		TRAVELLING EAST DOWN A STEEP HILL ON TRINITY LANE, CROSSING									
		TRAFFIC ON BEAVER BANK RD. CYCLIST DID NOT STOP AT THE STOP									
		SIGN AND DROVE DIRECTLY INTO THE REAR DRIVERS SIDE OF VEH 1.									
		SIGNIFICANT DAMAGE TO VEH 1. CYCLIST WAS TRANSPORTED TO									CYCLIST RAN STOP SIGN FROM
22-31211	3/17/2022 16:14	HOSPITAL WITH MINOR INJURIES.	No Injury	BEAVER BANK RD	TRINITY LN	NORTH	NONE	STRAIGHT	UNCONTROLLED	NO DEDICATED BIKE FACILITY	SIDE STREET
		V2 cyclist Southeast on the North St Ramp to continue onto Barrington						NEGOTIATING A			
22-40638	4/8/2022 6:19	St was struck by V1.	No Injury	NORTH ST RAMP	BARRINGTON ST	SOUTHEAST	UNKNOWN	CURVE	ROADWAY	NO DEDICATED BIKE FACILITY	
22-62536	5/20/2022 17:00	V1 and V2 a cyclist collided in traffic	No Injury	BELL RD	AHERN AVE	NORTH	NONE	TURNING RIGHT	UNCONTROLLED	PAINTED BIKE LANE	
		V1 backing into traffic from driveway. V2 an electric scooter Westbound									
22-62556		on Sea King Dr was struck by V1.		4 SEA KING DR		NORTH	NONE	REVERSING	ROADWAY	NO DEDICATED BIKE FACILITY	ELECTRIC SCOOTER
		V1 Southeast on Hwy 111. V1 proceeded on Exit 7 Ramp Westbound on			Highway 111 SB on ramp,						
		Portland St. V1 struck V2 a cyclist when attempting to merge with			exit 7, on to Portlant			MERGING INTO			
22-84852	7/13/2022 11:00		No Injury	551 PORTLAND ST	Street.	WEST	NONE	TRAFFIC	YIELD CONTROL	NO DEDICATED BIKE FACILITY	
		V1 Southbound on Alderney Dr with V2 a cyclist travelling directly									CVCLICT TURNING DIGUT
22.0402		behind. V2 turned right into Alderney Landing and V2 struck the rear		OCUTEDI ONEVICE		COLUTIA	NONE	TURNING DIG::T	TD4 FFIG 6164:::	NO DEDICATED DIVE STORY	CYCLIST TURNING RIGHT
22-9183	1/23/2022 11:21	bumper of V1 and D1 was ejected.	No Injury	OCHTERLONEY ST	Alderney Dr	SOUTH	NONE	TURNING RIGHT	TRAFFIC SIGNAL	NO DEDICATED BIKE FACILITY	STRUCK VEH AHEAD
											CYCLIST POTENTIALLY
22-93213	7/21/2022 12:50	V1 struck V2 an E-Rika while turning right	No Injury	CHARLES ST	DAVISON ST	SOUTHWEST	NONE	TURNING RIGHT	LINCONTROLLER	NO DEDICATED BIKE FACILITY	TRAVELLING ON WRONG SIDE OF ROAD, E-BIKE
22-93213		V1 struck V2 an E-Bike while turning right. V2 A CYCLIST WESTBOUND ON CHEBUCTO RD CLOSE TO SHOULDER. V1	INO INJURY	CHARLES 31	DAVISUN ST	SOUTHWEST	INONE	TORNING RIGHT	ONCONTROLLED	INO DEDICATED BIKE FACILITY	OF NOAD, E-BIKE
		ALSO WESTBOUND ON CHEBUCTO RD NEAR CHEBUCTO AND CONOLLY	Non-Eatal								
22-142625		ST. V1 STRUCK V2 FROM THE REAR CAUSING V1 TO FALL.	Injury	CHEBUCTO RD	CONNOLLY ST	WEST	UNKNOWN	STRAIGHT	ROADWAY	NO DEDICATED BIKE FACILITY	
22-143025	11/23/2022 14:21	31. VI STRUCK VZ FRUIVI THE REAR CAUSING VI TO FALL.	iiijuiy	CHEBUCIOND	CONNUCLT 31	VVESI	OINKINOVVIV	JINAIGHI	NOADWAT	NO DEDICATED BIKE FACILITY	

				II.	I.				1		
		V1 legally parked and unoccupied on street. Cyclist was travelling									
		downhill east on Larry Uteck Blvd in the EB lane and attempted to stop									
		and ran into the parked vehicle at rear side corner damaging rear tail	Non-Fatal								
22-21335	2/21/2022 10:39	light and trunk lid.	Injury	54 LARRY UTECK BLVD	BEDFORD HWY	EAST	NOT APPLICABLE	PARKED LEGALLY	ROADWAY	NO DEDICATED BIKE FACILITY	CYCLIST HIT A PARKED VEHICLE
		V1 travelling outbound on Bedford Hwy entered bicycle lane and struck	Non-Fatal								
22-31650	3/18/2022 14:56	V2 causing injury.	Injury	1462 BEDFORD HWY		EAST	NONE	STRAIGHT	ROADWAY	NO DEDICATED BIKE FACILITY	
		V1 was parked on Quinpool Rd. V2 a cyclist Eastbound on Quinpool Rd.	Non-Fatal								
22-47206		Driver of V1 opened the door and V2 struck the open door.	Injury	6092 QUINPOOL RD		EAST	NONE	PARKED LEGALLY	ROADWAY	NO DEDICATED BIKE FACILITY	DOORING
22 47200		V1 Northbound entered Brunswick St from parking lot, struck V2 a	Non-Fatal	0032 Q0 0025		L 131		.,	STOP CONTROL	ite besiefties bitte i /teleii i	20010
22-80434		Northbound cyclist as V1 entered the bike lane.	Injury	BRUNSWICK ST	COGSWELL ST	NORTH	NONE	TURNING RIGHT	ON MINOR	PAINTED BIKE LANE	RT FROM DRIVEWAY
22 00434		V1 Eastbound on Spring Garden Rd. V2 a cyclist was directly behind V1.	injury	BROWSWICK ST	COGSWELLST	NORTH	NONE	TORRING MOTH	ON WINOK	I AINTED BIKE LAIVE	KI I KOWI BILIVEWAT
		, , , , , , , , , , , , , , , , , , , ,									CYCLICT DELIND VEHICLE
		V1 signaled right to pull over and V2 began to pass on the left hand side.						1541/110			CYCLIST BEHIND VEHICLE
		V1 then reentered the roadway and V2 collided with the back of V1. V1		5000 CDDING CADDEN DD				LEAVING	BOADWAY	NO DEDICATED DIVE FACILITY	SIGNALLING TO PULL OFF,
22-81073		then fled the scene	Injury	5980 SPRING GARDEN RD		EAST	UNKNOWN	ROADSIDE	ROADWAY	NO DEDICATED BIKE FACILITY	THEN REENTERED ROADWAY
		V1 AND V2 A CYCLIST BOTH SOUTHEAST IN THE WINDSOR ST									
		EXCHANGE WHEN THE TWO COLLIDED CAUSING SEVERE INJURY TO THE									
22-85243	7/14/2022 10:11		Injury	WINDSOR ST EXCHANGE		SOUTHEAST	NONE	STRAIGHT	TRAFFIC SIGNAL	NO DEDICATED BIKE FACILITY	
		Bicycle travelling SW on Highway 207. Came up on lip of roadway from									
		shoulder to cross but did not look. Went out into traffic. Oncoming SUV									
		slammed on break in attempt to avoid. Cyclist hit them. Went to QEII for	Non-Fatal								CYCLIST SWERVED INTO
22-86342	7/16/2022 13:09	assessment.	Injury	5009 HIGHWAY 207		SOUTHWEST	NONE	STRAIGHT	ROADWAY	NO DEDICATED BIKE FACILITY	TRAFFIC
		V2 a cyclist Northbound on Valleyfield Rd. V1 was parked legally on									
		Valleyfield Rd and unoccupied. V2 rear ended V1 denting the drivers	Non-Fatal								
22-88895	7/21/2022 22:29	side trunk.	Injury	48 VALLEYFIELD RD		NORTH	NOT APPLICABLE	PARKED LEGALLY	ROADWAY	NO DEDICATED BIKE FACILITY	CYCLIST HIT A PARKED VEHICLE
		V1 Southbound on Windsor St attempted to make a right turn onto									
		North St and crossed the the path of V2 a cyclist. V2 had been	Non-Fatal								
22-91104		proceeding in bike lane when it struck V1.	Injury	WINDSOR ST	NORTH ST	SOUTH	UNKNOWN	TURNING RIGHT	TRAFFIC SIGNAL	PAINTED BIKE LANE	
		V1 Northbound was stopped at a Red Light on South Park St. The light	, ,								
		turned Green and V1 turned left onto Sackville St. V2 a cyclist									
		Southbound on South Park St. V1 and V2 collided in the middle of the	Non-Fatal								CYCLIST TRAVELLING IN
22-108825	9/3/2022 8:34		Injury	SACKVILLE ST	SOUTH PARK ST	NORTH	NONE	TURNING LEFT	TRAFFIC SIGNAL	PROTECTED BIKE LANE	OPPOSITE DIRECTION
22 100023	3/3/2022 0.34	mersection.	injury	STORVILLE ST		NORTH	INOINE	I OMINING EEF 1	THE STORKE	THOTEGIES SINE BUVE	OTT OSTTE BIRECTION
		V2 was stopped on Kings Wharf PI in the right turning lane at the									
		intersection with Alderney Dr. V1 entered the road way right in front of	Non Fotol								
22 444450		, , ,		ALDERNEY DR	KINGC WILLARE DI	NORTHEACT	LINUANOVAAN	CTDAICHT	TRAFFIC SIGNAL	NO DEDICATED DIVE FACILITY	
22-111159		V2 as it was executing the turn onto Alderney Dr. V2 struck V1	Injury	ALDERNET DR	KINGS WHARF PL	NORTHEAST	UNKNOVIN	STRAIGHT	TRAFFIC SIGNAL	NO DEDICATED BIKE FACILITY	
22 444622		While V1 was exiting to Quinpool Rd when V2 a cyclist struck its front	Non-Fatal	4.0.4.0.4.5.0.1.1.0.4.0.0.1.T	OLUMBOOL DD EVIT	COLUTIA	NONE	NEGOTIATING A	DOLLADOLIT	NO DEDICATED DIVE FACILITY	
22-111633	9/9/2022 15:44	passenger side.	Injury	ARMDALE ROUNDABOUT	QUINPOOL RD EXII	SOUTH	NONE	CURVE	ROUNDABOUT	NO DEDICATED BIKE FACILITY	
	40/4/2022 := ==	No. 11 1 1 1 1 1 1 1 1 1 1 1 1 1 1 1 1 1	Non-Fatal	CACTIFICATION	ADMAGED ONLG COT			CTD A I CL : T	STOP CONTROL	NO DEDICATES THE TAX TO SEE	
22-121440	10/1/2022 15:50	V2 a cyclist was struck by V1 which had proceeded from a Stop Sign.	Injury	CASTLE HILL DR	ARMSTRONG CRT	SOUTHWEST	UNKNOWN	STRAIGHT	ON MINOR	NO DEDICATED BIKE FACILITY	
		V1 Southbound on Waverly Rd turned East onto Breeze Dr. As it turned									CYCLIST TRAVELLING IN
22-122949	10/5/2022 8:56	V1 collided with a V2 a tandem bicycle Northbound on Waverly Rd.	Injury	WAVERLEY RD	BREEZE DR	SOUTH	UNKNOWN	TURNING LEFT	UNCONTROLLED	PAINTED BIKE LANE	OPPOSITE DIRECTION
		V1 Eastbound on Coburg Rd approached the Robie St intersection. V1									
		then continued Westbound on Spring Garden Rd entered the	Non-Fatal								CYCLIST TRAVELLING IN
22-129542	10/20/2022 20:01	intersection to turn South onto Robie St and struck V2 a cyclist.	Injury	COBURG RD	ROBIE ST	WEST	NONE	TURNING LEFT	TRAFFIC SIGNAL	NO DEDICATED BIKE FACILITY	OPPOSITE DIRECTION
											CYCLIST ON SIDEWALK,
		V1 Eastbound on Chebucto Rd turned left into lot. V2 an E-bicycle also	Non-Fatal								TRAVELLING IN SAME
22-134778		Eastbound but on sidewalk. V2 struck V1.	Injury	7151 CHEBUCTO RD		EAST	NONE	TURNING LEFT	SIDEWALK	NO DEDICATED BIKE FACILITY	DIRECTION, E-BIKE
		V2 a cyclist struck from behind by V1 while waiting to turn left onto	Non-Fatal								
22-140823		Major St from Main St.		MAJOR ST	MAIN ST	EAST	UNKNOWN	STRAIGHT	TRAFFIC SIGNAL	NO DEDICATED BIKE FACILITY	STRUCK FROM BEHIND
		MV1 travelling NB on Beech st. struck cyclist as the cyclist was travelling	,,					5		The second secon	J
		· · · · · · · · · · · · · · · · · · ·	Non-Fatal								CYCLIST RAN STOP SIGN FROM
22 145407	11/28/2022 10:43			BEECH ST	OAK ST	NORTH	NONE	STRAIGHT	LINCONTROLLED	NO DEDICATED BIKE FACILITY	
22-14048/	11/20/2022 10.43	WAG SCIUCK BY IVIVI.	Injury	DEECH 31	OUK 21	NUNTH	INOINL	JINAIUIII	CINCOINTROLLED	NO DEDICATED BIKE PACILITY	SIDE STREET

		V1 travelling South bound on Windsor StreetCyclist travelling West									
			Non-Fatal								
22-15//68	12/29/2022 13:33		, ,	WINDSOR ST	WILLOW ST	SOUTH	NONE	STRAIGHT	UNCONTROLLED	NO DEDICATED BIKE FACILITY	CYCLIST FAIL TO YIELD
		V1 EAST BOUND ON CHEBUCTO RD AND TURNED LEFT. V2 WESTBOUND									
		DOWNHILL TOWARD THE ROTARY WAS PASSING THE INTERSECTION	Non Fotal								CVCLICT TRAVELLING IN
22 40240	2/12/2022 12:26	WHEN V1 ENTERED IT. V2 COLLIED WITH THE PASSENGER SIDE OF V1 AND FELL ONTO THE ROAD.	Non-Fatal	7111 CHEBUCTO RD	TA17 RD	EAST	NONE	TURNING LEFT	LINCONTROLLED	NO DEDICATED BIKE FACILITY	CYCLIST TRAVELLING IN
22-18218	2/13/2022 13:30	V2 cyclist Northbound on Novalea. V1 was travelling in the same	Injury	/III CHEBUCIU KD	IA17 KD	EAST	INOINE	TURINING LEFT	UNCONTROLLED	NO DEDICATED BIKE FACILITY	OPPOSITE DIRECTION
		,	Non-Fatal								
22-53881	5/7/2022 15:59	·	Injury	KENNY ST	NOVALEA DR	NORTH	UNKNOWN	TURNING RIGHT	UNCONTROLLED	NO DEDICATED BIKE FACILITY	
22 33001	3/1/2022 13.33	V1 Southbound on Macrae Ave toward Gaston Rd. V2 Westbound on	injury	KEININ SI	NOVALLADIN	NORTH	ONKNOWN	TORNING MOTH	ONCONTROLLED	NO DEDICATED BIKE FACILITY	
		Gaston Rd coming straight down the hill. V1 turned left onto Gaston Rd	Non-Fatal						STOP CONTROL		
22-59307	5/19/2022 10:24	and the two vehicles collided.		2 MACRAE AVE		SOUTH	NONE	TURNING LEFT	ON MINOR	NO DEDICATED BIKE FACILITY	
	-, -, -	V2 Southbound on Pleasant St. V1 Southbound merged from Newcastle						MERGING INTO			
22-67186	6/5/2022 10:08			PLEASANT ST	NEWCASTLE ST	SOUTH	NONE	TRAFFIC	YIELD CONTROL	NO DEDICATED BIKE FACILITY	
		V1 Northeast on Alderney Dr towards the intersection with King St. V2 a									
		cyclist Northeast on Alderney Dr. V1 attempted to turn right from									
		Alderney Dr. while V2 attempted to cross Kings Wharf Place down to a	Non-Fatal								
22-73498	6/18/2022 14:54	pathway that runs parallel with Alderney Dr. V1 and V2 collide.	Injury	ALDERNEY DR	KINGS WHARF PL	NORTHEAST	NONE	TURNING RIGHT	TRAFFIC SIGNAL	NO DEDICATED BIKE FACILITY	
	5/04/00004500		Non-Fatal								MOBILITY SCOOTER CROSSING
22-74842	6/21/2022 16:20	,	, ,	INVERNESS AVE	PURCELLS COVE RD	NORTHEAST	NONE	STRAIGHT	UNCONTROLLED	NO DEDICATED BIKE FACILITY	AT UNMARKED CROSSWALK
		V1 Westbound on South St while V2 a cyclist was Southbound on Oxford	Non-Fatal								
22-75824	6/23/2022 17:09	, , , , , , , , , , , , , , , , , , , ,	Injury	OXFORD ST	SOUTH ST	WEST	UNKNOWN	STRAIGHT	ALL-WAY STOP	NO DEDICATED BIKE FACILITY	
22-73624	0/23/2022 17.03		Non-Fatal	OXI OND 31	30011131	WEST	ONKNOWN	JINAIGITI	STOP CONTROL	NO DEDICATED BIRE FACILITY	
22-78709	6/30/2022 7:28	•		OAKWOOD AVE	VALLEYFIELD RD	SOUTHEAST	NONE	TURNING RIGHT	ON MINOR	NO DEDICATED BIKE FACILITY	
	3,00,20221.20	V2 a cyclist Northbound on the sidewalk of Dartmouth Rd entered the	,,								CYCLIST ON SIDEWALK,
		crosswalk at the intersection with Wardour St. V1 made a left turn onto	Non-Fatal								TRAVELLING IN OPPOSITE
22-84870	7/13/2022 11:49	Wardour St off of Dartmouth Rd and a collision resulted.	Injury	DARTMOUTH RD	WARDOUR ST	SOUTHWEST	NONE	TURNING LEFT	UNCONTROLLED	NO DEDICATED BIKE FACILITY	DIRECTION
		Veh 1 travelling S on Hwy 102 and too exit 4C to the Hwy 101. Once at									
		the top of the ramp Veh 1 began merging onto Hwy 101. Cyclist									
		travelling NW on Hwy 101 came upon the ramp from Hwy 101 and									
		began to move into that lane in order to get to the right hand lane. Veh									
		1 and the cyclist side swiped one another. Veh 1 showed damages to its									
		mirror and driverside rear door along with scrapes down the side.									
22 20 402	4/5/2022 44 45	,	Non-Fatal	111011111111111111111111111111111111111	HIGHWAY 101 WB EXIT 1K		NONE	MERGING INTO	WELD CONTROL	NO DEDUCATED DIVE FACILITY	CYCLIST ON HIGHWAY,
22-39483	4/5/2022 14:45	Cyclist taken to hospital by EHS for non threatening injuries.	Injury	HIGHWAY 101	OFF RAMP	NORTHWEST	NONE	TRAFFIC	YIELD CONTROL	NO DEDICATED BIKE FACILITY	PHYSICAL DISABILITY NOTED
		truck exiting off off highway 101 inbound off the ramp onto Margeson									
		drive, according to witnesses they did yield but did not see the bicyclist									
		coming around the roundabout and hit the bicycle with the left bumper.					FAILING TO YIELD				
22-109687	9/5/2022 9:28		No Injury	HIGHWAY 101	MARGESON DR	NORTH	RIGHT-OF-WAY	STRAIGHT	ROUNDABOUT	NO DEDICATED BIKE FACILITY	
		V1 was turning left onto Prince Albert Rd and struck V2 a cyclist					FAILING TO YIELD				LIMITED VISIBILITY, GLARE OR
22-138423	11/10/2022 18:14	,	No Injury	HAWTHORNE ST	PRINCE ALBERT RD	NORTH	RIGHT-OF-WAY	TURNING LEFT	TRAFFIC SIGNAL	NO DEDICATED BIKE FACILITY	· ·
		V1 made left turn out of parking lot into roadway, and V2 was travelling					IMPROPER				EXIT FROM DRIVEWAY, LEFT
22-17054	2/10/2022 20:57	straight. V1 struck V2 as it turned into roadway.	No Injury	5805 ALMON STREET		EAST	TURNING	TURNING LEFT	ROADWAY	NO DEDICATED BIKE FACILITY	TURN
		Vehicle driving on Windgate behind bicycle in middle of road. Vehicle									
		was passing the bicycle and bicycle turned into car causing damage.									
		Bicycle rider fled scene. SOT given to bicycle rider for failing to hand						OVERTAKING OR			CYCLIST GIVEN SOT FOR
22-80806	7/4/2022 16:44	signal.	No Injury	175 WINDGATE DR		EAST	NONE	PASSING ON LEFT	ROADWAY	NO DEDICATED BIKE FACILITY	FAILING TO HAND SIGNAL

		BICYCLIST TRAVELLING ON HERRING COVE ROAD TOWARD ROTARYV1									
		TRAVELLING ON HCR FROM ROTARYV1 ATTEMPTED TO TURN LEFT									
		ONTO PURCELLS COVE ROADBICYCLIST TRAVELLING STRAIGHT									
		COLLIDED WITH PASSENGER SIDE OF V1 WHILE V1 TURNINGV1 FAILED					IMPROPER				CYCLIST TRAVELLING IN
22-114032		TO YIELD TO CYCLIST	No Injury	HERRING COVE RD	PURCELLS COVE RD	NORTH	TURNING	TURNING LEFT	UNCONTROLLED	NO DEDICATED BIKE FACILITY	OPPOSITE DIRECTION
		V1 Eastbound on Main St. V1 turned right into parking lot causing V2 a					FAILING TO YIELD				CYCLIST TRAVELLING IN SAME
22-144011	11/24/2022 12:16	cyclist to strike V1. V1 failed to yield to V2 in the bicycle lane.	No Injury	MAIN ST	21 Woodlawn Rd	EAST	RIGHT-OF-WAY	TURNING RIGHT	UNCONTROLLED	PAINTED BIKE LANE	DIRECTION
		V1 struck V2 a cyclist when executing a right turn. V2 was proceeding in					FAILING TO YIELD				CYCLIST TRAVELLING IN SAME
22-151706	12/13/2022 8:55	bike lane at time of collision.	No Injury	WINDSOR ST	WILLOW ST	SOUTH	RIGHT-OF-WAY	TURNING RIGHT	UNCONTROLLED	PAINTED BIKE LANE	DIRECTION
		V1 WESTBOUND ON WAVERLY AND TURNING INTO PARKING LOT. V2									
		WESTBOUND ON WAVERLY. V1 CHECKED MIRROR BUT DIDNT SEE V2.									
		V1 THEN SIGNALED AND TURNED. V2 THE FRONT PASSENGER SIDE									
22-33312	3/22/2022 13:16	DOOR OF V1.	No Injury	WAVERLEY RD	MONTEBELLO DR	WEST	NONE	TURNING RIGHT	UNCONTROLLED	PAINTED BIKE LANE	
		V1 stopped waiting for V2 a cyclist to pass. V2 moved to left side of the						STOPPED IN			
22-97437	8/8/2022 16:10	V1 then struck its drivers side mirror.	No Injury	ALMON ST	ROBIE ST	UNKNOWN	NONE	TRAFFIC	ROADWAY	NO DEDICATED BIKE FACILITY	
		V1 was turning right travelling west and collided with a bicycle travelling					FAILING TO YIELD				CYCLIST TRAVELLING ON
22-98084	8/11/2022 10:16	east on the sidewalk/crosswalk	No Injury	BRUNSWICK ST	SPRING GARDEN RD	SOUTHWEST	RIGHT-OF-WAY	TURNING RIGHT	TRAFFIC SIGNAL	NO DEDICATED BIKE FACILITY	SIDEWALK/CROSSWALK
		V1 exiting parking lot executed a right turn onto Wyse Rd Northbound									
		and struck V2 an electric scooter proceeding Southbound in the bike	Non-Fatal				FAILING TO YIELD		STOP CONTROL		E-SCOOTER TRAVELLING IN
22-114498	9/15/2022 18:43	lane next to Wyse Rd.	Injury	210 WYSE RD		WEST	RIGHT-OF-WAY	TURNING RIGHT	ON MINOR	PROTECTED BIKE LANE	OPPOSITE DIRECTION
		V1 turned right into parking lot and struck V2 a cyclist proceeding along	Non-Fatal				FOLLOWING TOO				
22-133148	10/29/2022 11:13	Bedford Hwy.	Injury	1111 BEDFORD HWY		UNKNOWN	CLOSE	TURNING RIGHT	UNCONTROLLED	PAINTED BIKE LANE	RT INTO DRIVEWAY
		·	,				DISOBEYING				
			Non-Fatal				TRAFFIC CONTROL				CYCLIST RIDING IN
22-144012	11/24/2022 12:20	V1 proceeded through a marked crosswalk and struck V2 a cyclist.	Injury	ROBIE ST	WELSFORD ST	NORTH	DEVICE	STRAIGHT	RA-5	NO DEDICATED BIKE FACILITY	PEDESTRIAN CROSSWALK
		,	, ,				IMPROPER				
		V1 as proceeding along Herring Cove Rd V2 a cyclist was travelling in the	Non-Fatal				PASSING OR LANE				
22-61870	5/24/2022 15:00	same direction V1 turned right onto Osborne St and struck V2.	Injury	HERRING COVE RD	OSBORNE ST	SOUTH	CHANGES	TURNING RIGHT	UNCONTROLLED	NO DEDICATED BIKE FACILITY	
	, ,	V1 Southwest on Sylvia Dr stopped at Stop Sign intending to turn left	, ,								
		onto Herring Cove Rd. V2 a cyclist Northbound on Herring Cove Rd									
		approaching intersection with Sylvia. V1 proceeded into intersection	Non-Fatal				FAILING TO YIELD		STOP CONTROL		
22-102794	8/21/2022 20:13		Injury	SYLVIA AVE	HERRING COVE RD	SOUTHWEST	RIGHT-OF-WAY	TURNING LEFT	ON MINOR	PAINTED BIKE LANE	
			Non-Fatal						STOP CONTROL		
22-113008	9/12/2022 16:16	v1 pulling out and turning right hit bike travelling on sidewalk.	Injury	447 SACKVILLE DR		SOUTH	NONE	TURNING RIGHT	ON MINOR	CYCLIST ON SIDEWALK	
	, ,	V1 Northbond on Burnside Dr in curb lane. V1 approached the	, ,								
		intersection with Commodore Dr as Light was Green. As V1 entered the									
		intersection Light turned Yellow. V2 Southbound on Burnside Dr									
		executed left turn in front of V1 and collision resulted. As a result of the									
		impact, V2 swung around and collided with V3 and V4 a cyclist. V3 was									
		stopped at a Red Light on Commodore Dr at Burnside Dr. V4 was in	Non-Fatal								CYCLIST HIT AS A RESULT OF
22-125418	10/11/2022 8:19	• • • • • • • • • • • • • • • • • • • •	Injury	BURNSIDE DR	COMMODORE DR	NORTH	NONE	STRAIGHT	TRAFFIC SIGNAL	NO DEDICATED BIKE FACILITY	ANOTHER COLLISION
	, , ===================================		Non-Fatal				FAILING TO YIELD		STOP CONTROL		
22-146797	12/1/2022 9:07	struck V2 a cyclist Southbound on Robie St	Injury	ROBIE ST	CHARLES ST	SOUTH	RIGHT-OF-WAY	TURNING RIGHT	ON MINOR	NO DEDICATED BIKE FACILITY	
	, , ,=====	V1 crossed in front of cyclist while making a right turn onto another	Non-Fatal			1	IMPROPER				
22-44646	4/17/2022 14:20	street. V2 cyclist was in designated bike lane and collision resulted.	Injury	WYSE RD	PELZANT ST	WEST	TURNING	TURNING RIGHT	UNCONTROLLED	PROTECTED BIKE LANE	
		, ,	Non-Fatal				FAILING TO YIELD		STOP CONTROL		
22-52754	5/5/2022 8:21		Injury	WILLETT ST	RUFUS AVE	SOUTH	RIGHT-OF-WAY	TURNING RIGHT	ON MINOR	NO DEDICATED BIKE FACILITY	
22 32,3 4	-, -,	V2 proceeding straight through an intersection struck V1 that was	Non-Fatal				FAILING TO YIELD				
22-65358	5/31/2022 14:30	turning left in an intersection.	Injury	ROBIE ST	COBURG RD	WEST	RIGHT-OF-WAY	TURNING LEFT	TRAFFIC SIGNAL	NO DEDICATED BIKE FACILITY	
	. ,	•	, ,							10.2.1	STRAIGHT FROM DRIVEWAY
		V1 crossing roadway in a northbound direction from one driveway to	Non-Fatal	4999 ST MARGARETS BAY			FAILING TO YIELD		STOP CONTROL		TO DRIVEWAY, GLARE OR
22-75675	6/23/2022 12:14	another. Cyclist was travelling westbound on road. V1 struck cyclist.	Injury	RD		NORTH	RIGHT-OF-WAY	STRAIGHT	ON MINOR	NO DEDICATED BIKE FACILITY	REFLECTION
				1	*	-		1		The state of the s	-

		V1 a cyclist proceeding down Purcells Cove Rd towards the Armdale									
		Roundabout collided with V2 at the intersection of Purcells Cove Rd and									
		Reserve Rd. V2 on Purcells Cove Rd travelling away from the									
		Roundabout making had executed a left turn onto Reserve Rd when	Non-Fatal								
22-86232	7/16/2022 8:24	collision occurred.	Injury	1275 PURCELLS COVE RD	Reserve Road. Halifax, NS	EAST	NONE	TURNING LEFT	UNCONTROLLED	NO DEDICATED BIKE FACILITY	
		V1 at intersection of Gary Martin Drive and Broad St stopped at Stop									
		Sign. V1 then proceeded to execute a left hand turn onto Broad St									
		striking V2 a cyclist turning left from Broad Street onto Gary Martin	Non-Fatal				IMPROPER		STOP CONTROL		CYCLIST TURNING LEFT FROM
22-88302	7/20/2022 17:24	Drive.	Injury	BROAD ST	GARY MARTIN DR	WEST	TURNING	TURNING LEFT	ON MINOR	NO DEDICATED BIKE FACILITY	OPPOSITE DIRECTION
		V2 a scooter proceeding along roadway then turned left from Lacewood									
22-141526	11/18/2022 16:06	Dr onto Parkland Dr. V1 Westbound struck V2.	No Injury	LACEWOOD DR	PARKLAND DR	WEST	NONE	STRAIGHT	TRAFFIC SIGNAL	NO DEDICATED BIKE FACILITY	SCOOTER ON ROADWAY
		V1 stopped at Stop Sign on Larch St intending to turn right onto Coburg									
		Rd. V2 a cyclist turning left onto Coburg from Henry St. V1 struck V2	Non-Fatal						STOP CONTROL		
22-108436	9/2/2022 13:35	which had proceeded into V1s blind spot.	Injury	COBURG RD	LARCH ST	NORTH	NONE	TURNING RIGHT	ON MINOR	NO DEDICATED BIKE FACILITY	
		V2 a cyclist Westbound on Quinpool Rd entered intersection with a									
		Green Light. V2 turned right from Armview Ave onto Quinpool Rd and	Non-Fatal						STOP CONTROL		
22-81284	6/29/2022 7:45	struck V1.	Injury	QUINPOOL RD	ARMVIEW AVE	EAST	NONE	TURNING RIGHT	ON MINOR	NO DEDICATED BIKE FACILITY	



Halifax Regional Police Response: Traffic Committee

Submission Date:	February 13, 2023

DESCRIPTION

This briefing note will summarize Halifax Regional Police's (HRP) Traffic enforcement efforts in the following emphasis areas outlined by Halifax Regional Municipality's (HRM) Strategic Road Safety Framework: speeding, stunt driving, aggressive driving, distracted driving, impaired driving, pedestrian related, bicycle related, and younger demographic.

Methodology

Except for the Impaired driving section, all emphasis areas outline number of summary offence tickets issued by HRP throughout HRM between 2018-2022. The impaired driving section outlines all investigations into impaired driving that has occurred.

*Please note that in the Impaired driving section UCR 9235 and 9237 differ from the RCMP proposed stats.

RESPONSE

HRP has conducted several efforts to curb dangerous driving habits within the municipality. Speeding is a key target area for enforcement efforts with 1763 SOTs issued in 2022 and an average of 2469 SOTs issued per year. Stunting has seen the largest increase in SOTs issued with a 114% increase (21 SOTS-2018 to 45 SOTS-2022). There has also been 78% increase in impaired driving investigations opened (414 GO investigations-2018 to 737 GOs-2022).



Summary table of Traffic Enforcement Efforts in HRM's Emphasis Areas

	2018	2019	2020	2021	2022	TOTAL	5 Year Average
Speeding	2904	3174	2241	2261	1763	12343	2468.6
Stunting	21	26	67	80	45	239	47.8
Distracted Driving	666	954	497	531	484	3132	626.4
Impaired Driving	414	886	633	565	737	3235	647
Pedestrian Related	105	84	57	64	53	363	72.6
Bicycle Related	5	5	0	3	3	16	3.2
Intersection	2795	1966	863	713	752	7089	1417.8
Young Demographic	30	33	14	21	14	112	22.4
Aggressive Driving ¹	209	175	125	135	142	786	157.2

¹ Aggressive Driving excludes speeding and stunting figures to avoid double counting

Enforcement Efforts by SOT/GO investigation

		2018	2019	2020	2021	2022
Speeding		2904	3174	2241	2261	1763
	Speeding 106A(A)- going over posted					
	speed limit by 1-15km/hr	1174	1282	1044	1169	1038
	Speeding 106A(B)-going over posted					
	speed limit by 16-30km/hr	1498	1666	944	803	513
	Speeding 106A(C)-going over posted					
	speed limit by 31 or more km/hr	232	226	253	289	212
Stunting		21	26	67	80	45
	Stunting- 163(1)	21	26	67	80	45
Aggressive		209	175	125	135	142
Driving						
	Careless or Imprudent Driving - 100(2)	39	31	21	24	30
	Passing School Bus exhibiting flashing red lights- 103(3)	33	32	30	29	40
	Driving too fast for conditions- 101	8	2	5	4	3
	Improper Passing- 114, 115, 116	3	2	0	3	0
	Following too closely- 117(1)	62	36	34	27	33
	Failing to yield to highway traffic when entering highway- 123(1)	62	70	34	47	36
	Failing to stop at railway crossing- 132(1)	0	0	0	0	0
	Driving on sidewalk other than driveway- 164(1)	2	2	1	1	0
Distracted Driving		666	954	497	531	484
	Using Hand-Held telephone or text messaging on commun. Device while operating vehicle or electric scooter on rdwy-100D(1)	666	954	497	531	484
				<u> </u>	<u> </u>	

		2018	2019	2020	2021	2022
Impaired Driving		414	886	633	565	737
	Impaired operation of vehicle- 9230[0]	359	425	257	208	285
	Impair op of motor vehicle drugs- 9235	37	23	28	20	26
	operation while impaired unsp 9237	18	423	290	276	326
	Impaired operation with suspension-7000[7]	0	0	36	42	61
	Impaired operation with suspension- 7000[15]	0	0	1	1	7
	Refusal- 9260[0]	0	14	17	16	29
	Refusal- 9263[0]	0	1	4	2	3
Pedestrian Related		105	84	57	64	53
	Failing to yield to pedestrian in crosswalk- 125(1)(A)	102	82	54	60	51
	Failing to yield to pedestrian in crosswalk- 125(1)(B)	3	2	3	4	2
Bicycle Related		5	5	0	3	3
	Operating vehicle in bike lane- 131A	1	1	0	2	2
	Parking in bike lane- 143(2)	1	0	0	1	0
	Passing bike with insufficient space or less than 1 metre between vehicle and cyclist- 171B(1)	3	4	0	0	1
Intersection Related		2795	1966	863	713	752
	Failing to obey traffic sign or signal- 83(2)	1588	1350	550	338	465
	Failing to stop at a red light- 93(2)(e)	0	0	0	1	0
	Fail to obey traffic control person- 107(B)	0	0	0	0	0
	Failing to obey sign prohibiting turns- 120(4)	625	122	94	105	59
	Failing to yield to vehicle already in intersection- 122(1)	91	88	52	69	58

		2018	2019	2020	2021	2022
	Failing to yield to vehicle already in intersection when making left turn- 122(3)	103	106	70	78	54
	Failing to stop at a stop sign- 133(1)	383	295	96	119	114
	Fail to obey yield sign- 134(3)	5	5	1	3	2
Young Demographic		30	33	14	21	14
	Passenger under 16 not wearing seatbelt- 175(3)	18	22	7	16	12
	Passenger 16 or older not wearing seatbelt- 175(4)	12	11	7	5	2

Halifax District RCMP Response: Traffic Committee

Submission Date: February 14, 2023

Description

This report includes statistics from the HRM Police Records Management System (Versadex and Summary Offence Tickets) and are for Halifax District RCMP jurisdiction only. The statistics are for General Occurrence files (using the Uniform Crime Reporting Codes UCR) and do not include Calls for service in the CAD where offences were deemed unfounded or no one was located, and an offence cannot be determined (i.e. call of an impaired driver and no driver or vehicle located).

The below summarizes RCMP efforts in road safety and highlights areas determined by Halifax Regional Municipality's (HRM) Strategic Road Safety Framework. This framework includes speeding, stunting/driving, aggressive driving, distracted driving, impaired driving, pedestrian related, bicycle related, and younger demographic.

Methodology

Except for the Impaired driving section, all emphasis areas outline number of summary offence tickets issued by RCMP throughout HRM between 2018-2022. The impaired driving section outlines actual investigations into impaired driving that were deemed founded.

Halifax District RCMP Response

Halifax District RCMP continue to focus efforts on curbing traffic related offences within the jurisdiction. A comparison of 2021 to 2022 presents an increase in tickets issued for speeding (4%), stunting (26%), distracted driving (103%) and youth demographic (33%) categories. A slight decrease in pedestrian related and aggressive driving categories accounts for a drop of only 8 and 4 tickets respectively. Halifax District RCMP reported a total of 608 impaired driving investigations in 2022 which accounted for 40% of the RCMP provincial total.







Summary Table of Traffic Enforcement Efforts in Halifax District's Emphasis Areas

	2018	2019	2020	2021	2022	2021 - 2022 % Change
Speeding	4420	2715	1461	1675	1745	4%
Stunting	35	23	57	62	78	26%
Distracted Driving	357	726	283	172	349	103%
Impaired Driving	399	438	554	465	570	23%
Pedestrian Related	8	6	4	11	3	-73%
Bicycle Related	0	2	0	0	0	0%
Intersection	1116	737	531	1103	843	-24%
Young Demographic	191	53	18	3	4	33%
Aggressive Driving	73	98	108	105	101	-4%

^{*}Aggressive Driving excludes speeding and Stunting Stats to Avoid Double Counting





Halifax District RCMP Enforcement Efforts by SOT/GO Investigation

		2018	2019	2020	2021	2022
Speeding		4420	2715	1461	1675	1745
	Speeding 106A(A)- going over posted speed limit by 1-15km/hr	3049	2118	935	1143	1259
	Speeding 106A(B)-going over posted speed limit by 16-30km/hr	1144	422	322	332	337
	Speeding 106A(C)-going over posted speed limit by 31 or more km/hr	227	175	204	200	149
Stunting		35	23	57	62	78
	Stunting- 163(1)	35	23	57	62	78
Aggressive Driving		73 98 108 10			105	101
	Careless or Imprudent Driving - 100(2)	15	21	33	27	16
	Passing School Bus exhibiting flashing red lights- 103(3)	5	5	3	9	6
	Driving too fast for conditions- 101	2	5	5	5	6
	Improper Passing- 114, 115, 116	31	35	53	22	40
	Following too closely- 117(1)	10	23	8	27	29
	Failing to yield to highway traffic when entering highway- 123(1)	9	8	6	14	4
	Failing to stop at railway crossing- 132(1)	0	0	0	0	0
	Driving on sidewalk other than driveway- 164(1)	1	1	0	1	0
Distracted Driving		357	726	283	172	349
	Using Hand-Held telephone or text messaging on commun. Device while operating vehicle or electric scooter on rdwy-100D(1)	357	726	283	172	349





Impaired Driving		399	438	554	465	570
	Impaired operation of vehicle- 9230[0]	283	246	280	244	248
	Impair op of motor vehicle drugs- 9235	9	17	18	8	18
	operation while impaired unsp 9237	0	21	39	33	39
	Impaired operation with suspension-7000[7]	96	138	197	157	233
	Impaired operation with suspension- 7000[15]	11	16	17	15	23
	Refusal- 9260[0]	0	0	3	8	9
	Refusal- 9263[0]	0	0	0	0	0
Pedestrian Related		8	6	4	11	3
	Failing to yield to pedestrian in crosswalk- 125(1)(A)	8	6	4	11	3
	Failing to yield to pedestrian in crosswalk- 125(1)(B)	0	0	0	0	0
Bicycle Related		0	2	0	0	0
	Operating vehicle in bike lane- 131A	0	0	0	0	0
	Parking in bike lane- 143(2)	0	0	0	0	0
	Passing bike with insufficient space or less than 1 metre between vehicle and cyclist- 171B(1)	0	2	0	0	0
Intersection Related		1116	737	531	1103	843
	Failing to obey traffic sign or signal-83(2)	955	605	444	971	670
	Failing to stop at a red light- 93(2)(e)	61	58	27	45	47
	Fail to obey traffic control person- 107B	1	1	1	2	1
	Failing to obey sign prohibiting turns- 120(4)	3	1	1	4	3
	Failing to yield to vehicle already in intersection- 122(1)	4 5		7	9	7
	Failing to yield to vehicle already in intersection when making left turn- 122(3)	9	8	14	4	18
	Failing to stop at a stop sign- 133(1)	82	58	36	66	97
	Fail to obey yield sign- 134(3)	1	1	1	2	0
Young Demographic		191	53	18	3	4
	Passenger under 16 not wearing seatbelt- 175(3)	21	10	0	2	1
	Passenger 16 or older not wearing seatbelt- 175(4)	170	43	18	1	3

^{*}Impaired Driving Excludes Unfounded Files and is Reported Based on 1st Line of Scoring to Remove the Possibility of Double Counting







#	INTERSECTIONS	2018 F+I	2019 F+I	2020 F+I	2021 F+I	2022 F+I	TOTAL F+I	COMMENTS
1	BURNSIDE DR - WRIGHT AVE	3	4	2	3	1	13	
2	BAYERS RD - CONNAUGHT AVE	4	2	2	3	2	13	
3	ALBRO LAKE RD - VICTORIA RD	1	4	4	3	0	12	
4	BAYERS RD - JOSEPH HOWE DR	4	2	2	3	1	12	
5	MUMFORD RD - HFX SHOPPING CTR	4	2	2	1	2	11	Further review is required to determine which collisions occurred within the intersection vs. within private roads/ transit terminal. LPI was installed in 2018.
6	BURNSIDE DR - COMMODORE DR	4	2	2	0	3	11	
7	BEDFORD HIGHWAY - HAMMONDS PLAINS RD	1	2	2	3	1	9	
8	PORTLAND ST - SPRING AVE	2	2	3	2	0	9	Minor traffic signal modifications planned for 2023.
9	DUTCH VILLAGE RD (N) - JOSEPH HOWE DR	1	4	1	2	1	9	
10	CHEBUCTO RD - CONNAUGHT AVE	1	0	5	0	2	8	

Notes:

⁻ Collision data which was categorized as an intersection collision was used to determine the frequency of fatal + injury collisions. Collisions that were categorized as non-intersection collisions were not included in this review. The intersection vs non-intersection collision category is included in the collision report prepared by police.

⁻ Due to the quality and limitations of data reported by Police and the database analysis tools available, note that some small variations may occur in future reporting.