

P.O. Box 1749 Halifax, Nova Scotia B3J 3A5 Canada

Item No. 14.1.4

Halifax Regional Council

August 1, 2017

TO: Mayor Savage and Members of Halifax Regional Council

SUBMITTED BY: Original Signed

Dave Reage, A/Chief Administrative Officer

**DATE:** June 2, 2017

SUBJECT: Case CA0113: Proposed Amendments to Administrative Order 29,

Respecting HRM Civic Addressing Policies - Street Naming from April 1

2017 - May 31, 2017

#### **ORIGIN**

Street naming and renaming requests submitted through new subdivision applications, development permits, and correction exercises from April 1, 2017 to May 31, 2017.

#### **LEGISLATIVE AUTHORITY**

Halifax Regional Municipality Charter, s.323 "The Council may... (c): by policy, name or rename any street or private road;"

By-law C-300, Respecting Civic Addressing

Administrative Order #29, Respecting HRM Civic Addressing Policies

#### RECOMMENDATION

It is recommended that Halifax Regional Council adopt the proposed amendments to Administrative Order 29 Respecting HRM Civic Addressing Policies as set out in Attachment A of this report in order to approve:

- 1. the naming of four new private lanes as identified in Attachment B and Maps 1-3 and;
- 2. the naming of one water access island as identified in Attachment B and Map 4.

#### **BACKGROUND**

The Halifax Regional Municipality Charter allows Regional Council to name and rename any street or private lane by policy. In accordance with the HRM Charter, Council has adopted Administrative Order 29, Respecting HRM Civic Addressing Policies and By-law C-300, Respecting Civic Addressing. Regional Council officially approves all new street names for public streets and private lanes.

#### Civic Addressing Policy and By-Law

The Civic Addressing By-Law (C-300) requires that all names must be approved in accordance with the Civic Addressing Policy. Schedule A of the Policy contains the guidelines that must be followed for all new street or lane names (see Attachment C). Names are required for those streets or lanes which are submitted through:

- a) the subdivision process for new public street and new private lane and;
- b) the application process for existing un-named private lanes.

The Civic Addressing By-law defines a private lane as any street, road or travel way which serves three or more structures or facilities and is not owned by Halifax Regional Municipality or the Province of Nova Scotia. Therefore, all private lanes providing access to three or more structures or facilities must be named.

The Civic Addressing Policies (AO-29) state that where access to a property is by water only, the street name shall be deemed to be the name of the island or waterbody as listed in the Nova Scotia Gazetteer.

#### **DISCUSSION**

The following lists of street names have been reviewed in keeping with HRM's Civic Addressing Policies and By-law and staff advises that all the proposed names are consistent with the Policies and By-law. Attachment B provides a more detailed discussion on each recommendation, including an evaluation of the names in relation to the Policies and By-law. Therefore, it is recommended that Regional Council approve all names, as contained in Attachment A.

#### **Proposed Street Namings**

#### 1. Private Lane Naming

Proposed Name	Community	Origin	Мар	Rationale For Naming
Farringdon Way	Bedford	Created through subdivision 19764	1	Lane will services at least 3 structures or facilities
Merion Court	Hammonds	Created through	2	Lane will services at least 3
monon count	Plains	subdivision 15158		structures or facilities
Lumpkin Road	Halifax	Mount St Vincent University Corrections Exercise	3	Lane services 3 structures
Residence Walk	Halifax	Mount St Vincent University Corrections Exercise	3	Lane services 5 structures

#### 2. Water Access Naming

<b>Proposed Name</b>	Community	Origin	Мар	Admin Order Criteria
Powers Island Water Access	Sambro	Created through Subdivision #21039	4	Where access to a property is by water only, the street name shall be deemed to be the name of the island or waterbody as listed in the Nova Scotia Gazetteer

#### FINANCIAL IMPLICATIONS

The costs associated with the Administration of the HRM's Civic Addressing By-law and Administrative Order can be accommodated within the 2017-2018 operating budget for C420 Land-Use and Subdivision.

#### **RISK CONSIDERATION**

There are no significant risks associated with the recommendations contained within this report.

#### **COMMUNITY ENGAGEMENT**

The community engagement process is consistent with the intent of the HRM Community Engagement Strategy. The level of community engagement was notification and/or consultation with affected property owners in accordance with the HRM Civic Addressing By-law [Section 4(2)]. As per the standard consultation process all relevant property owners and tenants were notified and/or consulted by letter.

#### **ENVIRONMENTAL IMPLICATIONS**

No environmental implications were identified.

#### **ALTERNATIVE**

1. Regional Council may choose not to approve some or all of the street namings and renamings as contained in Attachment A. This alternative is not recommended as these street names meet the street naming criteria set out in HRM's Civic Addressing Policies (Administrative Order 29).

#### **ATTACHMENTS**

Map 1: Farringdon Way, Bedford

Map 2: Merion Court, Hammonds Plains

Map 3: Lumpkin Road and Residence Walk, Halifax

Map 4: Powers Island Water Access, Sambro Attachment A: Amending Administrative Order #29 Attachment B: Project Details of Proposed Naming

Attachment C: Administrative Order #29 Schedule A - Street Naming Guidelines

A copy of this report can be obtained online at halifax.ca or by contacting the Office of the Municipal Clerk at 902.490.4210.

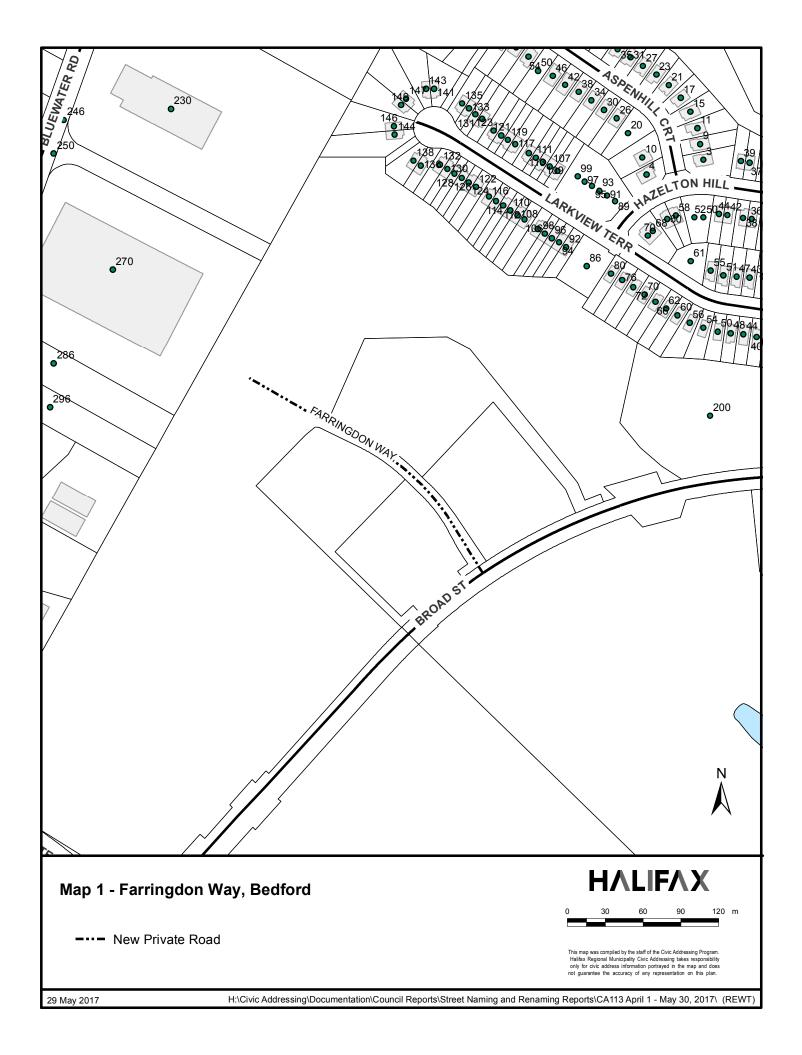
Report Prepared by: Gayle MacLean, Civic Addressing Coordinator 902.490.4105

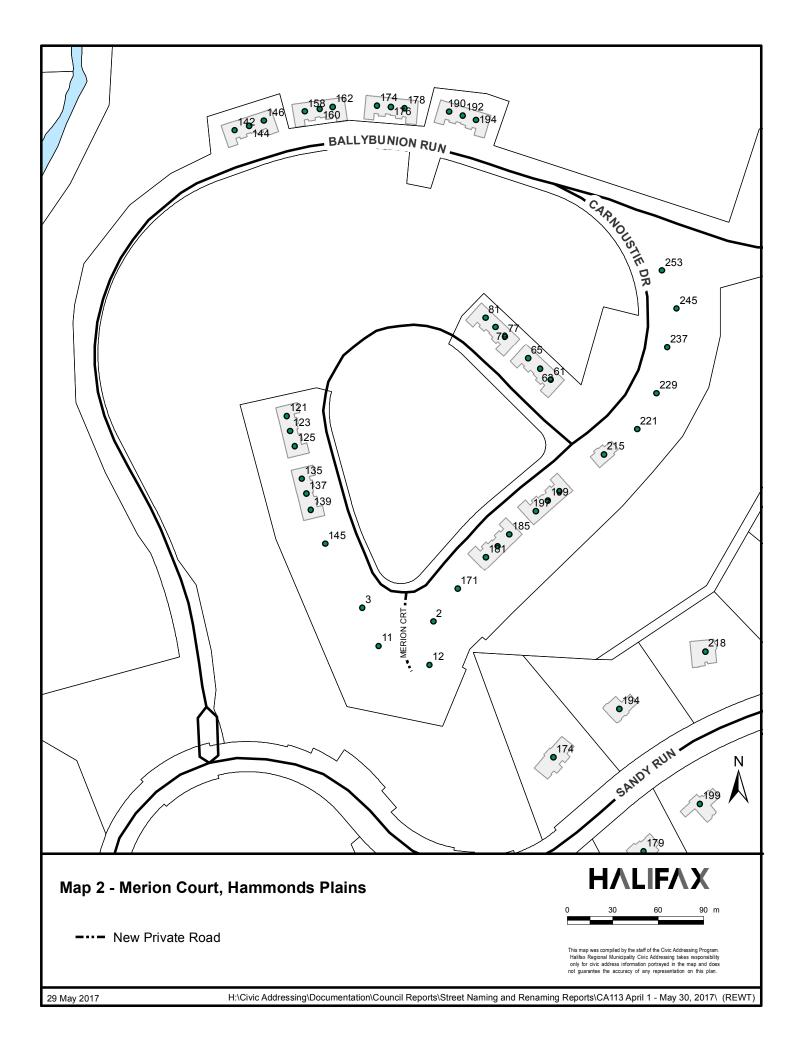
Report Approved by: Original Signed

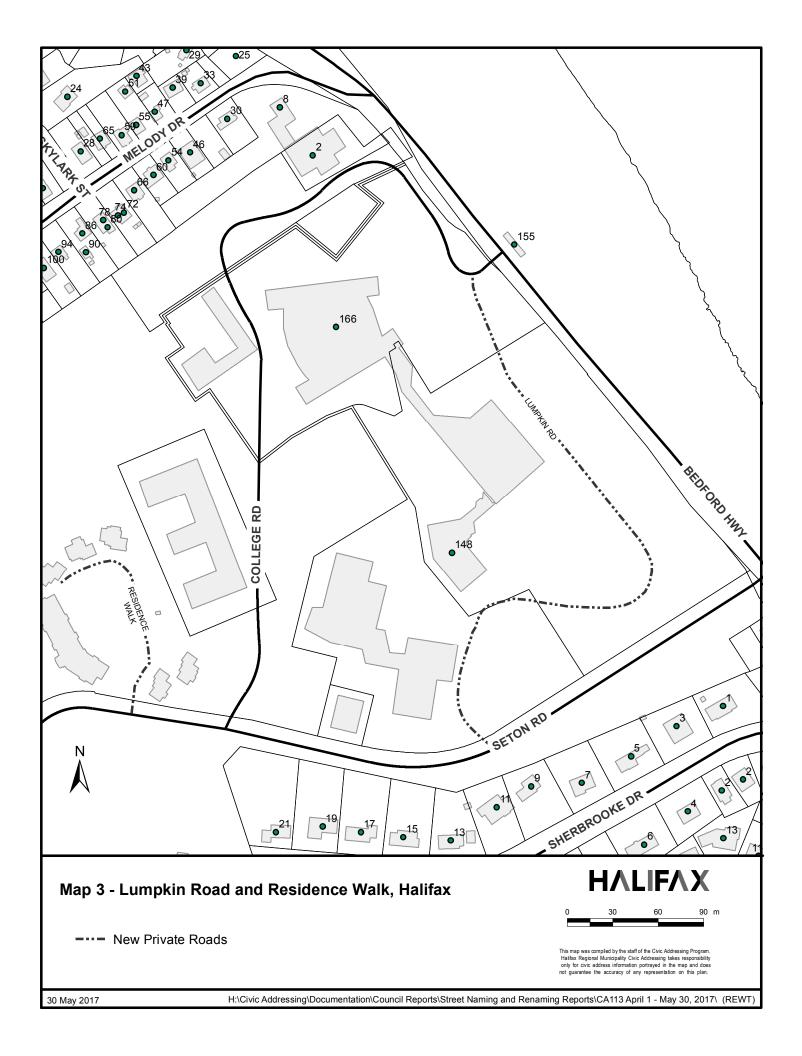
Kelly Denty, Manager, Current Planning 902.490.4800

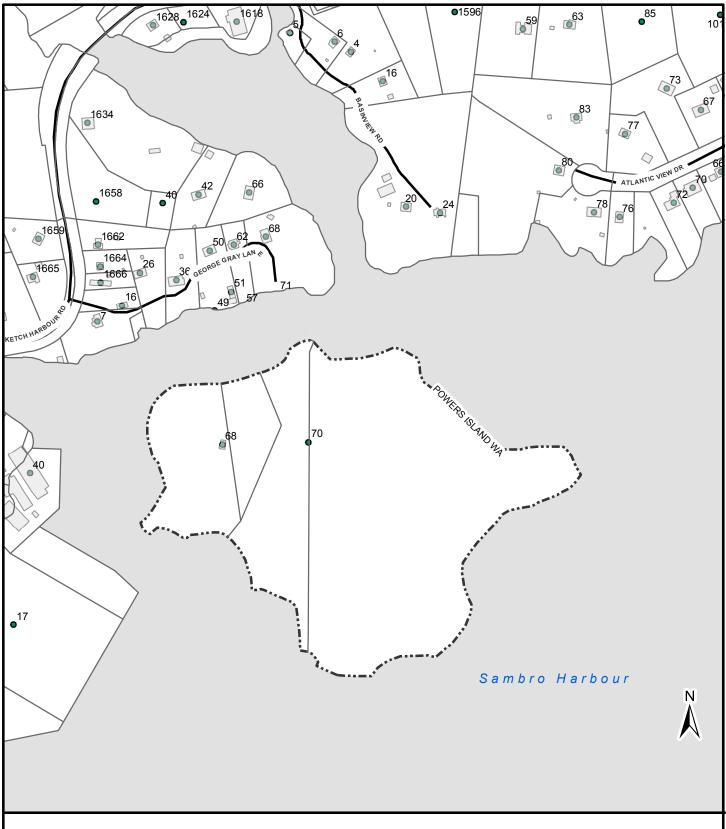
Original Signed by Director

Report Approved by: Bob Bjerke, Chief Planner and Director, Planning and Development 902.490.1627









## Map 4 - Powers Island Water Access

---- New Water Access

# **H**ALIFAX



This map was compiled by the staff of the Civic Addressing Program. Halifax Regional Municipality Civic Addressing takes responsibility only for civic address information portrayed in the map and does not guarantee the accuracy of any representation on this plan.

#### Attachment A:

(Amending Administrative Order #29)

# HALIFAX REGIONAL MUNICIPALITY ADMINISTRATIVE ORDER 29 RESPECTING HRM CIVIC ADDRESSING POLICIES

**BE IT RESOLVED** that Administrative Order 29, Respecting HRM Civic Addressing Policies, is further amended as follows:

1. Schedule C is amended row starting "Farris":	d by adding	the following row after the row	starting "Farrier" and before the
FARRINGDON	WAY	BEDFORD	Date of Council Approval
2. Schedule C is further ar row starting "Lydia":	mended by	adding the following row after th	he row starting "Lucy" and before the
LUMPKIN	ROAD	HALIFAX	Date of Council Approval
3. Schedule C is further as before the row starting "Merle		adding the following row after t	he row starting "Meridianl" and
MERION	CRT	HAMMONDS PLAINS	Date of Council Approval
4. Schedule C is further as before the row starting "Presti	•	adding the following row after t	he row starting "Portside" and
POWERS ISLAND	WA	SAMBRO	Date of Council Approval
5. Schedule C is further as before the row starting "Riama"	•	adding the following row after t	he row starting "Rent Point" and
RESIDENCE	WALK	HALIFAX	Date of Council Approval

#### Attachment B: Project Details of Proposed Street Renaming and Naming

#### 1. Private Lane Namings:

#### a) Farringdon Way, Bedford, Private Lane Naming

Reason for the naming:

This private lane was created through subdivision #19764. A map of the proposed Farringdon Way is included as Map 1.

\_\_\_\_\_

Civic Addressing By-law/Policy:

As per section 3(h) of the Civic Addressing By-law a private road means any street, road or travel way which serves three or more structures or facilities and is not owned by HRM or the Province of Nova Scotia. There will be three (3) structures on this lane and in accordance with Policies, any lane providing access to three or more structures shall be named and the structures

addressed accordingly.

HRM Civic Addressing

Public Safety
Committee:

The Committee does not provide recommendations on private lane

namings.

<u>Proposed Name:</u> Farringdon Way- The property owner submitted the name Farringdon for the

lane name. This name meets the street naming criteria laid out in the Policies.

Recommendation: In accordance with the By-law and Policies civic addressing staff recommends

that the un-named lane way to these structures, as shown in Map 1, be named

Farringdon Way.

#### b) Merion Court, Hammonds Plains, Private Lane Naming

Reason for the naming:

This private lane was created through subdivision #15158. A map of the

proposed Merion Court is included as Map 2.

Civic Addressing By-law/Policy:

As per section 3(h) of the Civic Addressing By-law a private road means any street, road or travel way which serves three or more structures or facilities and is not owned by HRM or the Province of Nova Scotia. There will be three (3) structures on this lane and in accordance with Policies, any lane providing access to three or more structures shall be named and the structures

addressed accordingly.

HRM Civic Addressing

Public Safety Committee: The Committee does not provide recommendations on private lane

namings.

<u>Proposed Name:</u> Merion Court- The property owner submitted the name Merion for the lane

name. This name meets the street naming criteria laid out in the Policies.

Recommendation: In accordance with the By-law and Policies civic addressing staff recommends

that the un-named lane way to these structures, as shown in Map 2, be named

Merion Court.

#### c) Lumpkin Road, Halifax, Private Lane Naming

Reason for This private lane was created through the Mount St Vincent University

the naming: corrections project. A map of the proposed Lumpkin Road is included as Map

3.

Civic Addressing By-law/Policy:

As per section 3(h) of the Civic Addressing By-law a private road means any street, road or travel way which serves three or more structures or facilities and is not owned by HRM or the Province of Nova Scotia. There are currently three (3) structures on this lane and in accordance with Policies, any lane providing access to three or more structures shall be named and the

structures addressed accordingly.

HRM Civic Addressing

Public Safety Committee: The Committee does not provide recommendations on private lane

namings.

Proposed Name: Lumpkin Road- The University submitted the name Lumpkin for the lane

name. This name is commemorating their President and Vice Chancellor, Dr Ramona Lumpkin. This name meets the street naming criteria laid out in the

Policies.

Recommendation: In accordance with the By-law and Policies civic addressing staff recommends

that the un-named lane way to these structures, as shown in Map 3, be named

Lumpkin Road.

#### d) Residence Walk Halifax, Private Lane Naming

Reason for This private lane was created through the Mount St Vincent University

corrections project. A map of the proposed Residence Walk is included as

Map 3.

Civic Addressing

By-law/Policy:

the naming:

As per section 3(h) of the Civic Addressing By-law a private road means any street, road or travel way which serves three or more structures or facilities and is not owned by HRM or the Province of Nova Scotia. There are currently five (5) structures on this lane and in accordance with Policies, any lane providing access to three or more structures shall be named and the

structures addressed accordingly.

HRM Civic Addressing

Public Safety Committee:

The Committee does not provide recommendations on private lane

namings.

Proposed Name: Residence Walk- The University submitted the name Residence for the lane

name. This name was chosen as the lane accesses the Birches Residences on campus. This name meets the street naming criteria laid out in the

Policies.

Recommendation: In accordance with the By-law and Policies civic addressing staff recommends

that the un-named lane way to these structures, as shown in Map 3, be named

Residence Walk.

#### 2. Water Access Naming:

#### a) Powers Island Water Access, Sambro

Reason for the naming:

This water access is being named through Subdivision #21039. A map of the proposed Powers Island Water Access is included as Map 4.

Civic Addressing
By-law/Policy:

Halifax Regional Municipality's Charter allows for Regional Council to name and rename any street or private road in accordance with the Civic Addressing Policies as submitted through the subdivision process for new public streets and new private roads

HRM Civic Addressing

Public Safety
Committee:

The Committee does not provide recommendations on new water access names.

Proposed Name:

Powers Island Water Access - This name is the official name of the island as listed in the Nova Scotia Gazetteer. This name meets the street naming criteria laid out in the Policies.

Recommendation:

In accordance with the By-law and Policies civic addressing staff recommends that the new water access as shown in Map 4 be named Powers Island Water Access.

## Schedule A Street Naming Guidelines

## **General Principles**

<u>Uniqueness</u> - there should be no duplication of names.

<u>Distinctiveness</u> - names that sound very similar should be avoided in order to avoid diction problems when people are making emergency calls under stress <u>Continuity</u> - a road running in one direction should have one name only and should have

the same name throughout its entire length.

#### **Guidelines**

#### **Street Name Characteristics**

- A1. No name shall be duplicated including similar names that are differentiated by street type.
- A2. No name shall sound like an existing name.
- A3. No name shall contain numbers, special characters, decimals, hyphens, apostrophes, periods, or punctuation of any kind.
- A4. No double barreled names shall be permitted except for HRM place names listed in the Nova Scotia Gazetteer or approved heritage names.
- A5. No streets names shall incorporate product, trademark or copyright names.
- A6. No name of more than 10 characters in length shall be permitted where the street type is more than 2 characters in length and no name of more than 11 characters in length shall be permitted where the street type is 2 characters in length except for HRM place names listed in the Nova Scotia Gazetteer or approved heritage names.

# **Street Type Definitions (new streets only)**

## A7. An appropriate street type shall be used as follows:

Street Type	Use Guideline currently under review	Primary Abbreviation (Database Application)	Secondary Abbreviation (Signage Application)	Notes
Avenue		AVE	AVE	
Boulevard		BLVD	BLVD	
Brae		BRAE	BR	No longer accepted
Circle		CIRC	CIR	
Close		CLOSE	CL	
Connector		CONN	CN	No longer accepted
Court		CRT	СТ	
Crescent		CRES	CR	
Crest		CREST	CRST	No longer accepted
Cross		CROSS	CRS	No longer accepted
Diversion		DIVRSN	DIV	No longer accepted
Drive		DR	DR	
East		EAST		No longer accepted
Extension		EXTN	EXT	No longer accepted
Gate		GATE	GT	
Gateway		GTWY	GWY	No longer accepted
Green		GREEN	GRN	
Grove		GROVE	GRV	
Hall		HALL	HL	No longer accepted
Heights		HTS	HTS	
Highway		HWY	HWY	
Hill		HILL	HL	
Street Type	Use Guideline currently under review	Primary Abbreviation (Database Application)	Secondary Abbreviation (Signage Application)	Notes

Landing	LNDG	LDG	
Lane	LANE	LN	
Loop	LOOP	LP	
Park	PARK	PK	
Parkway	PKY	PKY	
Path	РАТН	РТН	
Place	PLACE	PL	
Ramp	RAMP	RMP	
Ridge	RIDGE	RG	
Road	RD	RD	
Route	RTE	RTE	
Row	ROW	ROW	
Run	RUN	RUN	
Siding	SI	SI	No longer accepted
Square	SQR	SQ	No longer accepted
Street	ST	ST	
Terrace	TERR	TR	
Trail	TRL	TL	
Turn	TURN	TRN	No longer accepted
Walk	WALK	WK	
Water Access	WA		
Way	WAY	WAY	
West	WEST		No longer accepted
Woods	WOODS	WDS	No longer accepted

Italics indicates legacy street types that are no longer acceptable in HRM.

### **Street Network Considerations**

- A8. Continuous streets shall have one name throughout their entire length.
- A9. No street name shall be continued through a right angle turn.
- A10. A continuous street intersecting the same collector road more than twice shall be given a different name.

- A11. The same name shall not be used at both ends of a loop road if the middle portion of the road has not been taken over by the Municipality.
- A12. A cul-de-sac shall have a different street name from its cross road.

#### Water Access

A13. Where access to a property is by water only, the street name shall be deemed to be the name of the island or waterbody as listed in the Nova Scotia Gazetteer.

#### **Heritage Names**

- A14. The use of heritage names shall be encouraged.
- A15. All street names for the community of Bedford (Municipal District 21) shall conform with the former Town of Bedford Street Naming Policy (1987)<sup>1</sup>.

#### Theme Names

A16. Where street names in a neighbourhood are based on a specific theme, the name of all new street within the neighbourhood shall be consistent with the theme.

<sup>&</sup>lt;sup>1</sup> This policy is currently administered by the Development Officer for the Central Region