

P.O. Box 1749 Halifax, Nova Scotia B3J 3A5 Canada

> Item No. 14.1.4 Halifax Regional Council January 24, 2017

TO: Mayor Savage and Members of Halifax Regional Council

Original Signed by

SUBMITTED BY:

Jacques Dubé, Chief Administrative Officer

Original Signed by

Jane Fraser, Acting Deputy Chief Administrative Officer

DATE: December 14, 2016

SUBJECT: Case CA0110: Street Naming from October 1 – November 30, 2016

ORIGIN

Street naming requests submitted through new subdivision applications, and development permits from October 1 to November 30, 2016.

LEGISLATIVE AUTHORITY

Halifax Regional Municipality Charter, s.323 "The Council may... (c): by policy, name or rename any street or private road;"

By-law C-300, Respecting Civic Addressing

Administrative Order #29, Respecting HRM Civic Addressing Policies

RECOMMENDATION

It is recommended that Halifax Regional Council adopt the proposed amendments to Administrative Order 29 Respecting HRM Civic Addressing Policies as set out in Attachment A of this report in order to approve the naming of three new public streets and two new private lanes as identified in Attachment B and Maps 1-4.

BACKGROUND

The *Halifax Regional Municipality Charter* allows Regional Council to name and rename any street or private lane by policy. In accordance with the *HRM Charter*, Council has adopted Administrative Order 29, Respecting HRM Civic Addressing Policies and By-Law C-300, Respecting Civic Addressing. Regional Council officially approves all new street names for public streets and private lanes.

Civic Addressing Policy and By-Law

The Civic Addressing By-Law (C-300) requires that all names must be approved in accordance with the Civic Addressing Policy. Schedule A of the Policy contains the guidelines that must be followed for all new street or lane names (see Attachment C). Names are required for those streets or lanes which are submitted through:

- a) the subdivision process for new public streets and new private lanes and;
- b) the application process for existing un-named private lanes.

The Civic Addressing By-law defines a private lane as any street, road or travel way which serves three or more structures or facilities and is not owned by Halifax Regional Municipality or the Province of Nova Scotia. Therefore, all private lanes providing access to three or more structures or facilities must be named.

DISCUSSION

The following lists of street names have been reviewed in keeping with HRM's Civic Addressing Policies and By-law and staff advise that all of the proposed names are consistent with the Policies and By-law. Attachment B provides a more detailed discussion on each recommendation, including an evaluation of the names in relation to the Policies and By-law. Therefore, it is recommended that Regional Council approve all names, as contained in Attachment A.

Proposed Street Namings

1. Public Street Naming

Proposed Name	Community	Origin	Мар	Rationale For Naming
Bearpaw Drive	Beaver Bank	Created through	1	New public streets shall be
Беаграм Drive	Deaver Dank	subdivision #18200	I	named
Quail Ridge	Beaver Bank	Created through	1	New public streets shall be
Quali Niuge	Deaver Dank	subdivision #18200	ı	named
Natura Drive	Hammonds	Created through	2	New public streets shall be
Natura Drive	Plains	subdivision #19852		named

2. Private Lane Naming

Proposed Name	Community	Origin	Мар	Admin Order Criteria		
Championa Way	Moverley	Created initially as a	2	Lane will services at least 3		
Champions Way	Waverley	driveway	3	structures or facilities		
Neuer Lane	Head of Jeddore	Created initially as a	1	Lane will services at least 3		
Neuel Lane	nead of Jeddore	driveway	4	structures		

FINANCIAL IMPLICATIONS

A total of two new private lane signs and three public street signs are required. The costs for the five street name signs will be the responsibility of the property owners. The costs associated with the Administration of the HRM's Civic Addressing By-law and Administrative Order can be accommodated within the 2016-2017 operating budget for C420 Land Development and Subdivision.

- 3 -

RISK CONSIDERATION

There are no significant risks associated with the recommendations in this report.

COMMUNITY ENGAGEMENT

The community engagement process is consistent with the intent of the HRM Community Engagement Strategy. The level of community engagement was notification and/or consultation with affected property owners in accordance with the HRM Civic Addressing By-law [Section 4(2)]. As per the standard consultation process all relevant property owners and tenants were notified and/or consulted by letter.

ENVIRONMENTAL IMPLICATIONS

No environmental implications were identified.

ALTERNATIVE

Regional Council may choose to refuse some or all of the street namings and renamings as contained in Attachment A. This alternative is not recommended as these street names meet the street naming criteria set out in HRM's Civic Addressing Policies (Administrative Order 29).

ATTACHMENTS

Map 1:	Bearpaw Drive and Quail Ridge, Beaver Bank
Map 2:	Natura Drive, Hammonds Plains
Map 3:	Champions Way, Waverley
Map 4:	Neuer Lane, Head of Jeddore
Attachment A:	Amending Administrative Order #29
Attachment B:	Project Details of Proposed Naming
	Administrative Order #29 Schedule A - Street Naming Guidelines
A copy of this rep	port can be obtained online at http://www.halifax.ca/council/agendasecagenda.php then choose the
annionriate meet	ting date, or by contacting the Office of the Municipal Clark at 902 494 210, or Fay 902 490 4208

appropriate meeting date, or by contacting the Office of the Municipal Clerk at 902.490.4210, or Fax 902.490.4208.

Report Prepared by:

Gayle MacLean, Civic Addressing Coordinator 902.490.4105

Report Approved by:

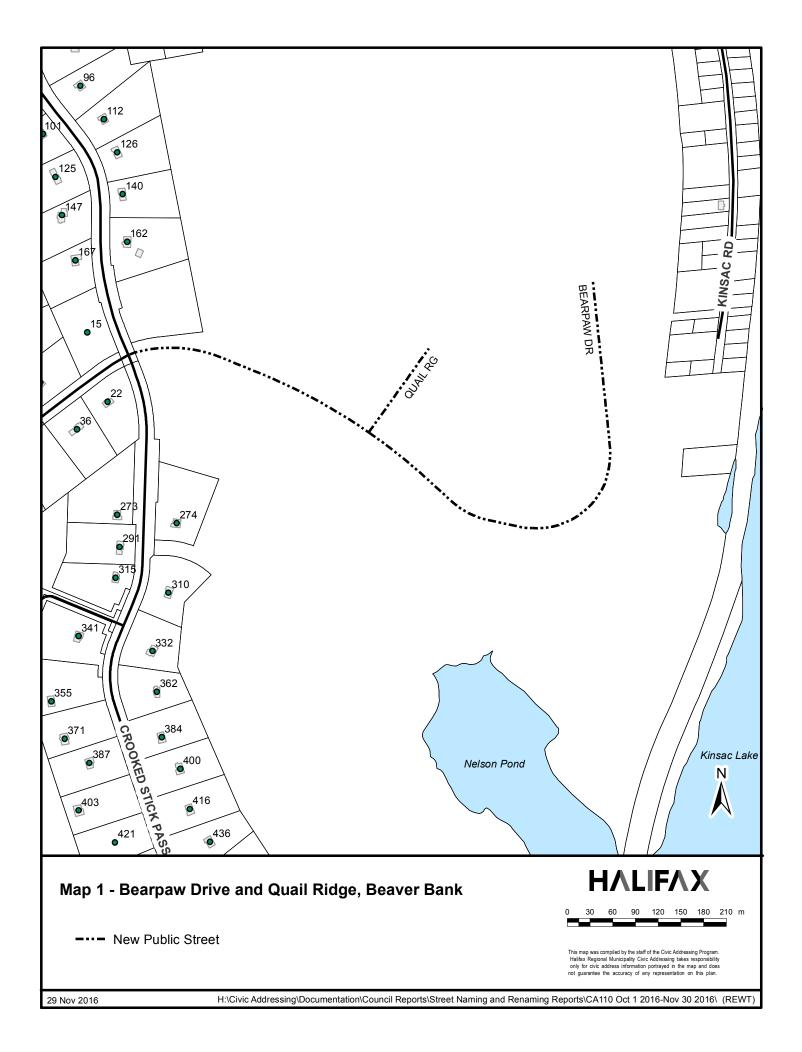
Kelly Denty, Manager, Current Planning 902.490.4800

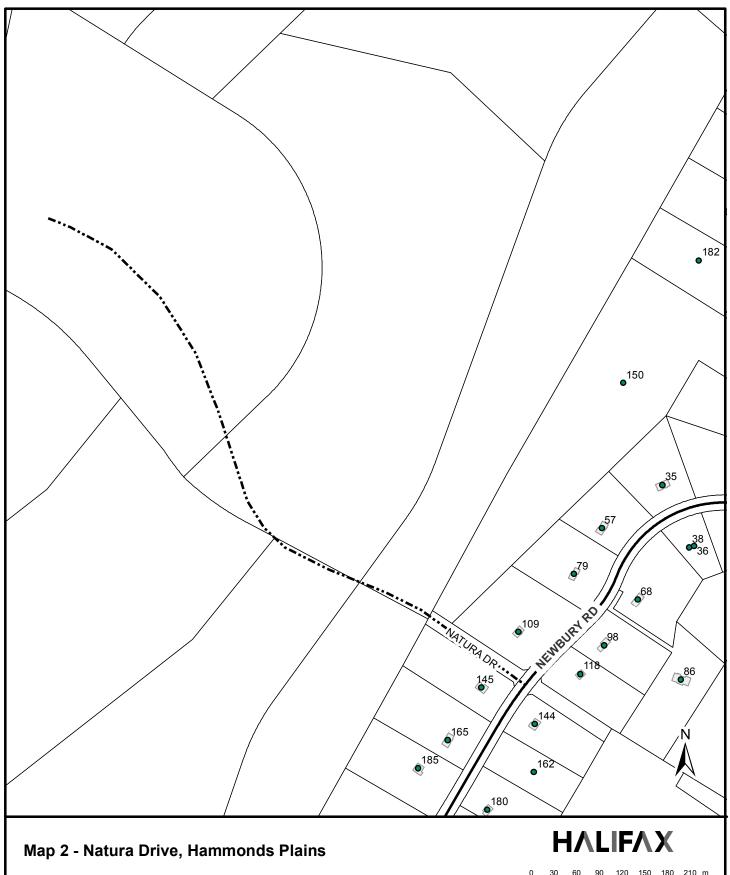
Financial Approval by:

Amanda Whitewood, Director of Finance & ICT/CFO, 902.490.6308

Report Approved by:

Bot Bjerlje, Chief Planner and Director, Planning and Development 902.490.1627

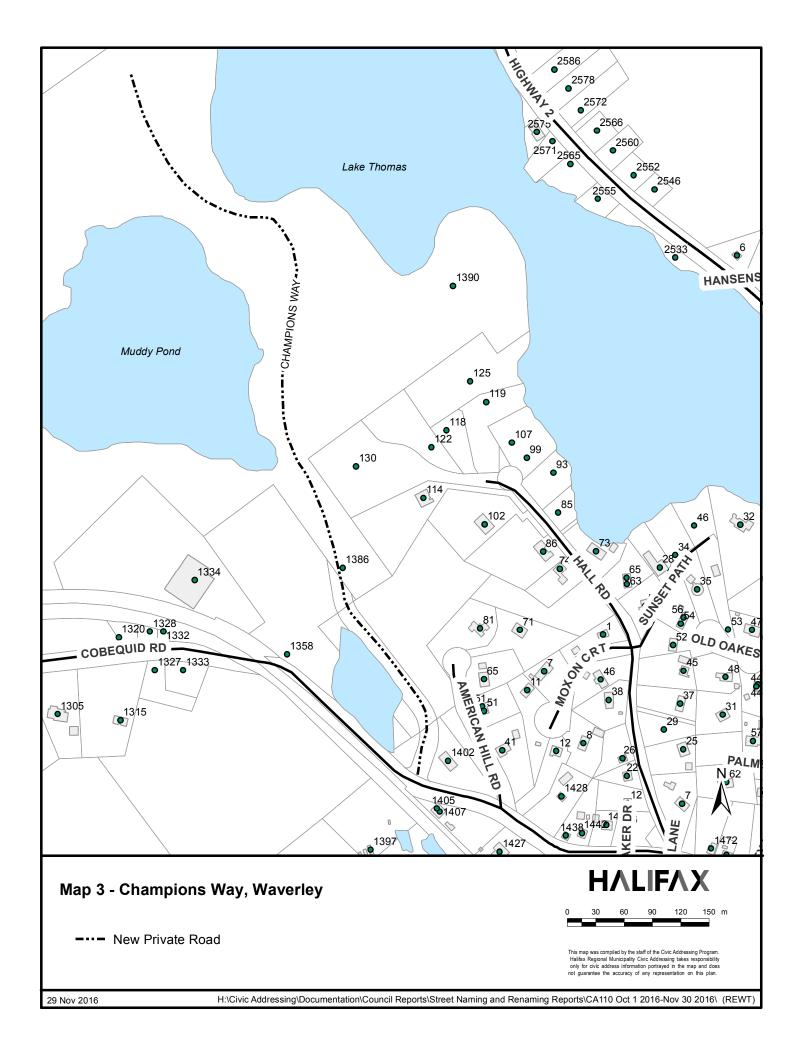


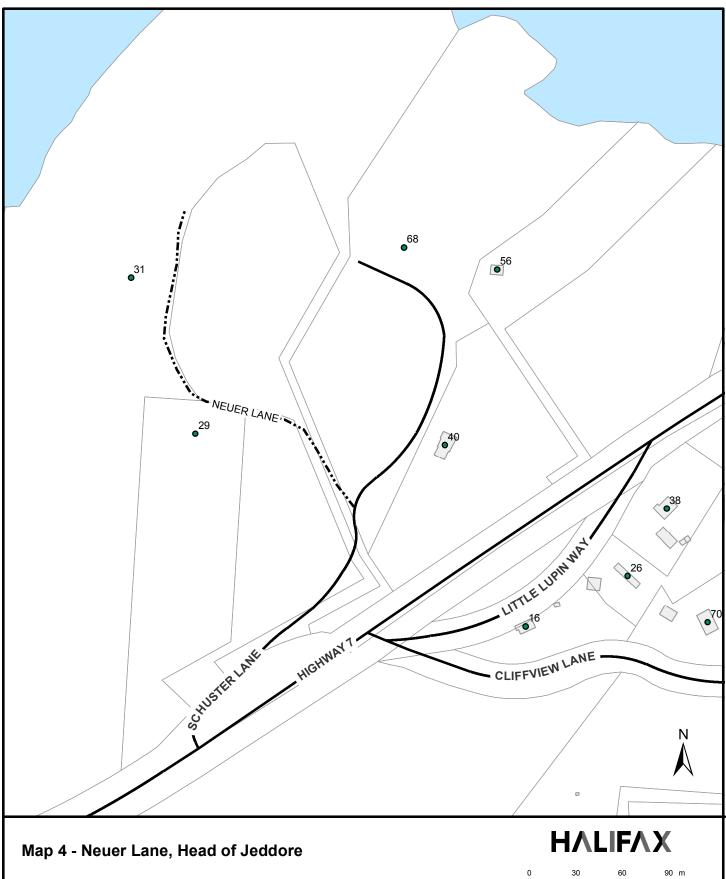


--- New Public Street



This map was compiled by the staff of the Civic Addressing Program. Halifax Regional Municipality Civic Addressing takes responsibility only for civic address information portrayed in the map and does not guarantee the accuracy of any representation on this plan.





- New Private Road



This map was compiled by the staff of the Civic Addressing Program. Halfax Regional Municipality Chic Addressing takes responsibility only for civic address information portrayed in the map and does not guarantee the accuracy of any representation on this plan.

Attachment A:

(Amending Administrative Order #29)

HALIFAX REGIONAL MUNICIPALITY ADMINISTRATIVE ORDER 29 RESPECTING HRM CIVIC ADDRESSING POLICIES

BE IT RESOLVED that Administrative Order 29, Respecting HRM Civic Addressing Policies, is further amended as follows:

1.	Schedule	С	is	amended	b١	۷:
----	----------	---	----	---------	----	----

(a)	adding the following row after the row starting "Bear" and before the row starting
	'Beeswanger"

		T	T	,		
BEARPAW		DRIVE	BEAVER BANK	Date of Council Approval		
(b)	(b) adding the following row after the row starting "Champagne" and before the row starting "Chanterelle"					
CHAMPION	IS	WAY	WAVERLEY	Date of Council Approval		
(c)	adding the follow "Nautical":	ing row afte	r the row starting "Nancy Osbo	orne" and before the row starting		
NATURA		DRIVE	HAMMONDS PLAINS	Date of Council Approval		
(d)	(d) adding the following row after the row starting "Ness" and before the row starting "Nevan":					
NEUER		LANE	HEAD OF JEDDORE	Date of Council Approval		
(e) adding the following row after the row starting "Pusser" and before the row starting "Quarrystone":						
QUAIL		RIDGE	BEAVER BANK	Date of Council Approval		
		,	1			

Attachment B: Project Details of Proposed Street Naming

1. Public Street Names:

a) Bearpaw Drive, Beaver Bank

Reason for the naming:

This public street was created through subdivision #18200 (Map 1).

Civic Addressing
By-law/Policy:

Halifax Regional Municipality's Charter allows for Regional Council to name and rename any street or private road in accordance with the Civic Addressing Policies as submitted through the subdivision process for new public streets

and new private roads

HRM Civic Addressing
Public Safety

Public Safety
Committee:

The Committee does not provide recommendations on new public street

names.

<u>Proposed Name:</u> Bearpaw Drive - This name was suggested by the developer. This name

meets the street naming criteria laid out in the Policies.

Recommendation: In accordance with the By-law and Policies, civic addressing staff

recommends that the new public street, as shown on Map 1, be named

Bearpaw Drive.

b) Quail Ridge, Beaver Bank

Reason for the naming:

This public street was created through subdivision #18200 (Map 1).

Civic Addressing
By-law/Policy:

Halifax Regional Municipality's Charter allows for Regional Council to name and rename any street or private road in accordance with the Civic Addressing Policies as submitted through the subdivision process for new public streets

and new private roads

HRM Civic Addressing

Public Safety
Committee:

The Committee does not provide recommendations on new public street

names.

<u>Proposed Name:</u> Quail Ridge - This name was suggested by the developer. This name meets

the street naming criteria laid out in the Policies.

Recommendation: In accordance with the By-law and Policies, civic addressing staff

recommends that the new public street, as shown on Map 1, be named Quail

Ridge.

c) Natura Drive, Hammonds Plains

Reason for the naming:

This public street was created through subdivision #19852 (Map 2).

Civic Addressing
By-law/Policy:

Halifax Regional Municipality's Charter allows for Regional Council to name and rename any street or private road in accordance with the Civic Addressing Policies as submitted through the subdivision process for new public streets and new private roads

HRM Civic Addressing

Public Safety Committee: The Committee does not provide recommendations on new public street

names.

Proposed Name: Natura Drive - This name was suggested by the developer. This name meets

the street naming criteria laid out in the Policies.

Recommendation: In accordance with the By-law and Policies, civic addressing staff

recommends that the new public street, as shown on Map 2, be named Natura

Drive.

2. Private Lane Namings:

a) Champions Way, Waverley

This private lane was originally the driveway for 1386 and 1390 Cobequid Rd. Reason for

the naming: (Map 3).

Civic Addressing Halifax Regional Municipality's Charter allows for Regional Council to name By-law/Policy: and rename any street or private road in accordance with the Civic Addressing

Policies as submitted through the subdivision process for new public streets

and new private roads

HRM Civic Addressing

Public Safety Committee:

The Committee does not provide recommendations on new private lane

names.

Proposed Name: Champions Way - This name was suggested by the Cheema Paddling Club,

and confirmed with the land owner (Department of Natural Resources). This

name meets the street naming criteria laid out in the Policies.

In accordance with the By-law and Policies, civic addressing staff Recommendation:

> recommends that the new private lane, as shown on Map 3, be named Champions Way. As this private lane naming is a correction to existing addresses, the Municipality will cover the installation cost of the private lane

sign.

b) Neuer Lane, Head of Jeddore

This private lane was originally the driveway for 29 and 31 Schuster Lane, Reason for the naming:

Head of Jeddore (Map 4)

Civic Addressing Halifax Regional Municipality's Charter allows for Regional Council to name By-law/Policy: and rename any street or private road in accordance with the Civic Addressing

Policies as submitted through the subdivision process for new public streets

and new private roads

HRM Civic Addressing

Public Safety Committee:

The Committee does not provide recommendations on new private lane

names.

Proposed Name: Neuer Lane - This name was suggested by the property owners. This name

meets the street naming criteria laid out in the Policies.

Recommendation: In accordance with the By-law and Policies, civic addressing staff

> recommends that the new private lane, as shown on Map 4, be named Neuer Lane. As this private lane naming is a correction to existing addresses, the

Municipality will cover the installation cost of the private lane sign.

Schedule A Street Naming Guidelines

General Principles

<u>Uniqueness</u> - there should be no duplication of names.

<u>Distinctiveness</u> - names that sound very similar should be avoided in order to avoid diction problems when people are making emergency calls under stress <u>Continuity</u> - a road running in one direction should have one name only and should have

the same name throughout its entire length.

Guidelines

Street Name Characteristics

- A1. No name shall be duplicated including similar names that are differentiated by street type.
- A2. No name shall sound like an existing name.
- A3. No name shall contain numbers, special characters, decimals, hyphens, apostrophes, periods, or punctuation of any kind.
- A4. No double barreled names shall be permitted except for HRM place names listed in the Nova Scotia Gazetteer or approved heritage names.
- A5. No streets names shall incorporate product, trademark or copyright names.
- A6. No name of more than 10 characters in length shall be permitted where the street type is more than 2 characters in length and no name of more than 11 characters in length shall be permitted where the street type is 2 characters in length except for HRM place names listed in the Nova Scotia Gazetteer or approved heritage names.

Street Type Definitions (new streets only)

A7. An appropriate street type shall be used as follows:

Street Type	Use Guideline currently under review	Primary Abbreviation (Database Application)	Secondary Abbreviation (Signage Application)	Notes
Avenue		AVE	AVE	
Boulevard		BLVD	BLVD	
Brae		BRAE	BR	No longer accepted
Circle		CIRC	CIR	
Close		CLOSE	CL	
Connector		CONN	CN	No longer accepted
Court		CRT	СТ	
Crescent		CRES	CR	
Crest		CREST	CRST	No longer accepted
Cross		CROSS	CRS	No longer accepted
Diversion		DIVRSN	DIV	No longer accepted
Drive		DR	DR	
East		EAST		No longer accepted
Extension		EXTN	EXT	No longer accepted
Gate		GATE	GT	
Gateway		GTWY	GWY	No longer accepted
Green		GREEN	GRN	
Grove		GROVE	GRV	
Hall		HALL	HL	No longer accepted
Heights		HTS	HTS	
Highway		HWY	HWY	
Hill		HILL	HL	
Street Type	Use Guideline currently under review	Primary Abbreviation (Database Application)	Secondary Abbreviation (Signage Application)	Notes

Landing	LNDG	LDG	
Lane	LANE	LN	
Loop	LOOP	LP	
Park	PARK	PK	
Parkway	PKY	PKY	
Path	РАТН	PTH	
Place	PLACE	PL	
Ramp	RAMP	RMP	
Ridge	RIDGE	RG	
Road	RD	RD	
Route	RTE	RTE	
Row	ROW	ROW	
Run	RUN	RUN	
Siding	SI	SI	No longer accepted
Square	SQR	SQ	No longer accepted
Street	ST	ST	
Terrace	TERR	TR	
Trail	TRL	TL	
Turn	TURN	TRN	No longer accepted
Walk	WALK	WK	
Water Access	WA		
Way	WAY	WAY	
West	WEST		No longer accepted
Woods	WOODS	WDS	No longer accepted

Italics indicates legacy street types that are no longer acceptable in HRM.

Street Network Considerations

- A8. Continuous streets shall have one name throughout their entire length.
- A9. No street name shall be continued through a right angle turn.
- A10. A continuous street intersecting the same collector road more than twice shall be given a different name.

- A11. The same name shall not be used at both ends of a loop road if the middle portion of the road has not been taken over by the Municipality.
- A12. A cul-de-sac shall have a different street name from its cross road.

Water Access

A13. Where access to a property is by water only, the street name shall be deemed to be the name of the island or waterbody as listed in the Nova Scotia Gazetteer.

Heritage Names

- A14. The use of heritage names shall be encouraged.
- A15. All street names for the community of Bedford (Municipal District 21) shall conform with the former Town of Bedford Street Naming Policy (1987)¹.

Theme Names

A16. Where street names in a neighbourhood are based on a specific theme, the name of all new street within the neighbourhood shall be consistent with the theme.

¹ This policy is currently administered by the Development Officer for the Central Region