

P.O. Box 1749 Halifax, Nova Scotia B3J 3A5 Canada

## Item No. 8.1.1 Community Planning & Economic Development Standing Committee March 23, 2017 April 5, 2017

## TO: Chair and Members of Community Planning & Economic Development Standing Committee

SUBMITTED BY:	ORIGINAL SIGNED			
	Bob Bjerke Chief Planner and Director, Planning and Development			
ORIGINAL SIGNED				
	Brad Anguish, Director, Parks & Recreation			
DATE:	February 02, 2017			
SUBJECT:	Halifax Green Network Plan - Planning & Implementation Directions			

#### <u>ORIGIN</u>

- Information Report Community Planning & Economic Development Standing Committee October 15, 2015: Halifax Green Network Plan Process Update and Interim Findings
- Halifax Regional Municipal Planning Strategy, October 2014:
   E-12 HRM shall prepare a *Greenbelting and Public Open Space Priorities Plan* to protect and preserve connectivity between natural areas and open space lands, to enable their integration into sustainable community design, to help define communities, to benefit the Municipality's economy and the physical health of its people, and to reflect and support the overall purposes of this Plan.
- 2015-16 Business Plan CDE00105 and CDG01283 <u>Greenbelting and Public Open Spaces</u> <u>Planning</u><sup>"</sup> Greenbelts and public open spaces provide opportunities for recreation and leisure activities for Halifax residents, protect valued natural and cultural assets, and shape our communities. The municipality will develop a Greenbelting and Public Open Spaces Priorities Plan as called for in the Regional Plan."

### LEGISLATIVE AUTHORITY

- Halifax Regional Municipality Charter, clauses 229(1)(c)(g):
  - (1) A municipal planning strategy may include statements of policy with respect to any or all of the following...

(c) the protection, use and development of lands within the Municipality, including the identification, protection, use and development of lands subject to flooding, steep slopes,

lands susceptible to subsidence, erosion or other geological hazards, swamps, marshes or other environmentally sensitive areas;

(g) studies to be carried out prior to undertaking specified developments or developments in specified areas; and

(j) municipal investment for public and private development and the coordination of public programs relating to the economic, social and physical development of the Municipality"

#### RECOMMENDATION

It is recommended that the Community Planning & Economic Development Standing Committee recommend that Halifax Regional Council:

1. Direct that staff use the Halifax Green Network Plan Primer December 2016, attached as Attachment A of this report, as the framework for the final phase of public engagement, and for the development of the full consolidated Halifax Green Network Plan, and that staff return to Council for its consideration of the resulting Plan.

#### BACKGROUND

The Halifax Green Network Plan (HGNP) project was initiated in the spring of 2015 following the adoption of the 2014 Halifax Regional Municipal Planning Strategy (Regional Plan). The protection of a region-wide network of natural and community-based open space lands and waters was identified under the Regional Plan as a priority for advancing sustainable growth objectives, healthy communities and a vibrant economy. The planning objectives for open space planning were established generally under Policy E-11 of the Regional Plan for the development of a Greenbelting and Public Open Space Priorities Plan. Through detailed project scoping and understanding of Regional Plan objectives and intent, a more comprehensive green network planning approach was established and initiated through the Halifax Green Network Plan project. The HGNP scope of work addresses public and privately-owned lands and a range of open space types and functions and implementation tools. Greenbelting function is included in this approach.

The project has been phased over a two-year period to include extensive data collection and analysis, community engagement, and documentation of findings as follows:

#### Phase 1: Foundations (Completed)

Objective: Understanding what we have, what we value, and where we want to go

Outputs: The results of Phase 1 are reflected in the following reports:

- State of the Landscape Report
- Phase 1 "What We Heard" Engagement Report
- Cultural Landscapes Framework Report

#### Phase 2: Planning Directions (Completed)\*

Objective: Understanding landscape impacts and detailed ecological assessment, refining open space network scenarios and options, and developing planning and implementation directions

Outputs: The results of Phase 2 are reflected in the following reports:

- Halifax Green Network Plan Primer (Attachment A)
- Phase 2 "What We Heard" Engagement Report

\* With Council's acceptance of the recommendation in this staff report.

#### Phase 3: Final Plan (Underway)

Objective: Developing refined policy objectives and implementation actions and strategies.

Outputs: The results of Phase 3 will be reflected in the following reports:

- Final consolidated draft Halifax Green Network Plan
  - Phase 3 What We Heard Engagement Report

The project web-site <u>www.halifax.ca/HalifaxGreenNetwork</u> contains the completed reports to date including the State of the Landscape Report presented to the Community Planning & Economic Development Committee (CPED) and Regional Council in the fall of 2015, and the HGNP Primer, the subject of this staff report. The Cultural Landscapes Framework Report is a background technical document that was completed to provide missing data to enable the consideration of cultural landscapes in the green network analysis.

This staff report has been prepared to get Council's endorsement of the planning and implementation directions outlined in the HGNP Primer before proceeding to the final phase of consultation and Plan completion.

#### DISCUSSION

Priorities Plans are an implementation tool to carry out the policy directions of the Regional Plan. They contain more detailed directions and actions to advance Municipal program delivery, asset management, land-use planning and partnerships. Priorities Plans are not statutory planning documents but rather are used in conjunction with statutory plans to deliver the work of HRM and to guide the development of Municipal Planning Strategies, land-use (and other) by-laws. As a Priorities Plan, the HGNP will give more refined direction to advance HRM's open space planning objectives in alignment with the Regional Plan. It will be implemented through two broad mechanisms – *parks and public lands planning* (lands owned by HRM and in coordination with other government land owners) and *municipal land-use planning (for privately-owned lands)* and will allow HRM to better coordinate these two areas. The HGNP deliverables and implementation tools are discussed further in this report.

The Municipality's desire to protect open space for the environmental, social, cultural and economic wellbeing of the Region is well established in the Regional Plan which provides direction for an interconnected system of parks, greenways and natural open spaces. This is a system that includes a wide range of open space types and functions including urban and regional parks, watercourse shorelines, water routes and land-based greenways, cultural landscapes, watersheds, natural corridors, wildlife habitat, and natural resources that function as working landscapes. Together they form HRM's green network. A comprehensive systems approach to open space planning has been taken to address multiple interconnected Regional Plan and ecosystems-based planning objectives including:

- Land management and community design that protects environmental resources and biodiversity;
- Conservation of open space areas which help shape desired settlement patterns and provide parks and access to nature for more healthy complete communities;
- Protection of community character and cultural identity;
- Energy conservation and sustainable response to climate change;
- Collaborative and sustainable ecosystems conservation and resource management

The HGNP development includes background research, technical study, data collection, analysis, mapping, and public and stakeholder engagement to identify the values, issues and opportunities of importance to

open space planning and land management. It is structured around five open space focus areas and Municipal interest:

Ecology (natural systems that support plant and animal life, and biodiversity)

<u>Recreation and Mobility</u> (parks, trails and public open spaces that provide for fun, respite, spiritual and physical health, and active transportation)

Working Landscapes (lands that yield goods and services and economic development)

<u>Cultural Landscapes</u> (landscapes that are influenced or given special cultural meaning by people)

Community Shaping (open spaces that help shape desired settlement patterns and community form)

#### Deliverables

The key deliverable from Phase 1, the State of the Landscape Report, looks at the existing condition of these five focus areas and highlights key issues and opportunities to be considered in the development of the HGNP. The State of the Landscape Report is summarized in Attachment B.

The key deliverable from Phase 2, and the focus of this Council report, is the HGNP Primer Report (summarized in Attachment C) which outlines the draft planning and implementation directions that will form the basis for the development of detailed recommendations, implementation actions and strategies to complete the Plan. The final project deliverable, the full consolidated draft HGNP, will be presented to Council for consideration and adoption late spring 2017.

The final deliverables of the HGNP will be varied in their detail and implementation focus depending on HRM's program interests and mandate, and how advanced the issue is currently addressed within HRM operations and planning strategies. The implementation tool, whether it falls under public lands planning or statutory land-use planning will also determine the level of detail to be contained in the HGNP and the remaining processes required to advance future implementation.

The HGNP deliverables which will be consolidated in the final Plan can be categorized as follows:

- Deliverables that will be elaborated within the Plan for short-term program implementation such as parks planning and investment, and intergovernmental collaboration;
- Deliverables that will inform future land-use policy and planning such as the Regional Plan and municipal planning strategies;
- Deliverables that will inform existing processes and decision-making such as implementation and development of other priorities plans and operational plans;
- Deliverables that will support future project work such technical studies and background planning studies; and
- Deliverables that guide data collection and information management including data-sharing and application for enhanced decision-making

#### Data and Mapping:

The maps and their supporting data-bases will form the basis of the implementation framework for both public lands and land-use planning to advance science-based decision-making at a regional systems and a local planning scale. A central base of data will be updated and managed over time for consistent use across the HRM organization and will be made available to the public through HRM's open data program. The Plan will deliver multiple interacting maps that spatially illustrate over 75 data elements and the location and intensity of those elements within the regional landscape. This information identifies a values-based system of open space lands and waters which can be used to help make planning and land management

decisions. The Plan will identify key areas of landscape fragmentation and connectivity, and areas of high conservation value and management along with recommendations, actions and decision-making criteria to manage those areas. The *Green Network Components Maps* contained in the HGNP Primer illustrate the key findings and planning and implementation directions that will be further developed in the final Plan.

#### Parks and Public Lands Planning:

The Plan will deliver a number of policy objectives, priority recommendations and criteria for decisionmaking to advance HRM's parks and public open space program, to help coordinate HRM's larger public lands program with the HGNP, and to help focus collaboration with other levels of government with respect to mutual open space network planning and conservation efforts.

Key deliverables:

- Updated Park and Open Space Classification system;
- Strategic open space acquisition criteria and evaluation;
- Regional-scale park-service assessment and identification of gaps and opportunities;
- Spatial assessment identifying regionally-essential landscape corridors and connections;
- Guidelines for incorporating conservation-based land-use and bio-physical impact assessments into parks and public lands planning and programming; and
- Strategies and priority actions for collaboration with the Province

#### Land-Use Planning:

The HGNP will deliver recommendations, priorities and guidelines for informing future land-use planning. As a priorities plan it will not contain statutory amendments or immediate changes to land-use planning documents rather, it will provide sufficient direction and detail to inform future planning processes to ensure open space objectives and priorities are advanced. Some plans and regulations will need to be amended in order to implement the HGNP. Charter amendments may also be recommended.

Key deliverables:

- Guidelines for corridor conservation including functional specifications for width, vegetation management and land management;
- Guidelines for incorporating conservation-based land-use and bio-physical impact assessments into community planning and development approvals;
- Criteria and recommended actions for updating park-land acquisition and public open space acquisition through the Subdivision By-law and planning approval process;
- Recommendations for updating the 2014 Regional Plan including criteria and policy for updating conservation design Subdivision, and implementation of settlement patterns;
- Spatial identification of regional-scale green network gaps and priority opportunities for land and water resource conservation;

Through the final phase of the HGNP process further public and stakeholder engagement will take place to develop these deliverables in sufficient detail resulting in a Plan that can be implemented at multiple levels.

#### **Planning & Implementation Directions**

The HGNP Primer Report provides the draft structure and content to develop the final consolidated Plan. The planning and implementation directions reflect the analysis and key findings to date and provide the framework for the more detailed implementation strategies and actions which will be developed in the next and final phase of the Plan's development. A summary of the planning & implementation directions in the HGNP Primer Report is included in Attachment C.

The HGNP Primer Report being put forward to Council includes a set of core planning concepts and guiding principles which influence and shape each of the planning objectives and implementation directions.

The HGNP <u>core planning concepts</u> provide an ecosystems-based framework to advance broad open space planning outcomes as follows:

Core Planning Concepts	Outcomes		
1. Regional Landscape Planning	<ul> <li>Multiple, interacting landscape elements are planned as a network and interconnected spatial system</li> <li>Local planning is understood within a regional context</li> </ul>		
2. Landscape Patterns Shaping Ecology	<ul> <li>Natural landscape patterns foster and protect ecological processes and biodiversity</li> <li>Natural patches of vegetation, connecting corridors, and riparian and coastal areas are conserved at a regional and local scale</li> </ul>		
3. Landscape Patterns Shaping Communities	<ul> <li>Natural landscape patterns and ecological processes shape regional land-use and community planning</li> <li>More complete and sustainable communities are shaped by connected parks and greenways, natural areas and cultural landscapes</li> </ul>		
4. Community Resilience	<ul> <li>More responsive climate change adaptation and mitigation addressing flooding, invasive species, sea level rise, warming, and reductions in GHG emissions</li> <li>Management of ecosystem services to support communities including storm-water management, food and water security, heating and cooling, and economic and cultural vitality</li> </ul>		
5. Interconnected and Multi-Functional Spaces	<ul> <li>Parks, trails and natural open spaces can perform multiple ecological functions more sustainably (Pg. 24 HGNP Primer Report)</li> <li>Municipal public lands and infrastructure investments are more strategically aligned with Regional Plan and HGNP objectives</li> </ul>		

The outcomes above will help advance multiple Regional Plan objectives for sustainable growth management and complete communities by using open space conservation to align related service delivery objectives including: settlement and community design, strengthening the Regional Centre, transportation and mobility, economic development, culture and heritage, and municipal service delivery. A core goal of the HGNP is to advance HRM's development and conservation objectives in balance.

The HGNP will help achieve:

- More rational and strategic park and public land investments, acquisitions and divestitures;
- Better understanding of the trade-offs of conserving open space and developing lands;
- Better managed data and mapping to guide more evidence-based decision-making;
- More integration between park and trail planning, and infrastructure and land-use planning;
- Better spatial and functional understanding of landscape connectivity;
- More integrated and collaborative inter-government and multi-sector open space planning and land management; and
- More clarity for land-owners and developers for conserving open space through development processes and land management.

March 23, 2017

Generally the directions address open space conservation in the context of the following (integrated) areas:

Ecology

- Habitat, biodiversity, landscape connectivity and corridors
- Sensitive landforms
- Water quality and quantity
- Riparian areas and wetlands
- Flood and sea-level rise protection

#### Working Landscapes

- Mining and aggregate extraction
- Forestry
- Food Security and Agriculture
- Tourism and Scenic Resources
- Harbours and Land Extensive Industries
- Linear Infrastructure

#### Recreation & Mobility

- Multifunctional and connected parks and open spaces
- Natural areas and ecosystem integration
- Public realm programming, management and planning

#### Community-Shaping

- Regional planning and urban growth management
- Serviced urban communities
- Rural Centres

#### Cultural Landscapes

- Culture & Heritage Priorities Plan
- Integrated land-use and conservation planning
- Awareness and collaboration

#### Completing the Plan

With Council's approval of the recommendation in this staff report, the final phase of the HGNP development will commence.

#### Next Steps and Timeline

Following the CPED Standing Committee and Regional Council direction to proceed, the following final components will be completed:

Phase 3 Halifax Green Network Plan – Final Plan			
COMPONENTS		TIME-LINE	
Communit	y and Stakeholder Engagement		
-	Public meetings and online consultation	April - May	
-	Stakeholder meetings		
-	Communication and information		
-	Internal HRM engagement		
Final Draft Plan			
-	Implementation actions and strategies	April - May	
-	Mapping		
-	Regional Watershed Advisory Board review		
-	Writing and document review		
Plan Approval			
-	Community Planning & Economic Development	June	
	Standing Committee		
-	Regional Council		

#### FINANCIAL IMPLICATIONS

The Halifax Green Network Plan Project is funded under the current 2016/17 Capital budget as follows:

- \$166,244.86 from CDE00105, and
- \$86,301.14 from CDG01283

The approval of this staff recommendation will not require any new budget resources to complete the Plan. Financial resources for the future implementation of the Plan, once adopted by Regional Council, will be brought forward for funding through future capital budget approvals and through future operating budget envelopes.

#### **RISK CONSIDERATION**

There are no significant risks associated with the recommendations in this Report. Consideration was given to operational, financial, and environmental risks.

#### COMMUNITY ENGAGEMENT

Two phases of region-wide community engagement have been conducted since May 2015. The input received from residents, community and industry groups, and provincial government interests have been factored into the preparation of the directions under the Halifax Green Network Primer. With Council's approval, the Primer will be used as the basis for the next phase of engagement for the development of detailed implementation directions and final draft Plan.

#### ENVIRONMENTAL IMPLICATIONS

The HGNP directly addresses a number of environmental an ecological objectives in the Regional Plan and will establish strategic policy support and implementation actions for addressing multiple environmental issues including water resource management, landscape fragmentation and ecological loss, climate change adaptation and mitigation, storm-water management and flood mitigation, heat regulation in urban landscapes, food security, coastal zone management and habitat protection.

#### **ALTERNATIVES**

- The Committee could recommend that Halifax Regional Council approve the directions in the Halifax Green Network Plan Primer with adjustments. Substantial alteration of the principles, core concepts and planning directions would not be in alignment with the findings to date and would require an adjustment to the time-line presented in this staff report.
- 2. The Committee could recommend adjusted next steps and process. This would have implications on the time-line for the completion of the final HGNP.

#### **ATTACHMENTS**

Attachment A - Halifax Green Network Plan Primer Attachment B - Halifax Green Network Plan State of the Landscape Report Summary Attachment C - Summary of Planning & Implementation Directions

A copy of this report can be obtained online at http://www.halifax.ca/commcoun/index.php then choose the appropriate Community Council and meeting date, or by contacting the Office of the Municipal Clerk at 902.490.4210, or Fax 902.490.4208.

Report Prepared by: Holly Richardson, Acting Program Manager Energy & Environment, 902.490.3665

ORIGINAL SIGNED

Report Approved by:

Bob Bjerke, Chief Planner and Director, Planning and Development,902.490.1627

# HALIFAX GREEN NETWORK PLAN

# Halifax Green Network Plan Primer

March 2017

#### CONTENTS

Introduction	2
Plan Purpose	3
Planning Context	3
How Will the Plan Be Used?	5
How Did We Get Here?	6
What Have We Learned?	7
Vision, Principles, and Core Concepts	18
Vision for the Green Network	19
Guiding Principles	20
Core Planning Concepts and Functions	21
The Green Network	26
Ecology	28
Working Landscapes	34
Recreation + Mobility	36
Community Shaping	42
Cultural Landscapes	44
Implementation	18

Prepared for Halifax Regional Municipality

# ΗΛLΙϜΛΧ

Prepared by O2 Planning + Design Inc.

02



# Introduction

Halifax Regional Municipality (HRM) benefits from the full spectrum of open spaces ranging from local neighbourhood parks to regional parks to wilderness areas. These open spaces function as the foundation for a sustainable HRM. The Halifax Green Network Plan (HGNP) will build upon these incredible natural assets to promote long-term sustainability and to meet present and future ecological and community needs.

The HGNP expands on the traditional approach to open space planning, which tends to focus primarily on recreation and ecology, to include working landscapes, community shaping and cultural landscapes. These five theme areas underpin the following document by informing the analysis, core concepts and direction that will be refined further in the final HGNP.

# **PLAN PURPOSE**

Open spaces are interconnected and interdependent. Actions in one area can have multiple impacts in others. Open spaces offer multiple benefits when they are planned for, well-managed and considered holistically but these benefits can degrade or disappear if spaces are not maintained or protected from development. The HGNP will define an interconnected open space system, highlight ecosystem functions and benefits, and outline strategies to manage open space. Specifically, the HGNP will propose land management and community design directions to:

- » Maintain ecologically and culturally important land aquatic systems
- » Assist in the sustainable use of natural resource land and economically important open space
- » Study, define and plan for lands suited for parks, corridors and greenspaces

This document is structured in the following manner:

- » Introduction: provides the planning context and a description of the process creating the plan, including a landscape value analysis and a summary of key issues and challenges
- » Vision, Principles + Core Concepts: provides the foundational statements and concepts that guide the HGNP
- >> The Green Network: provides the objectives, direction and maps to plan, manage and sustain the Green Network
- Implementation: Summarizes initial implementation directions that will be expanded in the final HGNP (e.g. municipal planning strategy policies, land use bylaw requirements, parks planning and resource planning)

# **PLANNING CONTEXT**

## **The Regional Plan**

The Regional Plan's vision, principles and policies provide overarching guidance and direction for the HGNP. This guidance emphasizes the need to preserve and protect open space, wild areas, natural beauty and sensitive environmental areas as well as cultural, historic and natural resources. This is accomplished by supporting development patterns that promote a vigorous economy and public investment, while making effective use of land, energy, infrastructure, public services and facilities.

## **Municipal Interests**

Halifax Regional Municipality's open space management interests relate to three key aspects of municipal responsibility – public service delivery, resource conservation and community shaping.

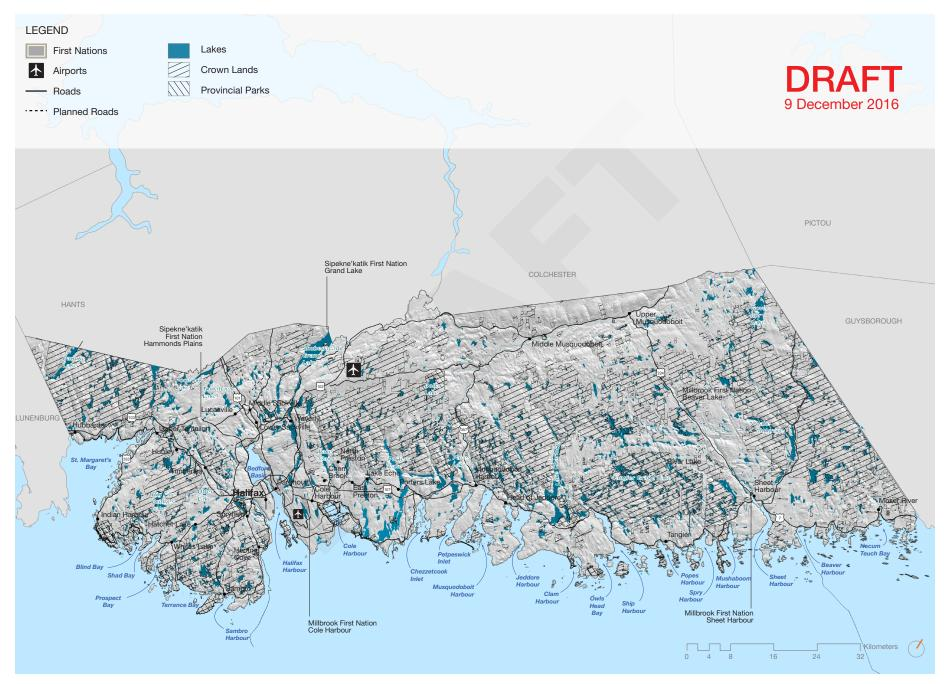
- **» Public Service Delivery:** HRM delivers multiple services, including transportation and recreational infrastructure, to meet the diverse needs of its citizens
- » Resource Conservation: The many tools available to a municipality, including planning strategies, zoning, subdivision regulations, development agreements, public ownership, collaboration and stewardship, all help HRM manage land and influence open space conservation.
- » Community Shaping: Land-use planning, together with strategic investments in open space, promote healthy communities with clear identities that lead to sustainable growth management

### **Jurisdictional Considerations**

The HGNP is fundamentally based on an ecosystems-based approach to landscape planning and open space management. The sustainability of Halifax's open space system relies on essential natural and community-based flows and connections across the green network, and across land types and tenures. The implementation of the HGNP will require a deliberate set of voluntary and regulatory mechanisms working together to advance objectives for open space conservation, sustainable growth management and land-use, and integrated resource management. The Municipality is committed to this approach as established in the Halifax Regional Plan. Given the complexity of land-ownership and the cross-functional interests in open space use and conservation, integration and collaboration is essential while respecting jurisdictions and cross-sectoral interests.

The HGNP shares the vision of the Province of Nova Scotia to ensure the principles of sustainable development are applied to land-use planning and resource management. This includes the Province's eco-systems-based natural resources strategy "The Path We Share" which aligns well with the objectives of the HGNP with respect to restoring a sustainable balance of environmental, economic, and social values through shared-stewardship and collaboration. The objectives and actions under the Province's "Our Parks and Protected Areas" strategy are also important to the overall implementation of the HGNP and play a key role in conserving a region-wide system of open space. With respect to Crown-owned lands the HGNP acknowledges that development activities and management efforts are the exclusive jurisdiction and authority of the Province of Nova Scotia which by law will supercede the HGNP and Municipal interests in conserving broad-scale ecological systems that pass over Crown-owned lands. The Provincial Department of Natural Resources (and others) such as Environment, Energy, Agriculture and Fisheries, Communities, Culture and Heritage and Aboriginal Affairs have explicit authorities and mandates that will require voluntary collaboration and partnership between government levels and Departments to participate in the implementation of the HGNP for the advancement of mutual objectives. The HGNP recognizes and respects these jurisdictions and will focus on collaboration, shared stewardship and integrated efforts to implement areas of mutual benefit.

## Map 1: Study Region



## HOW WILL THE PLAN BE USED?

The HGNP will inform regional planning strategies, local municipal planning strategies, other planning initiatives, land use bylaws and park planning to guide decision-making and shape communities. It will also function as a voluntary resource for other levels of government to enable coordinated open space conservation and land management across jurisdictions. In particular, the HGNP will be used by the following organizations and stakeholders to maintain, expand and enhance the region's open space network:

- » Council: decision-making and liaising with constituents
- » Municipal Staff: Developing policy and recommending regulations to Council; informing conservation design subdivision, and parks, trails and public lands; and negotiating open space through conservation subdivision design.
- » Other Levels of Government: informing cooperation and collaboration
- » Aboriginal Communities: collaborating and sharing knowledge
- » Non-Government Organizations: guiding stewardship, management, partnerships and collaboration
- » Developers: accessing data and information to help shape projects
- » The Public: informing discussions, partnerships, and stewardship efforts.

## **HOW DID WE GET HERE?**

To begin, the project team examined trends and best practices in open space planning to ensure that the HGNP is current and reflects the latest thinking. The HGNP is also founded on the extensive analysis of the values that the general public attaches to the natural and cultural environment. In addition to this analysis, the plan process also examines the issues that confront the Municipality in the interaction between the natural and built environment which require management action.

Public engagement provided important insight throughout the plan process, including informing the State of the Landscape Report, Cultural Landscape Framework Study and Geodesign. Together, with the public engagement, these studies provide the analysis that functions as a foundation of the draft direction presented here.

Trend & Best Practice Analysis

Value Analysis Ecological, Working Landscapes, Socio-cultural

Public Engagement Phase 1

State of the Landscape Report

Cultural Landscape Framework Study

Public Engagement Phase 2

Geodesign

Public Engagement Phase 3

Plan Drafting Current Stage

Plan Finalization Future Stage


# WHAT HAVE WE LEARNED?

## **Landscape Values**

This plan has been developed under the tenet of **keeping healthy areas healthy** while at the same time, allowing and supporting appropriate growth and development.

The HGNP was prepared using a combination of region-wide mapping and analysis, together with public consultation and input. Important ecological, socio-cultural and working landscape values (see **Maps 2-4**) were summed by theme and the cumulative total was also mapped to identify areas of multiple overlapping values (see **Map 5**). Stakeholder workshops were held to review and discuss the results of this analysis and their input is reflected in the mapping.

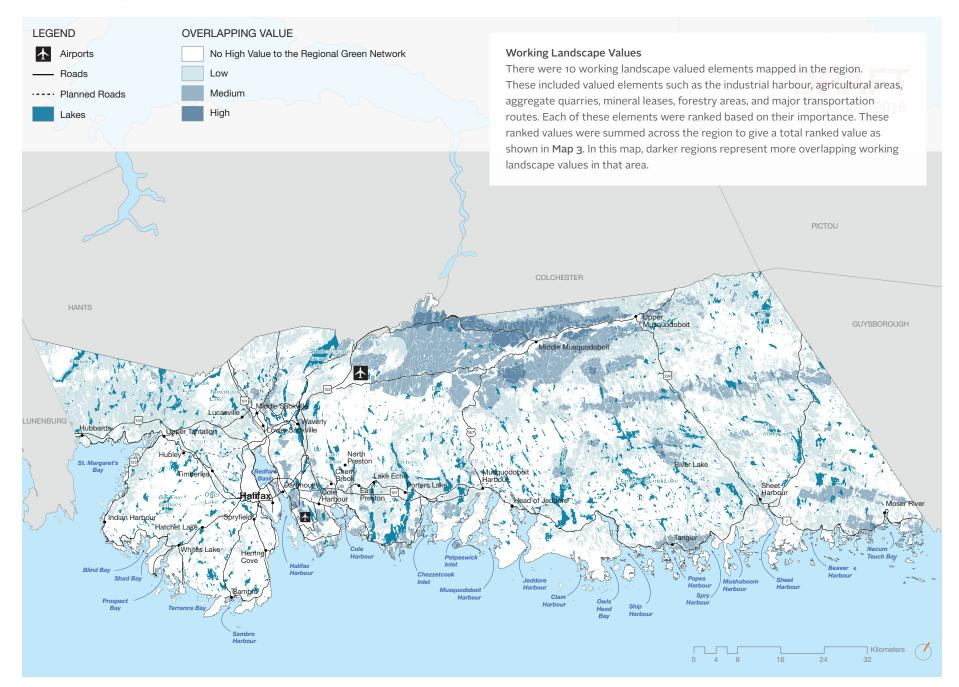
Open space values are mapped across the entire region and are available in GIS format with a high degree of spatial resolution. This information can be referenced by planners, landowners and development proponents to better inform land-use changes, decision-making and design. Wherever feasible, the impacts of development on areas with high open space values should be avoided or mitigated.



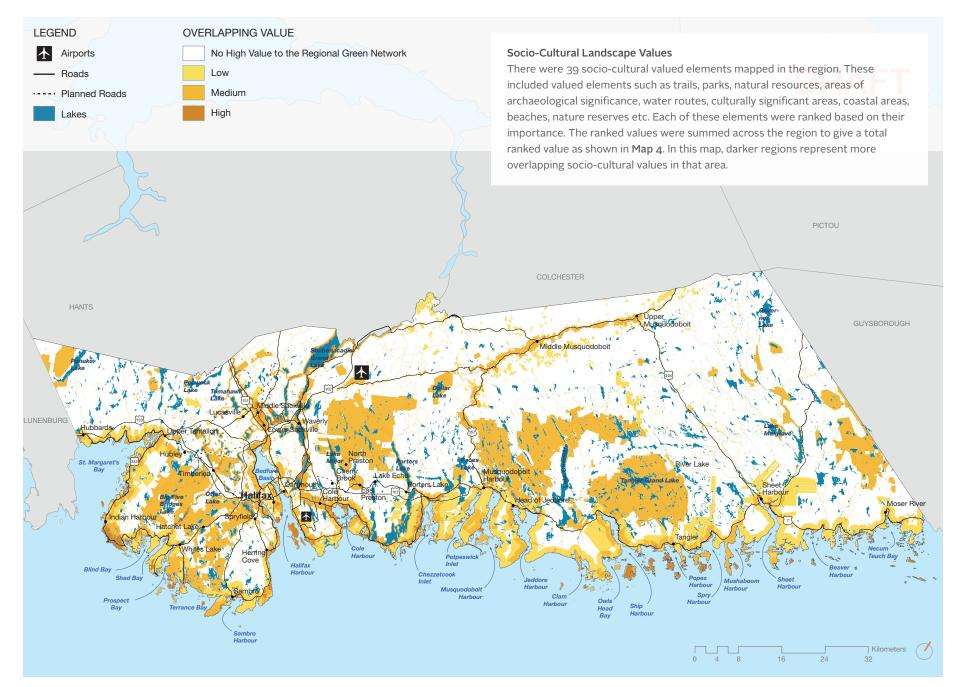
#### Map 2: Ecological Landscape Values



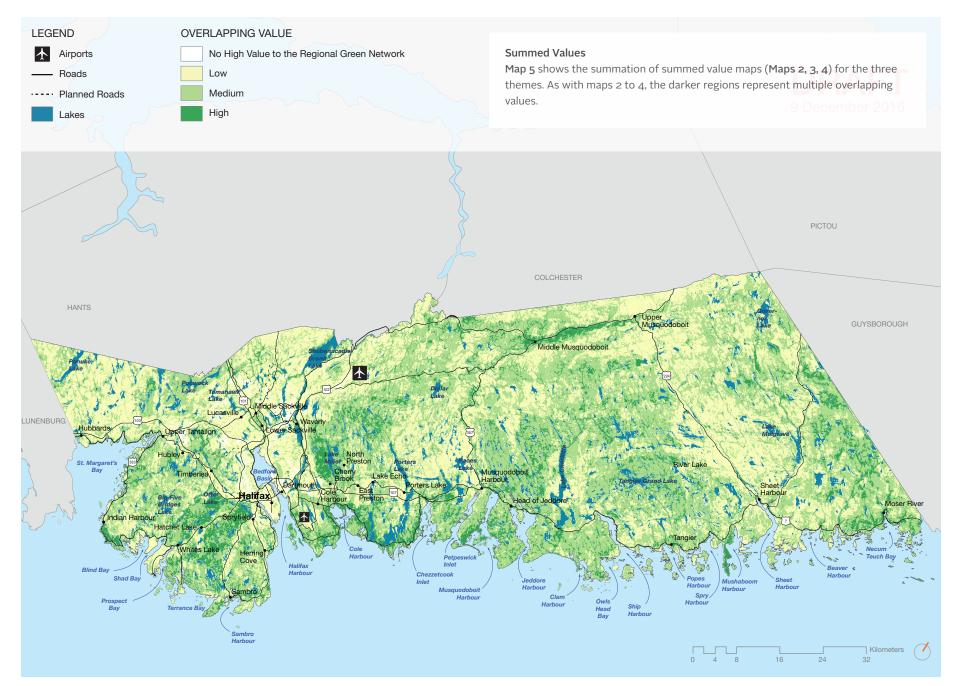
#### Map 3: Working Landscape Values



### Map 4: Socio-Cultural Landscape Values



## Map 5: Summed Values





## **Issues + Challenges**

In addition to understanding regional values, the HGNP process includes extensive research into the current issues and challenges facing the region from multiple perspectives: **Ecology**, **Working Landscapes**, **Recreation + Mobility**, **Community Shaping** and **Cultural Landscapes**.

The issues and challenges highlighted in this section helped to frame the HGNP and provide important background information and insight to inform the draft objectives and directions for each theme area. This level of analysis and understanding of the local context is an essential step in creating a strong, multifunctional and connected green network throughout HRM.

## **ECOLOGY: Issues + Challenges**

From an ecological perspective, HRM is facing the following issues and challenges:

#### **Ecological and Wildlife Connectivity**

- » Fragmented wildlife populations, lost or degraded habitats and restricted movement
- Development perforating and disturbing intact native vegetation and leading to invasive species
- » A lack of comprehensive habitat and biodiversity inventory data and few monitoring programs
- » Highways, developed areas, a growing urban population and transportation systems disrupting wildlife and ecosystem connectivity

#### **Climate Change**

- Potential increased flood risk as storm intensity and frequency increases due to climate change
- » A robust green network resilient to climate change impacts (e.g. species' range shifts, natural disturbance increases, like fires, pest outbreaks)
- » Isotatic rebound (rising land that was initially sunken as a result of ice sheets during the last glacial period) along the coastline
- » Maintaining natural carbon sinks (e.g. green spaces, coastal wetlands)

#### **Landform Risk**

» Steep slope instability due to development and disturbances on or near the slope

#### **Coastal Development**

- » Competing uses along coastlines
- » The need to support healthy coastal ecology

#### **Growing and Maintaining the Urban Forest**

- » Urban streets with few or no trees and an aging canopy
- » Wildlife populations in urban areas rely on the food, shelter, space and connectivity provided by small patches of urban forest, which are disappearing
- >> Tree maintenance and planting to improve air quality, regulate surface temperatures and improve well-being

#### Water Quality

- » Contamination risks to overall water quality
- » Contamination of aquifers and groundwater due to permeable soils and a shallow depth
- » Drinking water sourced from unprotected lakes
- » Water table depletion when demand exceeds sustainable yield
- » Salt water intrusion along parts of the coast

#### Wetlands and Riparian Area Pressures

- » Narrowed, damaged or lost riparian zones
- » Provincial protection omits smaller or constructed wetlands
- » Some development in wetland areas (e.g. small linear development, emergency measures) may not require Provincial approval
- » Damaged or lost wetlands during development

#### **Species at Risk and Sensitive Wildlife**

» Lack of a detailed habitat inventory to locate the habitats of species at risk.



## WORKING LANDSCAPES: Issues + Challenges

From a working landscape perspective, HRM is facing the following issues and challenges:

#### **Mining Impacts**

- » Further gold mining can create environmental challenges
- » Can be incompatible with other land uses and unwelcome close to settlements
- » Can alter the visual character of the area and generate conflicts with other land uses
- » Can have adverse impacts on waterways and ecosystems

#### **Forestry Management**

- » Forestry remains important to rural areas and this industries future requires consideration
- » Negative perceptions of clear cutting
- » Potential climate change impacts causing disturbance (e.g. pests, fire, storm impacts) and impacting composition and productivity

#### **Agricultural Sustainability**

- » Much of the food consumed within HRM comes from distant sources
- » Local food production has declined since the 1960s due to urban development
- Last remaining concentration of productive soils in the Region, located in the Musquodoboit Valley, remains vulnerable due to the demand for other uses and climate change impacts

#### **Tourism Potential**

- » Visually degraded landscapes (e.g. industrial uses, sprawl development)
- » Underdeveloped rural tourism infrastructure
- » Balance between resource extraction and tourism

#### Harbour Industry Preservation

- » Vulnerability of the working harbour to the impacts of climate change
- » A compromised function for industrial harbours as a result of recreational uses (e.g. sea kayaking), mixed-use developments, parks and trails

#### Industrial Areas and Business Park Expansion

Limited consideration for landscape ecological priorities in industrial and business park design

#### Linear Infrastructure Potential

- » Vehicle focus instead of multiple modes and open space considerations
- » Conflict between large transportation hubs and open space priorities (e.g. noise impacts)
- » Single-purpose utility corridors
- » Creates unintended corridors for the movement of wildlife and invasive species



## **RECREATION + MOBILITY: Issues + Challenges**

From a recreation and mobility perspective, HRM is facing the following issues and challenges:

#### Land Inventory

- » Some small and isolated parks with limited recreation and conservation functionality
- » Limited opportunities to acquire parks beyond acquisition or subdivision
- » Lack of methods to prioritize land acquisitions, which leads to competition for limited resources when purchasing land
- Some communities are under-served while others are well-served
- » Lack of legislative authority to acquire park dedications or cash-in-lieu outside of the subdivision process
- » HRM can't obtain additional park land or improvements for development such as multiunit buildings that do not include subdivisions or consolidations because of a lack of legistlative authority
- » Need for increased municipal and provincial collaboration on open space planning and legislative amendments.

#### Limited Public Access and Network Gaps

- » Limited access to coastal and inland waters
- » Gaps in access to the open space network
- » Partnerships needed to increase access to strategic Provincially-owned land

#### **Development Impacts and Trends**

- » Connections are often lost to development
- » Growing demand for new facilities and reduced resources
- » Aging park infrastructure

#### Programming Challenges

- » Limited resources to manage current assets
- Difficultly developing and managing multiple small and isolated parks
- » Providing all residents with equitable opportunities to connect with nature
- » A lack of awareness of existing connections to natural areas at a regional or community scale
- » Over used community and regional scale parks stresses the natural ecosystem, creates traffic congestion and reduces program effectiveness
- » Balancing competing priorities for the function and design of parks (e.g. dog parks vs. outdoor play structures vs. natural areas)
- » A lack of comprehensive planning and management of regional parks
- The existing parks classification system does not place enough emphasis on network connectivity, ecological conservation, access to outdoor recreation opportunities and access to nature
- The existing park land classification system does not place enough emphasis on service levels based on park type, density and access/distance

#### **Mobility Challenges**

- » Integration between the green network and the transportation network
- Creating a complete active transportation network for commuting and recreation



## **COMMUNITY SHAPING: Issues + Challenges**

From a community perspective, HRM is facing the following issues and challenges:

#### **Creating Community Character**

» A loss of community identity when growth occurs without responding to the landscape

#### **Limited Connectivity**

- » A disconnected, incomplete or insufficient network
- » New development may inhibit public access to recreational amenities, such as shorelines and lakes
- Some communities lack comfortable, wellconnected trails, internal sidewalks and walkways

#### **Planning Challenges**

- » Lack of information and analysis at a regional level has impeded efforts to protect natural corridors, retain recreational corridors and conserve heritage resources from development
- » Need more focused secondary planning to guide the growth of rural growth centres
- » Lack of rural planning focus and community shaping in rural growth centres
- » Need for integrated regional landscape planning and local planning for open space connectivity and ecosystems conservation

#### **Growth Pressures**

- » Additional demand and stretched resources as a result of growth and densification
- » Increased amount of hard and impermeable surfaces
- > Conflicts between environmental sustainability and recreational amenities
- Some small rural communities are growing whereas others are declining
- » In rural areas, environmental functions may be vulnerable to land development practices



## **CULTURAL LANDSCAPES:** Issues + Challenges

From a cultural landscape perspective, HRM is facing the following issues and challenges:

#### A Multi-faceted and Complex History

- > A unique and diverse landscape with a multifaceted history of human habitation dating back over 10,000 years
- » Difficulty in proving title to traditional settlement lands

#### Lack of a Process to Preserve Cultural Landscapes

- » Lack of a comprehensive inventory of cultural assets
- » Lack of a targeted research program to understand the significance and character of urban and rural cultural landscapes
- > Conservation policy currently focuses on built heritage with a lack of consideration for broader cultural landscapes
- » Rural-to-urban and urban-to-rural migration can result in a lack of knowledge about how people inhabited and shaped rural landscapes
- » Sporadic identification of significant landscapes
- » Need for better engagement and involvement with founding cultures, including Mi'kmaq and African Nova Scotians

#### **Preservation of Intangible Culture**

» Aging population and loss of traditional skills and practices

#### **Development Impacts and Pressures**

- » Residential and commercial development and redevelopment pressures
- >> Development and/or alterations to shorelines
- » Impact on heritage sites and cultural landscapes by incompatible neighbouring development
- Loss of open space to urban institutional development including parking (e.g. Dartmouth Commons)

#### Threats to Shorelines and Coasts

- » Climate change threatening coastal resources
- » Loss of traditional access points to the shoreline
- >> Undermining of recreation and heritage resources along urban lakes and waterways through degradation

#### **Built Heritage Preservation**

- » Closure and/or abandonment of significant buildings or sites
- » Preservation and/or improvements needed for significant built resources
- » Loss of historic building stock and heritage districts
- Loss of historic infrastructure connecting communities to the environment (e.g. fishing weirs, community docks)
- » Declining rural economies threaten significant landmarks

#### What is a "Cultural Landscape"?

The HGNP utilizes the Parks Canada, National Historic Sites Directorate definition that identifies Cultural Landscapes as "geographical terrains which exhibit characteristics of or which represent the values of a society as a result of human interaction with the environment. A Cultural Landscape is any geographical area that has been modified, influenced, or given special cultural meaning by people."





# Vision, Principles, and Core Concepts

This section provides the foundational statements that guide the objectives and directions to advance the HGNP.

# **VISION FOR THE GREEN NETWORK**

HRM will build an **interconnected open space network** with multiple ecological, recreational, socio-cultural and economic functions to shape sustainable, resilient human and ecological communities.



HRM's open space success is rooted in **public involvement and multi-sector collaboration** to ensure long-term enjoyment, ecological stewardship and regional vitality.



HRM's open space will continue to offer citizens **healthy**, **productive**, **beautiful and enjoyable spaces** for future generations.

# **GUIDING PRINCIPLES**

#### Interconnected

» To link open spaces, physically and visually, across land and water to sustain ecological functions, regional identity, recreational opportunities and quality of life

### **Grounded in Science**

 To anchor decisions in science, including conservation biology, landscape ecology and the social sciences.

#### **Sustainable**

- » To guide, shape and support complete communities.
- » To protect important ecological, cultural, recreational and working landscapes.
- » To conserve the unique landscape characteristics of the region that support the economy.

### **Context Sensitive**

- » To supply a diversity of open spaces to meet current and future demand.
- » To provide access to land and water tailored to local conditions.
- » To offer recreation and active transportation service that respects the unique cultural and ecological context while meeting specific citizen needs.

## Coordinated

- » To collaborate with citizens, organizations, private investors and landholders for more coordinated management and investment in public and private land.
- To align with and shape plans and policies to ensure the HGNP is supportive, complementary and impactful.
- » To engage with citizens, including Aboriginal communities, on green network planning locally and regionally.

#### Versatile

- » To manage an open space network with multiple environmental, ecological, recreational, cultural and economic opportunities and benefits.
- » To create a flexible and adaptable open space network that supports:
  - Complete Streets and Greenways
  - Trends in Green infrastructure e.g. LEED
  - » Natural Habitats and Capital
  - » Recreation and Leisure
  - » The Economy
  - » Agriculture
  - » Storm water management
  - » Source water protection
- To use the open space network to strengthen the Region's resiliency and adaptability to climate change, flooding, economic fluctuations and other changing conditions.

## Stewardship

- » To ensure the long-term stewardship of open space as a vital community and regional asset.
- » To work with other levels of government, including First Nations governments and Aboriginal organizations, to help advance matters of common open space interest.

## Inclusive

» To distribute and manage public open spaces in an effort to provide opportunities for all residents to enjoy nature and the outdoors within easy access of their homes and workplaces.

## Equitable

» To balance the public interest with those of land owners.

# CORE PLANNING CONCEPTS AND FUNCTIONS

The HGNP integrates several key open space functions to provide a balanced approach to conservation, growth and development. The following core concepts form the framework to achieve this balance. Each core concept provides a lens to guide decision making and anchors the objectives and directions outlined in this document in a consistent approach.

#### **Concept 1: Regional Landscape Planning**

By defining the regional green network in the HGNP, further local planning exercises and initiatives can define and conceptualize their contribution to that larger regional network.

#### Concept 2: Landscape Patterns Shaping Ecology

Richard Forman (1995) established this language and approach to describe landscape patterns at a regional level to ensure healthy ecological processes.

#### **Concept 3: Landscape Patterns Shaping Communities**

This core concept involves the identification of important local landscape features and cultural landscapes to shape community development in a manner that respects these features and landscapes.

#### Concept 4: Community Resilience

Adaptation to climate change and community resilience is an important function of the open space system and requires consideration at every stage of the open space planning process.

#### **Concept 5: Interconnected and Multifunctional Spaces**

Open spaces can serve multiple functions related to the five theme areas. This multi-functionality is important in creating an interconnected network that meets the needs of HRM, its citizens and the environment.



## **Concept 1: Regional Landscape Planning**

HRM is a complex area with multiple interacting elements and processes; because of this, analysis must consider not only the local scale, but also the broader regional landscape context. To recognize this complexity and provide direction for the plan, valued landscape elements were mapped (see Maps 2 -5) and analyzed at the regional scale under five themes: **Ecology**, **Working Landscapes**, **Recreation + Mobility**, **Community Shaping** and **Cultural Landscapes**.

## Concept 2: Landscape Patterns Shaping Ecology

At a regional level, Richard Forman's (1995) "Indispensable Landscape Patterns" provides a structure to support an ecologically viable landscape and is a core underlying concept of the HGNP. The following landscape patterns are closely linked to important ecological processes and should be maintained throughout HRM:

- » Large Patches of Natural Vegetation: These areas are separate from human settlement and support habitat and species diversity as well as natural processes, such as: the hydrological (movement of water on, above and below the Earth's surface), biogeochemical (chemical movement through the earth and air) or nutrientcycling (movement of matter into living organisms) processes
- » Corridors: These connect large patches and other landscape patterns in the form of wide corridors to support natural processes and wildlife movement
- » Riparian/Coastal Areas: These are vegetated corridors, which also function as buffers along major streams, rivers and coastal environments, to support species movement, erosion control, water quality, habitat and natural processes
- » Stepping Stones: These are small natural vegetation patches through altered landscapes to support habitat and animal movement and natural processes



Landscape Patterns Shaping Ecology: Regional Scale

## Concept 3: Landscape Patterns Shaping Communities

At a local level, landscape patterns provide the foundational structure for the sustainable growth and enhancement of settlement and developed areas (communities, business parks, etc.). Many of these elements have similar names to Concept 2 and as a result demonstrate how regional landscape patterns apply locally to shape communities. These elements include:

- » Edges: Large naturally vegetated areas and shorelines that contain and separate settlement areas
- » Wedges: Large naturally vegetated lands that penetrate settled areas and connect communities to the broader natural landscape and ecosystem
- » Patches: Important patches of open space and water (e.g. parks) distributed within communities that can function as 'stepping stones' for wildlife across developed areas
- » Corridors: Linear open spaces that provide essential pedestrian and cycling connections and recreation opportunities throughout communities
- » Cultural Landscapes: Areas with a distinct landscape, that can take any shape, that provide a recognizable character and cultural identity reflecting the human interaction with the land over time

## **Concept 4: Community Resilience**

Open space will play an increasingly important role as we adapt to changing climate and take measures to mitigate its impact. Climate change management is an important outcome of the HGNP because it supports behaviours that limit environmental impact and provide an open space conservation solution for adapting to and mitigating climate change effects.

Open spaces help build economic resilience both directly and indirectly. Directly, by providing working landscapes, as addressed in this plan, most notably for resource extraction and tourism. They also create spaces for local commerce, such as markets, and their programming, planning, and maintenance result in increased jobs and opportunities. Indirectly, open spaces create attractive and healthy communities to live, invest and work in.

Open spaces also improve a community's physical, psychological and social health. They provide areas of respite, public gathering and celebration, in addition to connecting citizens with their history and culture while improving public health. Overall, open spaces improve liveability, contribute to social cohesion and increase local pride, which improves overall community resilience.



Landscape Patterns Shaping Communities: Local Scale

## Concept 5: Interconnected and Multifunctional Spaces – Open Space Functions

The HGNP provides an interconnected network of open spaces across the region. The development of the plan leverages the integrated and multifunctional nature of many areas, since there are few instances where open spaces do not provide multiple functions. For example, open spaces can provide wildlife habitat and landscape connectivity, help shape communities, provide recreational opportunities and protect important water resources.

The chart to the right outlines the multitude of functions that open spaces provide organized by the five themes: Ecology, Working Landscapes, Recreation + Mobility, Community Shaping and Cultural Landscapes.

## **ECOLOGY**

Natural systems that support plant, animal and human life.



**Biodiversity:** Open space includes habitats for terrestrial and aquatic native plants and animals to help ensure regional biodiversity is maintained.

Landscape Connectivity: The connectivity of habitat and ecological flows throughout the region (large patches of natural vegetation, linear corridors and stepping stones) is critical to the



Water Management: Open space helps protect source waters, reduce flood risk and encourage the recharge of aquifers by providing water storage, purification and infiltration opportunities.

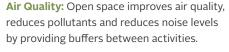
long-term viability of species and ecosystems.



#### Climate Change Adaptation and Mitigation:

Open space helps reduce the impacts of floods by regulating storm water runoff, stabilizing micro-climates, reducing wind effects, limiting the urban heat island effect (hard surfaces in urban areas retain heat and causes air temperatures to rise) and mitigating other effects of climate change.





**Risk Mitigation:** Open space can minimize environmental risks (e.g. through slope stabilization, floodway protection and repurposing contaminated sites).



**Urban Forests:** The tree canopy contributes to a healthy and attractive community. Benefits include shade, pollution mitigation, habitats and beauty.

# WORKING LANDSCAPES

Open spaces that support economic activity.



**Food Production:** Open space provides opportunities for food production through rural agriculture and urban agriculture (e.g. community gardens, vegetable plots, bee keeping).



Fibre Production: Large areas of the region provide important fibre and woodlot opportunities.



Natural Resource Production: Aggregate and minerals are essential to the regional economy and are extracted in select locations.



**Tourism:** Scenic landscapes, recreational spaces, trails and scenic byways support an economically important tourism sector. Open space also functions as tourism destinations.



Waste Management: Open space waste management includes landfills, brownfield site reclamation and composting, recycling and biofuel facilities.

## **RECREATION + MOBILITY**

Places we go for fun, engagement with nature and active living/mobility.



Recreation: Open spaces can accommodate active and passive sport and exercise, as well as outdoor recreational pursuits, such as running, cycling, canoeing/kayaking and walking.



Health + Wellbeing: Open spaces provide active living opportunities, access to fresh air and fosters spiritual wellbeing through outdoor contemplation and social connections for people of all ages and abilities.



Active Transportation: Well-connected, high quality trails and pathways encourage active transportation modes and provide for more sustainable transportation choices.



Learn and Play: Open space provides unique opportunities to learn about environmental processes and cultural and heritage features in addition to being integral to the mental and physical development of children.

## **COMMUNITY SHAPING**

Places we live, work and play.

1

#### **Community Shaping and Identity:**

Open spaces and landscapes can define community edges, shape desired/sustainable settlement and development patterns and contribute to a sense of place.



#### Community Building and Celebration:

Open spaces acts as gathering spaces that facilitate social interaction. Spaces created and/or managed in partnership with citizens and organizations to foster a sense of identity and ownership. Public open space also provides opportunities for festivals, fairs and civic celebrations of all sizes.



Asset Quality: Well-designed parks, greenways and public spaces together with natural scenery create stimulating and beautiful communities and contribute to both cultural and natural heritage.

Public Comfort and Safety: Green spaces and green streets moderate temperatures and provide shelter. Trees and open spaces also support public safety by contributing to a vibrant public realm, instilling a sense of ownership and providing transitions between land uses. Well-designed open spaces can help create safer streets for pedestrians and drivers.

## **CULTURAL LANDSCAPES**

Places that connect us to history and help define HRM's diverse culture.



#### **Cultural and Historical Significance:**

Cultural landscapes create a sense of identity and place. They connect the past with the present, help us understand cultural evolution and natural heritage, provide community character and represent a resource for economic development through tourism.



Aboriginal Significance: The First Nations and Aboriginal communities have had a fundamental role in the evolution of HRM's cultural landscapes from the numerous Mi'kmaq names, to the sites and artifacts that allow us to understand pre-contact unwritten history. The Mi'kmaq concept of Netukulimk, which celebrates the cultural and spiritual connection between the natural and human environment provides a valuable perspective through which to view the balance between conservation and development.



# The Green Network

Halifax Regional Municipality is fortunate to have extensive, well connected, naturally vegetated and biodiverse landscapes. In comparison with other jurisdictions of comparable size and population, HRM is one of the most ecologically intact areas in the country. To maintain and enhance this open space network, this section defines objectives and provides direction. These directions will guide the application of the HGNP together with the implementation tools summarized in section 4. The final HGNP will refine the directions provided in this section to guide the planning, procedures, partnerships and decisionmaking processes to manage, improve and expand HRM's open space network. This direction is provided by theme area: **Ecology, Working Landscapes, Recreation + Mobility, Community Shaping** and **Cultural Landscapes**.

#### Each of these theme areas contain the following:

**Objectives:** These are a series of directive statements tailored to the theme area that links the plan's vision and guiding principles with the directions. These objectives respect the Regional Plan's direction and reflect the results of the analysis, research and public engagement undertaken to create the HGNP.

**Directions:** This section provides initial directions tied to the objectives for each theme area. Each of these directions falls into one of the following categories:

- E Elaborated in HGNP
   IPP Informs policy and planning
   IEP Informs existing processes
   DW Direct future project work
- SI Supports initiatives
- GD Guides data

**Maps:** The maps provided in this section and their supporting data bases, work with the directions to inform the planning of the green network. **Map 6: Ecological Areas** highlights key directions for implementation as well as the significant areas to maintain and manage. Using map 6 as a foundation, **Map 7: Water Security Area**, **Map 8: Recreation Network** and **Map 9: Cultural Landscapes** highlight additional important areas and connections to define and manage.

Taken together, these objectives, directions, and maps will form the Green Network.

#### **THE GREEN NETWORK**



# **ECOLOGY: Objectives**

The interplay of ecosystems and human activity requires careful planning and management to balance competing uses. The HGNP will provide an implementation strategy to manage this balance, protect the health of critical ecosystems and ensure the long-term sustainability and health of HRM's open space network.

Area	Objectives
Habitat, Biodiversity, Landscape Connectivity & Corridors	<ul> <li>To maintain existing landscape patterns, including large natural vegetation patches, well-vegetated riparian areas, regional corridors and habitat stepping stones</li> <li>To recognize landscape and watershed connectivity that extends beyond jurisdictional boundaries through collaboration, inter-jurisdictional partnerships, integrated planning and land management</li> <li>To minimize conflicts between wildlife and human uses of open space</li> <li>To reconnect landscapes fragmented by development by identifying and maintaining the remaining green corridors and open space links and also by filling in critical gaps through remediation measures, if necessary</li> <li>To preserve large vegetated patches from development encroachment, including remnant patches where continuous corridors no longer exist</li> <li>To maintain important habitat connections</li> <li>To facilitate wildlife movement throughout the region</li> <li>To ensure HRM has a healthy and abundant forest</li> </ul>
Sensitive Landforms	<ul> <li>» To avoid development on steep slopes and easily disturbed soils that are sensitive and potentially hazardous</li> <li>» To reclaim disturbed slopes and pits, when appropriate</li> <li>» To identify and manage landforms which are susceptible to groundwater contamination and vulnerable to erosion and degradation</li> <li>» To identify and protect caves, cliffs, coastal dunes, barrens and flats and vernal pools</li> </ul>
Water Quality & Quantity	<ul> <li>» To consider groundwater carrying capacity when managing growth</li> <li>» To protect the quality and quantity of HRM's drinking water supply and quality</li> <li>» To preserve lake water quality for recreational activity</li> </ul>
Riparian Areas & Wetlands	<ul> <li>To tailor riparian buffer setbacks to local conditions (wildlife corridors, headwater areas, slopes, ecological features etc.) based on their function, vulnerability, and importance</li> <li>To restore connectivity by strategically reclaiming disturbed riparian areas and managing these areas as open spaces</li> <li>To maintain the functional value of wetlands using the management principles of avoidance, minimization and replacement</li> <li>To protect riparian areas and their ecological function from land loss, nutrient loading, harm to plant and animal life, and other threats</li> </ul>
Flood & Sea-Level Rise Protection	<ul> <li>&gt; To prepare for the changing intensity and frequency of storm events and the associated risk of flooding</li> <li>&gt; To limit the impact of sea level rise and storm surges on coastal areas</li> <li>&gt; To regulate development to prevent land alteration and development in flood-prone areas and lands which are impacted by sea-level rise and erosion</li> </ul>

# **ECOLOGY: Directions**

The following section describes initial directions to apply the objectives described previously that will be further developed and refined in the HGNP.

#### Jurisdiction

**IPP** The Municipality does not have the jurisdiction to regulate provincial land but will collaborate with the province in ensuring a healthy and connected green network in HRM

#### Water Quality

- IPP Develop source water protection strategies, as outlined in the Regional Plan. This can include establishing population thresholds in accordance with the carrying capacity of groundwater resources and collaborating with the Province on source water protection zones
- IEP Implement a more comprehensive water quality monitoring as part of the watershed management program

#### Waterbody, Flooding and Riparian Area Protection

- **DW** Update setback buffers and controls for wetlands, source waters, coasts and other riparian areas based on function, vulnerability and importance
- **GD** Work with the Province and Federal government to update flood area mapping
- IPP Manage development activity around lakes to preserve recreational activity

#### Landform Protection

- GD Use the information available on vulnerable and rare landforms and apply it during the decision-making and land use planning processes; ensure it is kept up-todate
- IPP Investigate options and determine the feasibility of different approaches to manage, treat and potentially reclaim disturbed slopes and pits, if possible
- IEP Restrict development on steep slopes and easily disturbed soils

#### Landscape Connectivity (see Map 6)

- E Continue to identify important landscape and wildlife corridors through data collection, analysis and consultation with the province to inform secondary planning, master planning and transportation corridor planning processes
- IPP Ensure the width of landscape corridors is related to their function and importance and that these corridors are respected during the planning process
- IPP Preserve large patches of intact natural vegetation by focusing development on the edges of patches, without eroding the patches, promoting a compact form and clustering settlements to preserve animal movement and habitat
- IEP Partner and collaborate with other orders of government to consider wildlife connectivity in the location and design of roadways, bridges and interchanges and avoid penetrating or bisecting large patches of intact vegetation with roads
- DW Collaborate with land owners to reconnect fragmented landscapes with crossing structures (wildlife overpasses and underpasses)
- IPP Enhance the ability of landscapes to adapt to climate change by promoting the connectivity of wildlife and ecological flows over time (e.g. species' range shifts)

#### Urban Forest

- SI Prioritize and implement the Urban Forest Master Plan and expand it to cover the urban service area
- SI Increase and improve the urban forest canopy through planting and maintenance regimes
- SI Develop supplementary Urban Forest Master Plans for priority areas outside of the Regional Centre and consider mechanisms to retain trees on private property

#### **Further Planning**

- IPP Manage development and land use in areas with a high overlap of ecological values
- **IPP** Ensure master planning and site planning account for the larger ecological network
- **IPP** Incorporate landscape and wildlife corridor analyses, such as moose movement, into planning initiatives

#### Partnerships

- GD Collaborate with other regional municipalities, the province and other organizations on data sharing, research and mitigation techniques (e.g. setbacks, climate adaptation policies and biodiversity)
- Look for opportunities to engage and collaborate with land conservation organizations on planning, stewardship and management of open spaces
- **IPP** Collaborate with non-government organizations, other orders of government and Aboriginal communities on open space planning and management.
- **IPP** Collaborate with the Department of Natural Resources to identify and implement local biodiversity actions
- IPP Support the Department of Natural Resources in implementing The Path we Share, Our Parks and Protected Areas and other legislation
- IPP Align population and habitat priorities with the province

#### Legend:

- E Elaborated in HGNPIPP Informs policy and planning
- **IEP** Informs existing processes
- **DW** Direct future project work
- SI Supports initiatives
- GD Guides data

# **ECOLOGY: Ecological Areas Map**

The Green Network Component: Ecological Areas (see Map 6) identifies several key components that are central to the regional open space system and need careful management to preserve the health of HRM's ecosystems. These include:

- » Parks and other Managed Areas: Lands formally designated for open space management by the Municipality, the Province, or by the Federal Government.
- » Other Regulated Lands: Include riparian buffer areas, large wetlands and wetland complexes, salmon habitat buffers and other lands protected from development by regulation.
- » Areas of High Environmental Overlap: High value areas where their loss would have a detrimental impact on the natural functioning of the land.
- Core Areas and Corridors: Include very large well connected patches of natural vegetation and wildlife corridors through more altered landscapes. These provide essential functions including protecting biodiversity, soils and water. Reduction in these core areas and corridors could lead to substantial impacts and loss of overall regional landscape function. Corridors listed as essential are critical to the maintenance of connectivity both within the HRM and to adjacent municipalities. Those listed as important provide more localized connectivity and redundancy. The functionality of all corridors should to be maintained and considered in future development.

#### Conflicts and Opportunities

Also noted on the map are locations of potential conflict between development and ecologically important areas, indicated as a red circle. In these locations, future development and ecological open space functioning need to be considered and evaluated together to determine the best outcome. The size of the red circle indicates the general size of the area impacted. In contrast, the blue circles indicate areas of opportunity where ecologically important open spaces can offer passive recreational opportunities close to settlement areas. Like the red circles, the size of the blue circles indicates the general overall size of the opportunity area.

All areas on the Green Network have considerable value and should be maintained wherever feasible. The following are some of the major ecological strategies of the network. Refer to Map 6 for key strategic locations, indicated with a number where appropriate.

#### **Biodiversity and Landscape Connectivity Strategies:**

- Ensure landscape matrix connectivity by working with The Province and other landowners to maintain essential elements within large unfragmented patches of natural vegetation
- 2 Work with The Province and other land owners to link protected areas with secure corridors of natural vegetation
- 3 Maintain regional wildlife corridors from the HRM to adjacent municipalities
- 4 Maintain and enhance connectivity to peninsulas
- 5 Maintain stepping stones and corridors of natural vegetation across and around developed areas
- Maintain and enhance the remaining connectivity to the Chebucto Peninsula through voluntary/collaborative tools or land acquisition outside of the development process
- 7 Look to provide wildlife crossings in key locations
- 8 Maintain and enhance the urban forest and natural urban corridors
- Work with the Province to coordinate mutual objectives for biodiversity, connectivity and visual quality through regional landscape planning and land management

#### Water Quality Strategies:

- **10** Protect and enhance riparian corridors throughout the region
- Maintain large patches of natural cover in source water protection areas
- 12 Protect wetlands throughout the region

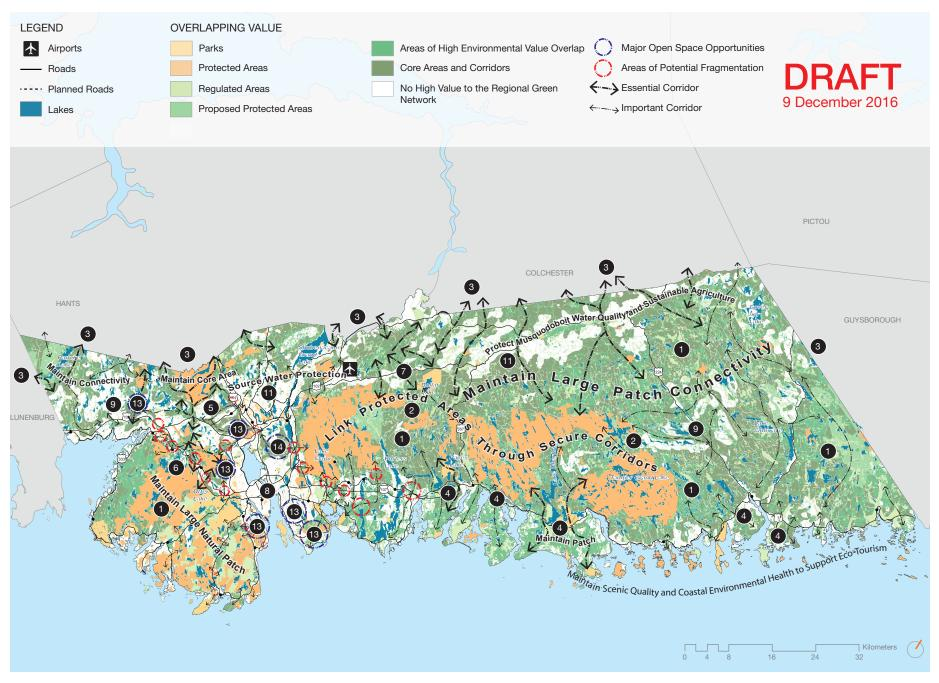
#### **Eco-Recreational Strategies:**

- Manage important locations with both ecological importance and passive recreational opportunities close to settlement areas
- Designate open spaces that shape and provide character to communities

#### **Community Resilience Strategies:**

Protect wetlands, floodplains, shorelines, forests and other areas that provide flood and sea rise resilience

## Map 6: Green Network Component: Ecological Areas



The Green Network | 31



# **ECOLOGY:** Water Security Areas Map

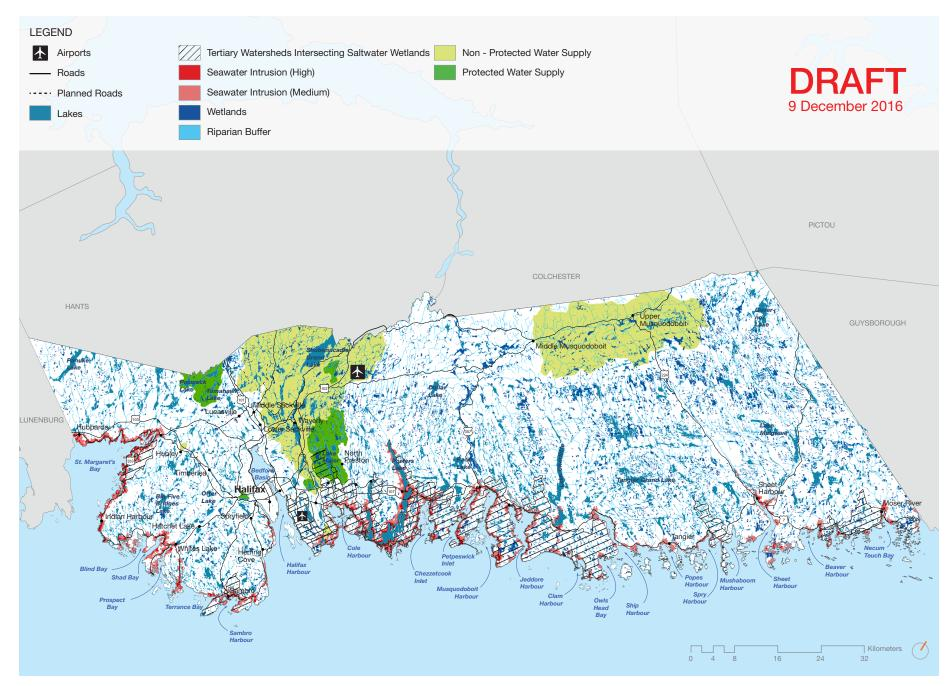
The protection of drinking water sources is essential to the health of residents. While some source water areas are formally protected, others are not. The Regional Plan emphasizes the importance of protecting water resources to preserve the potable water supply, wildlife habitats, recreational enjoyment and aesthetic value. Specifically, the Regional Plan directs further watershed studies and a water quality monitoring protocol.

The Green Network Component: Water Security Areas (see Map 7) shows areas where water management is a high priority and relates to the Water Quality section under Ecology Directions (page 29):

- Water Supply Areas: Provide the source drinking water for a variety of communities throughout the region (of which only the Protected Water Supply Areas have existing formal protection)
- » Wetlands and Riparian Buffers: Identifying areas which are most sensitive to groundwater contamination and runoff.
- » Seawater Intrusion Areas: Regions of coastal aquifers where the connection between groundwater and seawater lead to an increased likelihood of contamination of drinking water sources with salt water.
- » Tertiary Watersheds: Intersect Saltwater Wetland Estuaries (highly sensitive regions which support great biodiversity)

This map helps to define areas that may require a more focused approach to watershed planning, additional regulations and further consideration and analysis for land-use and development applications to limit impacts on water quality and sustainability.

# Map 7: Green Network Component: Water Security Areas



The Green Network | 33

# WORKING LANDSCAPES

Natural resource development remains a foundation of HRM's economy, especially in rural areas. The Regional Plan (2014) recognizes that the region's economy is multifaceted and requires the balancing of competing land-use interests. This includes balancing economic interests with ecological interests, especially considering the importance of industries including mining, forestry, agriculture, industrial development and tourism that form part of the green network.

It is also important to note that a large amount of the region's working landscapes are provinciallyowned land and as a result, are outside of Municipal jurisdiction. HRM will work with the Province to support these industries while advancing mutual, interconnected ecosystemsbased planning objectives. Collaboration and data sharing across all orders of government is important in ensuring the economic and ecological health of the green network.

# WORKING LANDSCAPES: Objectives

Area	Objectives
Mining	<ul> <li>To support the ability of the mineral resource extraction industries to access source materials for aggregate and mining operations</li> <li>To promote site development, operation and closure/decommissioning practices that respect ecological, cultural, recreational and community values</li> <li>To maintain a suitable separation distance from incompatible land uses</li> </ul>
Forestry	<ul> <li>To support the development of sustainable forestry and agroforestry activities that provide economic benefits in rural areas and function as part of the open space network through sensitive land-use planning and integration</li> <li>To collaborate with the Province on areas of mutual interest to encourage forestry management and harvesting practices that consider biodiversity, landscape connectivity, watershed management, recreation and the maintenance of visual resources</li> </ul>
Agriculture & Food Security	<ul> <li>» To strengthen the local food system</li> <li>» To manage natural systems which support food production</li> <li>» To support the growth of a strong and diverse agricultural sector</li> <li>» To promote urban agriculture</li> <li>» To reinforce sustainable wild food harvesting practices</li> <li>» To collaborate with the province to promote sustainable agricultural practices that consider biodiversity, landscape connectivity, watershed management and recreation</li> </ul>
Tourism & Scenic Resources	<ul> <li>To support scenic resources, cultural landscapes and traditional land-uses that underpin a thriving tourism industry</li> <li>To promote a green network of natural, recreational, cultural and agrarian landscapes that provide a range of tourism opportunities</li> </ul>
Harbours, Land Extensive Industries & Linear Infrastructure	<ul> <li>&gt;&gt; To manage the long-term viability of efficient working harbours</li> <li>&gt;&gt; To incorporate green network objectives into the design of industrial and commercial parks to improve the balance between economic development and conservation</li> <li>&gt;&gt; To integrate green network objectives into the design of major transportation corridors</li> <li>&gt;&gt; To allow for uses that meet HGNP objectives within utility corridors so long as they do not interfere with the utility corridor functioning</li> </ul>

# **WORKING LANDSCAPES: Directions**

The following section describes initial directions to apply the objectives described previously that will be further developed and refined in the HGNP.

#### Jurisdiction

**IPP** The Municipality does not have the jurisdiction to regulate provincial land but will collaborate with the province in ensuring viable and productive working landscapes

#### **Mineral and Aggregate Extraction**

- IPP Direct residential uses away from mineral and aggregate extraction sites
- **DW** Work with other orders of government to update siting and approval processes for new mining operations

#### Forestry

IPP Collaborate with the Department of Natural Resources to discuss collaborative planning methods and processes to support the forestry industry and to plan for its long-term sustainability

#### **Food Security**

- DW Remove barriers to growing, selling and processing food in public open spaces
- IPP Encourage urban agriculture, including community gardening, farmers' markets, edible landscaping, etc.

#### Agriculture

- **DW** Work with the Department of Agriculture to promote farming activities and wild food harvesting
- IPP Update land-use plans and regulations to ensure agriculture uses are able to develop, expand and adapt to changing market opportunities, such as agritourism, alternative products or innovative techniques.
- IPP Retain prime farmland, when possible, from conflicting/infringing uses and institute conservation measures to ensure continued use.

#### Agriculture (continued)

- DW Explore other opportunity sites for food production such as rooftops, community gardens, edible landscaping, etc.
- **IPP** Manage natural ecosystems that sustain plant and animal life and contain important components of the local food system such as pollinator, fishing and wild food habitats.
- IPP Protect fishing areas from conflicting/infringing uses, particularly those related to fisheries infrastructure (e.g., processing, distribution, storage) and activities that could negatively impact coastal and marine ecosystems.
- **DW** Encourage the protection of coastal and marine ecosystem health, including encouraging sustainable fishing practices.
- **IPP** Consider impacts on food production and supporting natural systems when reviewing proposed uses or changes in the green network through new policies and standards.
- **DW** Strengthen the local food system by enabling and promoting food related activities in the green network from production to retail to composting. Factor opportunities for food production and food access into the design of new and updated parks and open spaces.

#### Tourism

- **DW** Support nature-based tourism through an improved trail, park and water route network
- **DW** Minimize the visual impacts of new developments and forest harvesting on scenic resources
- **IPP** Preserve important cultural landscapes

#### Harbours

- IPP Ensure working harbours are buffered from surrounding land uses
- IPP Consider climate change impacts to working harbours

#### Land Extensive Industries

IPP Ensure commercial and industrial parks respect HGNP objectives during the planning and design process

#### Linear Infrastructure

- IEP Integrate green network priorities into the design of major roads through their design standards
- **SI** Work with utility companies to accommodate green network functions in utility corridors, including the urban forest
- SI Align with HRM's Integrated Mobility Plan to ensure that the transportation network contributes to the green network

Elaborated in HGNP
 IPP Informs policy and planning
 IEP Informs existing processes

Legend:

- **DW** Direct future project work
- SI Supports initiatives
- GD Guides data

# **RECREATION + MOBILITY**

Open spaces are critical to the ecological, community and economic health of the Region. The public desires an increased emphasis on nature-based park and open space experiences along with ecological conservation. Connected parks, wilderness areas, trails, greenways (a strip of land near/within an urban area set aside as an important recreation and/or environmental connection) and street corridors provide a wide range of interconnected recreational and active transportation opportunities within reach of HRM's communities. Parks system planning is needed to ensure this space continues to meet the recreational needs of the current and future population of HRM's urban, suburban and rural areas.

# **RECREATION + MOBILITY: Objectives**

Area	Objectives
Multifunctional & Connected Parks & Open Space	<ul> <li>&gt;&gt; To improve access to a range of active and passive outdoor recreation and mobility opportunities, include waterways, that reflect the distinct needs and settlement patterns of urban, suburban and rural communities</li> <li>&gt;&gt; To improve the connectivity and sustainability of HRM's network of parks, corridors and natural areas as a more integrated, higher-functioning system</li> <li>&gt;&gt; To improve access to nature-based recreation and wilderness areas according to Provincial strategies near major settlements with appropriate amenities that complement conservation</li> </ul>
Natural Areas & Ecosystem Integration	<ul> <li>To manage environmentally sensitive areas and natural systems of high ecological value, through a system of parks, lands and waters that support and sustain biodiversity and habitats</li> <li>To provide a high degree of stewardship for public open spaces to realize multiple ecological service benefits</li> <li>To enhance parks and greenways that reinforce and shape the character and identity of communities by providing spaces that build social cohesion and cultural identity</li> <li>To promote resiliency to climate change impacts by promoting adaptation and mitigation opportunities</li> <li>To sustain areas of natural heritage, rural and coastal character and identity</li> </ul>
Public Realm Programming, Management and Planning	<ul> <li>&gt;&gt; To establish affordable levels of service with the highest impact in meeting resident needs and conservation objectives</li> <li>&gt;&gt; To plan HRM's multi-year parks program strategically to ensure investment and priorities are tied to clear planning outcomes</li> <li>&gt;&gt; To achieve multiple open space and regional planning objectives through parks and open space investment and public land management</li> </ul>

# **RECREATION + MOBILITY: Directions**

The following section describes initial directions to apply the objectives described previously that will be further developed and refined in the HGNP.

#### Jurisdiction

**IPP** The Municipality does not have the jurisdiction to regulate provincial land but will collaborate with the province in ensuring a connected recreation and mobility network,

#### Parks Planning Process

- IPP Support decision-making through an improved park and open space classification system, acquisition guidelines, service level standards, community needs assessments and parks catchment area mapping and analysis
- IPP Prepare detailed parks system plans for sub-areas within the HRM that highlight community and local park priorities. Ensure and demonstrate the alignment of these park system plans with the HGNP and other priority plans
- **DW** Review poorly functioning or low scoring open spaces to determine whether to repurpose or release
- IPP Develop a consistent and integrated approach to corridor planning that coordinates recreational trails with active transportation to create a system that considers both recreation and mobility needs.
- Promote, celebrate and enhance HRM's waterways given their importance in relation to recreation, culture and transportation
- **DW** Maximize under functioning beaches and waterfronts through park design and infrastructure investment
- IPP Develop Master Plans for all regional-scale parks and greenways and other significant parks and open spaces to guide land management, programming and conservation as well as the multi-year planning and investment strategies for the HRM Regional Parks program

#### Parks Planning Process (continued)

- IPP Define and consider natural heritage, rural and coastal character and identity in future local municipal planning strategies that follows the direction of the future Culture and Heritage Priorities Plan
- E Collaborate with the provincial and federal governments on parks system planning
- IPP Collaborate with the province's planning efforst for protected areas and parks

#### Connectivity

- DW Improve connectivity between Municipal parks and greenways with Provincial parks and appropriate wilderness areas to enhance access to nature and work with the Province to identify areas with the highest opportunity to access by foot, bike, or transit.
- IPP Prepare a comprehensive Corridor Plan that includes:
  - » An inventory and mapping of existing formal and informal recreation trails and active transportation corridors
  - » Priorities for corridor connections to link residential areas with key destinations
  - **»** The integration with major regional trail systems
  - » A promotional program for the regional parks and corridor system.
- **DW** Focus investment on filling gaps in the park system by acquiring new connections at strategic points with the greatest service delivery, conservation and/or community-shaping impact
- **DW** Focus on key corridor links within and between major settlement areas and within the regional greenway system to connect more people by foot and bicycle to major destinations

#### Connectivity (continued)

- SI Ensure the HRM Integrated Mobility Plan addresses active transportation as a key component of the green network in addition to the transportation network
- **IEP** Establish requirements for greenway connectivity in development agreements and subdivision plans and revise the quality of land and usable land definitions accordingly
- **DW** Identify and prioritize regionally significant high-value open space lands and waters for their potential as regional parkland or for greenway connectivity
- **DW** Consider shoreline access and trails along water routes, if appropriate

# Legend: Elaborated in HGNP IPP Informs policy and planning IEP Informs existing processes DW Direct future project work SI Supports initiatives GD Guides data

#### Investment

- Adopt a strategic decision-making approach to prioritize park and open space assets
- **IEP** Acquire adaptable and multipurpose lands to meet the evolving needs of residents and community life cycles
- **IEP** Focus acquisition on filling gaps, creating flexible spaces, conserving representative land and contributing to existing public open space holdings
- **DW** Improve public access to lakes, coastal areas, beaches and water routes
- IEP Acquire new parkland that can replace or consolidate small existing parks that are under-functioning
- **IEP** Focus on developing and improving large natural areas and connected parks and open spaces rather than small isolated parcels
- **DW** Update the Subdivision Bylaw to implement the objectives of the HGNP
- IEP Consider mechanisms in addition to subdivision to help fund and improve parkland including any necessary Charter amendments

#### Integrating Ecology and Parks Planning

- IPP Manage parks, greenways and other open spaces considering their eco-services function
- IPP Develop environmental and cultural stewardship criteria for parks and open spaces
- IPP Protect well-vegetated riparian corridors from development
- IPP Build a system of stepping stones (patches of suitable habitat to help support core areas and allow species to move between areas) within and surrounding all major settlement areas

#### Integrating Ecology and Parks Planning (continued)

- E Recognize the role of parks and natural areas in managing climate change
- **DW** Establish ecological standards and priorities for green streets and trails
- DW Promote the awareness of dark night skies and support dark sky protection efforts
- **DW** Collaborate with land conservation organizations on parks planning and potentially operations and maintenance

#### **Open Space Classification**

- E Establish an approach to the organization of open space to shape a network that reflects multiple landscape scales and settlement types as follows:
  - » A region-wide open space system that includes regional scale greenways and parks that provides sustainable public access to natural systems with passive recreation opportunities and serves an important ecological and cultural function.
  - » A community-wide open space system that serves the public with community scale greenways and parks that are independently sustainable but also provide connections to key points in the Regional system
  - » A local and walkable open space system that serves the public with neighbourhood scale greenways and parks that are independently sustainable but also provide connections to key points in the community and region wide system.

#### **Open Space Classification (continued)**

- DW Revise the Parks Classification System and service standards and guidelines to better reflect the HGNP to guide land acquisition, divestment, park programming and land management with consideration for:
  - » A range of open spaces appropriate to different settlement types, service needs, access (walkability or drive time), population density and ecological and cultural values
  - Service levels for park distribution that reflect settlement types
  - A parks system that is linked by greenways, civic open spaces, and natural areas
  - » A comprehensive land analysis process to select and prioritize land based on natural environment conservation, recreation and cultural indicators
- **IEP** Prioritize environmental stewardship principles in the siting, design and development of parks, corridors and public lands
- DW Create Regional Parks, as resources and circumstances allow, by focusing first on those priorities identified in the Regional Plan
- DW Conduct an open space and service analysis to determine the need for new regional parks and/or greenways based on a gap assessment and high value areas in the following locations:
  - » Purcell's Cove Backlands
  - » Dartmouth Eastern Shore
  - » Halifax Peninsula North



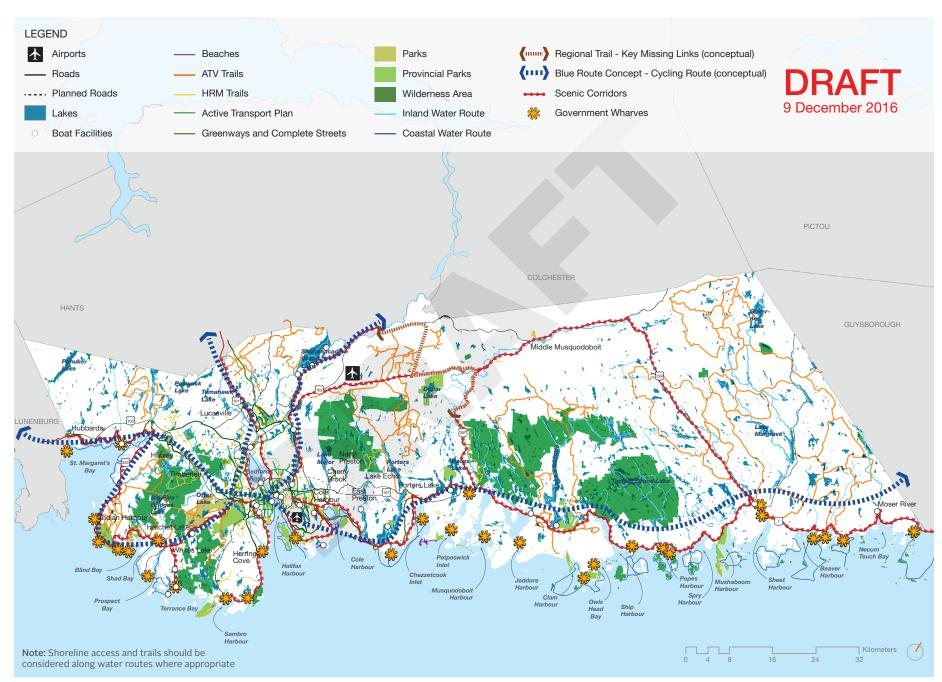


# **RECREATION + MOBILITY:** Recreation + Mobility Network Map

The Regional Plan emphasizes the contribution outdoor recreation provides to citizen's quality of life by offering a diversity of active and passive recreational opportunities and experiences.

The Green Network Component: Recreation + Mobility Network (see Map 8) will be the basis for a more refined map in the final HGNP that integrates with active transportation planning and highlights additional regional recreation routes, such as water routes. Since the network map consolidates recreation information from multiple HRM plans, policies and datasets, it helps define and highlight the overall recreation network. A recreation network map will allow for future local planning and design initiatives to consider their place within an integrated network to inform their further detailed planning and concept work.

Specifically, this network map illustrates the high-level network and access points in the region. These include greenways, trails, parks, wilderness areas, boating facilities, wharves, beaches, publicly accessible shorelines, active transport plan routes and roads with good scenic views. Water routes are also shown; shoreline access and trails should be considered for water routes where appropriate. The network map also represents a new (high level) conceptual regional trail and (high level) conceptual cycle routes. Land-use decisions must consider this existing and future recreation and mobility network while balancing motorized and non-motorized recreation trails. New opportunities for residents and visitors can be achieved by linking gaps to further build out this network.



Map 8: Green Network Component: Recreation + Mobility Network

The Green Network | 41

# **COMMUNITY SHAPING**

Community Shaping refers to the purposeful identification and inclusion of natural and man-made features that provide a community its unique identity and character. These include interconnected residential neighbourhoods; culturally significant sites and landscape features; recreational and conservation open spaces; public destinations and amenities; and places to meet and socialize. Well-shaped communities incorporate connectivity through paths, greenways, bike routes, trails and links to parks and adjacent green spaces. When open spaces shape communities, it creates stronger communities anchored in place and connected with nature.

# **COMMUNITY SHAPING: Objectives**

Area	Objectives
Regional Planning & Urban Growth Management	<ul> <li>To ensure natural corridors and related connectivity is considered when defining urban boundaries and growth areas</li> <li>To maintain the character and distinctiveness of rural communities</li> </ul>
Serviced Urban Communities	<ul> <li>&gt; To use corridors and other green spaces to give form and boundaries to neighbourhoods</li> <li>&gt; To prioritize the conservation of valuable natural and cultural heritage when planning new neighbourhood development</li> <li>&gt; To incorporate a range of recreational opportunities and connectivity to support healthy, active living</li> <li>&gt; To encourage existing neighbourhoods to maintain and restore natural ecological functions and natural corridors</li> </ul>
Rural Centres	<ul> <li>&gt; To ensure that rural centres can develop in harmony with the natural constraints and opportunities afforded by their location</li> <li>&gt; To ensure that the function and form of rural centres meet the needs of residents for recreational opportunities, social interaction, and healthy, active living</li> <li>&gt; To ensure that rural centres retain their unique identity and character and that this is achieved with respect to the cultural and economic history of the area</li> <li>&gt; To cluster rural housing in centres to minimize their impact on the natural environmental function</li> <li>&gt; To support resource-based economic activity while actively conserving natural and scenic resources for tourism and recreation opportunities</li> <li>&gt; To maintain natural corridors and connectivity between natural areas</li> </ul>

# **COMMUNITY SHAPING: Directions**

The following section describes initial directions to apply the objectives described previously that will be further developed and refined in the HGNP.

#### Jurisdiction

**IPP** The Municipality does not have the jurisdiction to regulate provincial land but will collaborate with the province to realize community shaping objectives throughout the region.

#### **Planning Tools**

- IPP Review the location and role of existing urban reserves and urban settlement boundaries in concert with the HGNP
- **DW** Explore the feasibility of an environmental reserve zone and the necessary Charter amendments needed to allow HRM to dedicate land for environment conservation during subdivision.
- IPP Update the conservation design policies to recognize identified conservation areas and corridors
- **DW** Use conservation-based Land Suitability Assessments for all new greenfield developments
- IPP Update rural policies and zoning regulations to reduce conflicts between resource development, housing and tourism while supporting rural development and distinct village character and form

#### Infrastructure

 Incorporate the principles of green infrastructure into community, road, infrastructure and open space design

#### Local Planning

- IPP Use the maps in the HGNP to identify and plan for areas of conservation and recreation and to inform land-use planning decisions by identifying important ecosystems, cultural assets, landscape elements and habitats before development commences
- IPP Ensure master planning in growth areas considers corridors, environmental and heritage resources, visible community boundaries and public amenity
- **DW** Expand the role of regional parks as a tool for shaping urban boundaries
- IPP Consider the green network, parks planning (including acquisition) and conservation planning in local municipal planning strategies or other policy documents
- IPP When planning new subdivisions, identify how the proposed development is integrated within the larger recreational network and preserves landscape connectivity.
- IPP Locate and design parks and open spaces to connect with complete streets, greenways, active transportation routes and other networks.
- **IPP** Identify and protect strategic parcels, blocks and corridors that increase landscape and/or recreational connectivity, provided opportunities for stormwater control, promote food production and encourage play and learning from development
- IPP Integrate undisturbed land in new development to promote biodiversity
- IPP Encourage the remediation and redevelopment of brownfield sites

#### Alignment with The Regional Plan

- IPP Review and update policies that encourage development within centres to consider open space objectives identified under the HGNP
- IPP When reviewing or revisiting the Regional Plan, ensure it respects areas of ecological importance, water security areas, recreational networks and cultural landscapes, as shown on maps 6 through 9

Legend:



# **CULTURAL LANDSCAPES**

HRM is characterized by a unique and diverse landscape mosaic of land and water and by a complex and multi-faceted history of human habitation dating back over 10,000 years. This mosaic of land, sea, lakes and rivers contains important cultural landscapes that reflect the land-use and occupancy characteristics of the original Aboriginal peoples of the region and those of the varied ethnicities that settled in the region since the 19th century. Each community of interest has brought distinctive elements to bear upon the land. These elements, often in complex combination, form the cultural landscapes that the citizens of HRM value and wish to maintain for the benefit of future generations.

The protection and conservation of the intrinsic and characteristic value of each of these resources is an important component of the HGNP. Engagement and research illustrated a strong concern for the conservation of the unique sense of place in communities at all scales across HRM and particularly for the special character of the urban and rural landscapes.

# **CULTURAL LANDSCAPES: Objectives**

Area	Objectives
People and the Land	<ul> <li>To recognize that culture and identity are intimately connected with our relationship to the land, inlcuding members of HRM's Aboriginal communities</li> <li>To prioritize the conservation and celebration of valued cultural landscapes in the design and management of open spaces and developments</li> <li>To proactively identify, inventory and evaluate potential cultural landscapes, through an iterative process involving specific studies and land-use planning processes</li> <li>To ensure that the function and form of the varied components of the green network support and foster a sense of identity and linkage to place</li> <li>To encourage neighbourhoods to maintain and celebrate their cultural landscapes</li> </ul>
All Stories	<ul> <li>&gt;&gt; To comprehensively engage and research how landscapes are valued by those associated with them, in recognition that citizens are the experts in this valuation</li> <li>&gt;&gt; To ensure that all perspectives and voices are heard when considering cultural landscapes and initiatives that will impact them</li> <li>&gt;&gt; To strengthen engagement and connection with Mi'kmaq and other founding cultures to better reflect their traditional use, values and connection to the land</li> </ul>
Best Practices	<ul> <li>To build awareness, understanding and respect for the importance of cultural landscapes through the adoption of best practices in research, education and management</li> <li>To promote cultural landscapes as a means of strengthening connections to and stewardship of the land and improving the visitor experience</li> </ul>
Rural Centres	<ul> <li>» To cluster rural development in definable centres to maintain their historic development form and distinct nature</li> <li>» To identify and maintain landmark cultural landscapes that define rural centres</li> <li>» To foster sustainable rural development through multi-functional open space conservation</li> </ul>
Urban Centres	» To identify and maintain landmark cultural landscapes that contribute to the identity of urban centres and have shaped these communities

# **CULTURAL LANDSCAPES: Directions**

The following section describes initial directions to apply the objectives described previously that will be further developed and refined in the HGNP.

#### Jurisdiction

**IPP** The Municipality does not have the jurisdiction to regulate provincial land but will collaborate with the province to manage cultural landscapes.

#### **Cultural Landscape Planning**

- SI Adopt the Cultural Landscape Framework Study as the basis for future cultural landscape study in HRM and as a key component of the Culture and Heritage Priorities Plan (CHPP).
- Develop conservation plans for potential cultural landscapes identified through the HGNP by employing best practices for the management of cultural studies contained in the Cultural Landscape Framework Study.
- IEP Retain and expand the Experts Working Committee, developed through the Cultural Landscape Framework Study, as a body of expertise and knowledge to inform future cultural landscape work.
- SI Utilize the Culture and Heritage Priorities Plan to build upon the Cultural Landscape Framework Study to develop a Cultural Landscape Program.

#### Partnerships

- IEP Strengthen the relationship with representatives of the Mi'kmaq and Aboriginal communities and engage to test and expand on the findings of the Cultural Landscape Framework Study.
- IEP Maintain the dialogue with the Provincial Department of Communities, Culture and Heritage as they institute changes to the Heritage Property Act and associated programs affecting cultural landscapes.

#### **Traditional Skills**

**DW** Recognize culturally/historically significant places in relation to food and traditional skills when evaluating cultural landscapes.

#### Cultural Landscapes Framework

The Cultural Landscapes Framework study discusses the theory and practice for the identification, evaluation and management of cultural landscapes and outlines the methodology used to develop a First Phase Inventory of Potential Landscapes in the HRM.

#### Legend:



# **CULTURAL LANDSCAPES:** Cultural Landscape Elements and Priority Areas Map

The Regional Plan emphasizes the importance and diversity of HRM's Cultural Landscapes. Currently, HRM does not have a comprehensive inventory of cultural assets or a program for research into the significance and character of cultural landscapes.

Methodology for Identification of Potential Cultural Landscapes Criteria for the selection and preliminary prioritization of areas of potential cultural landscape value are drawn from Parks Canada's Standards and Guidelines for the Treatment of Cultural Landscapes and from related Standards developed by English Heritage.

These criteria focus broadly on landscapes that:

- Reflect or display technologies or social organization typical or representative of the history of the HRM
- » Display an association with works of art, literary or pictorial that enhance an appreciation of the history of the HRM
- » Display an association with a distinctive way of life, prehistoric or modern through evidence that may be visible or invisible
- » Display associations with folklore, events or traditions that define the identity of a community
- » Reflect spiritual and/or religious associations, sometimes related to specific topography

A full description of the Methodology for Preliminary Cultural Landscape Identification together with the Criteria for Prioritization of Selected Sites may be found in the Cultural Landscape Framework Study prepared as an adjunct to the HGNP. A Cultural Landscape Framework Study was undertaken as part of the HGNP to provide background material on theory and practice, develop baseline data, and make recommendations for next steps for further identification, conservation and management of cultural landscapes. The Culture and Heritage Priorities Plan (CHPP), commencing in 2016, will develop a regional inventory and cultural landscape program. Future secondary planning initiatives will further support and build upon this knowledge and guidance.

A preliminary mapping of cultural landscape elements and priority areas for further study is shown on **Map 9**. These areas will be further developed and investigated as part of the CHPP including the following features:

#### **Categories of Cultural Landscape Elements**

Sites of Worship: Mi'kmaq spiritual sites, cemetery, church, convent

Indigenous Use: Mi'kmaq use and occupancy

**Ethnic Settlement, Re-settlement:** Acadian, British Isles (American English, Scots, Irish), Afro American United Empire Loyalists, Afro Caribbean Maroon, French Protestant, Islandic

**Military Use:** Fortifications, docklands, Department of National Defence lands

Transportation: Trail, historic road, canal, railway, bridge, lighthouse

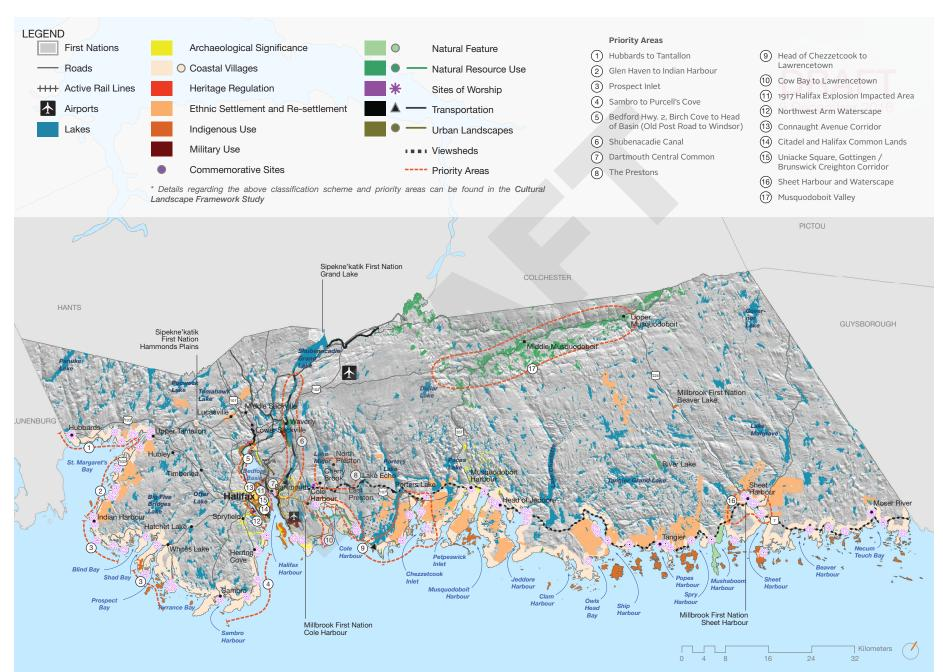
**Urban Landscapes:** Main street commercial/residential, residential subdivision, CMHC garden residential, park, commons, public square, university, institutional, community centre, community museum

Natural Features: Beach, barriers

**Regulated Heritage Sites:** Heritage Property Act Site, Heritage Conservation District, Peggy's Cove Preservation Area, Special Places Act Site, Viewsheds

Archaeological Significance: Archaeological site

Commemorative Site: Monument



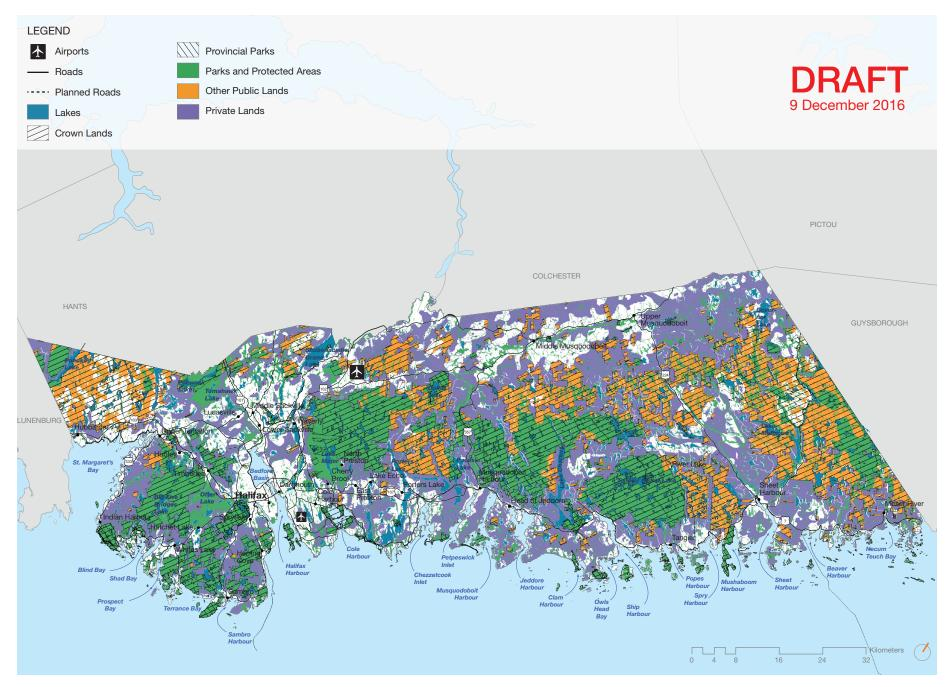
## Map 9: Green Network Component: Cultural Landscape Elements and Priority Areas



# Implementation

In the final HGNP, the implementation section will define and outline the application of specific tools to create a multifunctional open space network for HRM. At this time, this section provides a high level overview of how the HGNP will be implemented based on land ownership. Open spaces are found on Municipal, Crown and private lands throughout HRM (see **Map 10**). Because of these different owners, coordinated planning and stewardship efforts are required in order to maximize the public and private benefits derived from all land.

# Map 10: Green Network Tenure





# **Publicly Owned Land**

#### **Municipal Land Planning and Management**

Coordinated decision-making across HRM departments is essential in order to ensure initiatives are complementary and not conflicting with one another. Greater effort is needed to ensure the objectives of each sector are considered in the planning processes that impact open spaces. Land-use planning, transportation planning and open space planning need to be carried out in an integrated manner. Land-use planning at all scales, from broad scale regional planning to subdivision planning to site design, should incorporate HGNP outcomes wherever feasible. A connected green network is far easier and less expensive to achieve if it is considered before development. Both regulatory and voluntary approaches to open space conservation will be needed to implement the HGNP.

Specifically, the HGNP will be implemented through a variety of tools and partnerships. These include local municipal planning strategies to identify and clearly delineate the location, extents, programming and network connections for key components of the green network. In addition to municipal planning strategies, further priority planning can work towards strengthening key components and facets of the open space network. Both types of plans require close collaboration and integrated decision making across departments within HRM. Integrated decision making is also required when planning for capital investment for transportation, utility, conservation, recreation, cultural and other projects to ensure a holistic, cross-disciplinary approach. Lastly, general bylaws that govern specific uses, programs and amenities are another tool for implementation along with guidelines and recommendations for open space programming.

#### Investment

Acquisition of new parkland and the enhancement of existing parkland can establish a higher quality and more affordable Municipal parks inventory. There are numerous benefits to consolidating small underused parks, providing better connectivity between existing parks, providing more equitable park distribution and investing in amenities that enhance the user experience. Parkland acquired through subdivision or development processes has not always resulted in the most beneficial spaces for local residents or the larger green network. A rational prioritization and acquisition/disposal process is needed in order to best allocate scarce resources and to evaluate potential parkland in a methodical manner the reflects the vision, guiding principles and objectives of the HGNP.

#### **Coordination with Other Governments**

Lands and land uses not under HRM jurisdiction are important considerations when planning open space networks. People and ecosystems cross boundaries. Extensive lands within HRM are managed under the authority of the Provincial and Federal governments. In addition, Aboriginal communities have both rights and interests throughout the region. Recognizing the authority vested in these governments to manage forestry, wildlife, water and other interests as well as continued coordination and dialogue on matters of joint importance will help ensure the objectives of all are supported by individual Government initiatives.

**Federal Government:** The three primary departments and agencies that the Municipality can connect with regarding open space conservation include The Department of Fisheries and Oceans Canada, The Department of Environment and Climate Change Canada and The Department of National Defense. The Department of Natural Resources and other departments with significant land holdings in HRM may also need to be consulted.

- Provincial Government: Opportunities to continue to collaborate with provincial government departments to enhance the open space network and its functions are key to implementing a complete and connected green network that links provincial spaces with municipal spaces. Specific departments to partner and collaborate with include Agriculture, Communities, Culture and Heritage, Environment, Fisheries and Aquaculture, Natural Resources and Transportation and Infrastructure Renewal. Coordination and sharing of important data sets between HRM and all levels of government is essential. Mutual data sharing agreements can advance the efforts of both the Municipality and the Province.
- First Nations and Aboriginal Communities: Partnership and consultation with the Mi'kmaq Nation, Aboriginal communities and organizations, is critical to identifying, understanding and managing open spaces of traditional use and interest. Discussions and ongoing collaboration will define the terms, appropriate use, management, necessary partnership agreements and commemoration (if appropriate) of significant lands.

The Mi'kmaq people and Aboriginal communities can offer valuable insight and traditional knowledge about the history and current use of places and landscapes of interest. This insight can be incorporated into planning processes to better understand what makes a specific site unique and important. Traditional use and knowledge is also critical to understand appropriate activities and programming as well as to identify landscapes, locations/sites and features to preserve and/or enhance.

## **Privately Owned Land**

The Municipality has passed regulations that guide the use, development and design of private land. These include direction regarding tree retention, tree planting/landscape requirements, landscape buffers and site disturbance. The following tools are particularly instrumental in implementing the vision, guiding principles and objectives of the HGNP on privately-owned land:

- » Secondary and Priority Plans that provide tailored policy guidance for a defined area or subject matter
- » Zoning regulations to guide permitted land uses throughout the region
- » Development agreements that contain specific landscaping and design provisions
- » Subdivision, including the open space dedication
- » Studies and assessment requirements to understand the nature and value of the land before development
- » Street and public space design guidelines and standards
- » Schedules housed in the Land-Use Bylaw that provide additional development direction for important areas such as cultural landscapes, heritage conservation districts, watershed areas, among others
- » Buffers and setbacks to protect ecologically important features and character

Stewardship agreements and partnerships can also provide opportunities to maintain private open space, often with reduced capital and operating expenses. These include:

- » Tax Incentives for non-governmental organizations
- » Conservation Easements
- » Purchase
- » Non-Purchase Acquisitions
- » Partnerships

All of these tools together will provide the means to implement the green network. The final HGNP will develop and provide direction for their application to realize the vision, guiding principles, objectives and directions outlined in this document.

In summary, the preceding HGNP Primer provides an overview of the content to be further refined and housed in the final Halifax Green Network Plan. Overall, it presents the structure and draft content of the final HGNP that will be completed after a final round of consultation.

The HGNP is anchored in the five key theme areas that provide the overall organizing framework: **Ecology**, **Working Landscapes**, **Recreation + Mobility**, **Community Shaping** and **Cultural Landscapes**. By examining HRM's open space system through these lenses, it ensures a holistic and multi-functional approach to planning and implementing HRM's Green Network.

HALIFAX GREEN NETWORK PLAN

# Halifax Green Network Plan

# ΗΛΙΓΛΧ

# HALIFAX GREEN NETWORK

# State of the Landscape Report



Photo credit: Skyline Studios

The Halifax Green Network Plan – an Open Space and Greenbelting Priorities Plan for the Region – will provide a framework for the conservation of a regional network of open space resources with multiple environmental, cultural, social and economic benefits. Phase 1 identified values, as well as key issues and opportunities that will influence and guide the development of an inter-connected open space system.

## **Open Space Values**

#### **ECOSYSTEMS AND BIODIVERSITY:**

Diverse and healthy ecosystems provide important ecosystem services and benefits, such as provisioning (water, food, and fiber), regulating (climate and water), and supporting natural and built environments (habitats, water quality).

#### WORKING LANDSCAPES:

Working landscapes, managed sustainably, provide important economic development opportunities while ensuring the viability of ecosystems in the long-term. The preservation of traditional land-uses, food security, and the viability of rural communities all strongly depend on a thriving working landscape.

#### **RECREATION AND TRAILS:**

Connected parks, wilderness areas, and trails provide a wide range of recreation and active transportation opportunities within reach of communities which can help promote active lifestyles, contribute to quality of life, and stimulate economic investment.

#### COMMUNITIES:

Parks and open space contribute to a unique sense of place, as well as help shape community identity and community form. Strategic open space protection helps to ensure that growth management objectives are achieved through sustainable development patterns. Accessible urban open spaces are connected by foot, bicycle, and transit, and promote an active lifestyle, as well as contribute to the overall quality of life.

#### CULTURAL LANDSCAPES:

Cultural landscapes, including their historical context and land uses, are the foundations for the communities' sense of place and identity.



# HALIFAX GREEN NETWORK (CONT.)

#### **Issues and Opportunities**

Key issues and opportunities have been identified in the State of the Landscape Report and include:

#### **ECOSYSTEMS AND BIODIVERSITY**

Water quality is being compromised by development close to drinking water protection areas and within vulnerable watersheds. Groundwater resources that supply wells are also at risk of contamination. Landscape connectivity and important habitat is being lost. Critical areas are vulnerable to residential development, natural resource extraction, and utility and transportation expansions. Coastal areas, including productive estuaries, are highly valued but are not adequately protected.

#### WORKING LANDSCAPES

Mining and aggregate extraction industries are threatened by encroaching development and competing land uses. They are essential but need to be developed and operated in an ecologicallysensitive way to be sustainable. Tourism is important for the region; however, its development requires the protection of key resources such as scenic views along travel-ways. The local food system is threatened by the loss of a limited supply of productive agricultural land. These lands, along with wild harvesting areas for hunting and fishing, should be protected.

#### **RECREATION AND TRAILS**

There is a good supply of regional parks and wilderness areas close to communities but connectivity and access is an issue. Water access is also limited due to a fragmented public open space system and privately-owned waterfront lands. While there are many trails and AT routes, the corridor system is not well connected. Incomplete mapping also challenges planning efforts.

#### COMMUNITIES

Natural edges of communities contribute significantly to neighbourhood identity, recreation, and sustainable growth but are threatened by current development patterns. In some communities, the amount and quality of parkland is not sufficient or underutilized. Broader open space objectives and a park system plan will maximize the benefits of a larger network and inform public lands management. Greater use of streets and urban forest as important open space is also needed.

#### **CULTURAL LANDSCAPES**

Cultural landscapes are vital to sense of place and community prosperity. However, Halifax's cultural landscape program is at an early stage. A cultural planning framework will help identify and protect significant cultural landscapes including landscapes of indigenous peoples. The threat to coastal villages and the quality of waterways, coastlines, and scenic views is a concern, along with the erosion of cultural identity and character of urban and rural districts.

#### PHASE 2

During the next phase, open space network learning scenarios with varying degrees of preservation will be developed and assessed to help understand impacts on the landscape. Community engagement will help shape a preliminary open space network, and planning and implementation framework, which will be presented for Council's consideration in spring 2016. A final Plan will be developed by summer 2016.

# HALIFAX GREEN NETWORK PLAN PRIMER Summary of Planning & Implementation Directions January 2017

Ecology	
Water Quality	Develop source water protection strategies, as outlined in the Regional Plan. This can include establishing population thresholds in accordance with the carrying capacity of groundwater resources and collaborating with the Province on source water protection zones
	Consider a more comprehensive water quality monitoring as part of the watershed management program
Waterbody, flooding and riparian area	Update setback buffers and controls for wetlands, source waters, coastal environments and other riparian areas based on their function, vulnerability and importance
protection	Work with the Province and Federal government to update flood area mapping
	Manage development activity around lakes to preserve recreational activity
Landform Protection	Use the information available on vulnerable and rare landforms and apply it during the decision-making and land use planning processes; ensure it is kept up-to-date
	Investigate options and determine the feasibility of different approaches to manage, treat and potentially reclaim disturbed slopes and pits, if possible
	Restrict development on steep slopes and easily disturbed soils
Landscape Connectivity	Continue to identify important landscape and wildlife corridors through data-based analysis and use this information to inform secondary planning, master planning and transportation corridor planning processes
	Ensure the width of landscape corridors is related to their function and importance and that these corridors are respected during the planning process
	Preserve large patches of intact natural vegetation by focusing development on the edges of patches, without eroding the patches, promoting a compact form and clustering settlements to preserve animal movement and habitat
	Partner and collaborate with other orders of government to consider wildlife connectivity in the location and design of roadways, bridges and interchanges and avoid penetrating or bisecting large patches of intact vegetation with roads
	Reconnect fragmented landscapes with crossing structures (wildlife overpasses and underpasses)
	Enhance the ability of landscapes to adapt to climate change by promoting the connectivity of wildlife and ecological flows over time (e.g. species' range shifts)
Urban Forest	Prioritize and implement the Urban Forest Master Plan and expand it to cover the urban service area
	Increase and improve the urban forest canopy through planting and maintenance regimes
	Develop supplementary Urban Forest Master Plans for priority areas outside of the Regional Centre
Further	Restrict development in areas with a high overlap of ecological values
Planning	Ensure master planning and site planning account for the larger ecological network
	Incorporate landscape and wildlife corridor analyses, in particular moose movement (key species), into future planning initiatives
Partnerships	Collaborate with other municipalities in the region, the Province and other organizations on data sharing, research and mitigation techniques (e.g. setbacks, climate adaptation policies and biodiversity)
	Look for opportunities to engage and collaborate with land conservation organizations on the planning, stewardship and management of the open space network
	Collaborate with non-government organizations, other orders of government and Aboriginal communities on enhanced systems of protection, planning, management research and data, where feasible.

# Working Landscapes

working Lanuscapes		
Mining and Aggregate	Direct residential uses away from mineral and aggregate extraction sites	
Extraction	Work with other orders of government to update siting and approval processes for new mining operations	
Forestry	Collaborate with the Department of Natural Resources to discuss methods and processes to support the forestry industry and to plan for its long-term sustainability	
Food Security	Remove barriers to growing, selling and processing food in public open spaces	
	Encourage urban agriculture, including edible landscaping, community gardening, farmers' markets etc.	
Agriculture	Work with the Department of Agriculture to promote farming activities and wild food harvesting	
	Update land-use plans and regulations to ensure agriculture uses are able to develop, expand and adapt to changing market opportunities, such as agri-tourism, alternative products or innovative techniques.	
	Protect prime farmland from conflicting/infringing uses and institute conservation measures to ensure continued use.	
	Explore other opportunity sites for food production such as rooftops, community gardens, edible landscaping, etc.	
	Protect natural ecosystems that sustain plant and animal life and contain important components of the local food system such as pollinator, fishing and wild food habitats.	
	Protect fishing areas from conflicting/infringing uses, particularly those related to fisheries infrastructure (e.g., processing, distribution, storage) and activities that could negatively impact coastal and marine ecosystems.	
	Encourage the protection of coastal and marine ecosystem health, including encouraging sustainable fishing practices.	
	Consider impacts on food production and supporting natural systems when reviewing proposed uses or changes in the green network through new policies and standards.	
	Strengthen the local food system by enabling and promoting food related activities in the green network from production to retail to composting. Factor opportunities for food production and food access into the design of new and updated parks and open spaces.	
Tourism	Support nature-based tourism through an improved trail, park and water route network	
	Minimize the visual impacts of new developments and forest harvesting on scenic resources	
	Preserve important cultural landscapes	
Harbours	Ensure working harbours are buffered and protected from surrounding land uses	
	Consider climate change impacts to working harbours	
Land Extensive Industries	Ensure commercial and industrial parks respect HGNP objectives during the planning and design process	
Linear Infrastructure	Integrate green network priorities into the design of major roads through their design standards	
	Work with utility companies to accommodate green network functions in utility corridors, including the urban forest	
	Align with HRM's Integrated Mobility Plan to ensure that the transportation network contributes to the green network	

# Recreation + Mobility

Recreation	
Parks Planning Process	Support decision-making through an improved park and open space classification system, acquisition guidelines, service level standards, community needs assessments and parks catchment area mapping and analysis
	Prepare detailed parks system plans for sub-areas within the HRM that highlight community and local park priorities. Ensure and demonstrate the alignment of these park system plans with the HGNP and other priority plans
	Review poorly functioning or low scoring open spaces to determine whether to repurpose or release
	Develop a consistent and integrated approach to corridor planning that coordinates recreational trails with active transportation to create a system that considers both recreation and mobility needs.
	Promote, celebrate and enhance HRM's waterways given their importance in relation to recreation, culture and transportation
	Maximize under functioning beaches and waterfronts through park design and infrastructure investment
	Develop Master Plans for all regional-scale parks and greenways and other significant parks and open spaces to guide land management, programming and conservation as well as the multi-year planning and investment strategies for the HRM Regional Parks program
	Define and consider natural heritage, rural and coastal character and identity in future local municipal planning strategies that follows the direction of the future Culture and Heritage Priorities Plan
	Collaborate with the provincial and federal governments on parks system planning
Open Space Classification	Establish an approach to the organization of open space that conserves and shapes a network to reflect multiple landscape scales and settlement types as follows:
	• A region-wide open space system that includes regional scale greenways and parks that provides sustainable public access to natural systems with passive recreation opportunities and serves an important ecological protection and cultural function.
	<ul> <li>A community-wide open space system that serves the public with community scale greenways and parks that are independently sustainable but also provide connections to key points in the Regional system</li> </ul>
	<ul> <li>A local and walkable open space system that serves the public with neighbourhood scale greenways and parks that are independently sustainable but also provide connections to key points in the community and region wide system.</li> </ul>
	Revise the Parks Classification System and service standards and guidelines to better reflect the HGNP to guide land acquisition, divestment, park programming and land management with consideration for:
	<ul> <li>A range of open spaces appropriate to different settlement types, service needs, access (walkability or drive time), population density and ecological and cultural values</li> </ul>
	Service levels for park distribution that reflect settlement types
	A parks system that is linked by greenways, civic open spaces, and natural areas
	A comprehensive land analysis process to select and prioritize land based on natural environment conservation, recreation and cultural indicators
	Prioritize environmental stewardship principles in the siting, design and development of parks, corridors and public lands
	Create Regional Parks, as resources and circumstances allow, by focusing first on those priorities identified in the Regional Plan
	Conduct an open space and service analysis to determine the need for new regional parks and/or greenways based on a gap assessment and high value areas in the following locations:
	<ul><li>Purcell's Cove Backlands</li><li>Dartmouth Eastern Shore</li></ul>
	Halifax Peninsula North

Connectivity	Improve connectivity between Municipal parks and greenways with Provincial parks and wilderness areas to enhance access to nature and work with the Province to identify areas with the highest opportunity to access by foot, bike, or transit.
	Prepare a comprehensive Corridor Plan that includes:
	An inventory and mapping of existing formal and informal recreation trails and active transportation corridors
	Priorities for corridor connections to link residential areas with key destinations
	The integration with major regional trail systems
	A promotional program for the regional parks and corridor system.
	Focus investment on filling gaps in the park system by acquiring new connections at strategic points with the greatest service delivery, conservation and/or community-shaping impact
	Focus on key corridor links within and between major settlement areas and within the regional greenway system to connect more people by foot and bicycle to major destinations
	Ensure the HRM Integrated Mobility Plan addresses active transportation as a key component of the green network in addition to the transportation network
	Establish requirements for greenway connectivity in development agreements and subdivision plans and revise the quality of land and usable land definitions accordingly
	Identify and prioritize regionally significant high-value open space lands and waters for their potential as regional parkland or for greenway connectivity
	Consider shoreline access and trails along water routes, if appropriate
Investment	Adopt a strategic decision-making approach to prioritize park and open space assets
	Acquire adaptable and multipurpose lands to meet the evolving needs of residents and community life cycles
	Focus acquisition on filling gaps, creating flexible spaces, conserving representative land and contributing to existing public open space holdings
	Improve public access to lakes, coastal areas, beaches and water routes
	Acquire new parkland that can replace or consolidate small existing parks that are under-functioning
	Focus on developing and improving large natural areas and connected parks and open spaces rather than small isolated parcels
	Update the Subdivision Bylaw to implement the objectives of the HGNP
	Ensure that all new development, not only subdivision development, helps to fund and improve parkland
Integrating	Protect and manage parks, greenways and other open spaces for their eco-services function
Ecology and Parks Planning	Develop environmental and cultural stewardship criteria for parks and open spaces
	Protect well-vegetated riparian corridors
	Build a system of stepping stones (patches of suitable habitat to help protect core areas and allow species to move between areas) within and surrounding all major settlement areas
	Recognize the role of parks and natural areas in managing climate change
	Establish ecological standards and priorities for green streets and trails
	Promote the awareness of dark night skies and support dark sky protection efforts
	Collaborate with land conservation organizations on parks planning and potentially operations and maintenance

# Community Shaping

community shaping		
Alignment with the Regional Plan	Review and update policies that encourage development within centres to consider open space objectives identified under the HGNP	
	When reviewing or revisiting the Regional Plan, ensure it respects areas of ecological importance, water security areas, recreational networks and cultural landscapes, as shown on maps 6 through 9	
Local Planning	Use the maps in the HGNP to identify and plan for areas of conservation and recreation and to inform land-use planning decisions by identifying important ecosystems, cultural assets, landscape elements and habitats before development commences	
	Ensure master planning in growth areas considers corridors, environmental and heritage resources, visible community boundaries and public amenity	
	Expand the role of regional parks as a tool for shaping urban boundaries	
	Consider the green network, parks planning (including acquisition) and conservation planning in local municipal planning strategies or other policy documents	
	When planning new subdivisions, identify how the proposed development is integrated within the larger recreational network and preserves landscape connectivity.	
	Locate and design parks and open spaces to connect with complete streets, greenways, active transportation routes and other networks.	
	Identify and protect strategic parcels, blocks and corridors that increase landscape and/or recreational connectivity, provided opportunities for stormwater control, promote food production and encourage play and learning	
	Integrate undisturbed land in new development to promote biodiversity	
	Encourage the remediation and redevelopment of brownfield sites	
Planning Tools	Review the location and role of existing urban reserves and urban settlement boundaries in concert with the HGNP	
	Explore the feasibility of an environmental reserve zone and the necessary Charter amendments needed to allow HRM to dedicate land for environment conservation during subdivision.	
	Update the conservation design policies to recognize identified conservation areas and corridors	
	Use conservation-based Land Suitability Assessments for all new greenfield developments	
	Update rural policies and zoning regulations to reduce conflicts between resource development, housing and tourism and support distinct village character and form	
Infrastructure	Incorporate the principles of green infrastructure into community, road, infrastructure and open space design	

# Cultural Landscapes

Cultural Landscape Planning	Adopt the Cultural Landscape Framework Study as the basis for future cultural landscape study in HRM and as a key component of the Culture and Heritage Priorities Plan (CHPP).
	Develop conservation plans for potential cultural landscapes identified through the HGNP by employing best practices for the management of cultural studies contained in the Cultural Landscape Framework Study.
	Retain and expand the Experts Working Committee, developed through the Cultural Landscape Framework Study, as a body of expertise and knowledge to inform future cultural landscape work.
	Utilize the Culture and Heritage Priorities Plan to build upon the Cultural Landscape Framework Study to develop a Cultural Landscape Program.
Partnerships	Strengthen the relationship with representatives of the Mi'kmaq and Aboriginal communities and engage to test and expand on the findings of the Cultural Landscape Framework Study.
	Maintain the dialogue with the Provincial Department of Communities, Culture and Heritage as they institute changes to the Heritage Property Act and associated programs affecting cultural landscapes.
Traditional Skills	Recognize culturally/historically significant places in relation to food and traditional skills when evaluating cultural landscapes.