

P.O. Box 1749 Halifax, Nova Scotia B3J 3A5 Canada

> Item No. 14.1.4 Halifax Regional Council November 22, 2016

TO: Mayor Savage and Members of Halifax Regional Council

Original Signed by

SUBMITTED BY:

Jacques Dubé, Chief Administrative Officer

Original Signed by

Jane Fraser, Acting Deputy Chief Administrative Officer

DATE: September 16, 2016

SUBJECT: Case CA0108: Street Naming from June 1 – July 31, 2016

ORIGIN

Street naming requests submitted through new subdivision applications and development agreement cases from June 1 to July 31, 2016.

LEGISLATIVE AUTHORITY

Halifax Regional Municipality Charter, s.323 "The Council may... (c): by policy, name or rename any street or private road;"

By-law C-300, Respecting Civic Addressing

Administrative Order #29, Respecting HRM Civic Addressing Policies

RECOMMENDATION

It is recommended that Halifax Regional Council adopt the proposed amendments to Administrative Order 29 Respecting HRM Civic Addressing Policies as set out in Attachment A of this report in order to approve the naming of eight new public streets and three new private lanes as identified in Attachment B and Maps 1-4.

BACKGROUND

Halifax Regional Municipality's Charter allows for Regional Council to name and rename any street or private lane by policy. As per the staff report of November 24, 2015, Regional Council officially approves all new street names for public streets and private lanes. Prior to November of 2015, staff were approving the naming and renaming of any new public streets or private lanes. Due to a change in the interpretation of the HRM Charter, and HRM's Civic Addressing Policies and By-law, Council must now approve all street names. To enable staff to approve street names, an amendment to the HRM Charter is required.

Civic Addressing Policy and By-law

The Civic Addressing By-law (C-300) requires that all names must be approved in accordance with the Civic Addressing Policies. Schedule A of the Policy contains the guidelines that must be followed for all new street or lane names (see Attachment C). Names are required for those streets or lanes which are submitted through:

- a) the subdivision process for new public street and new private lane and;
- b) the application process for existing un-named private lanes.

The Civic Addressing By-law defines a private lane as any street, road or travel way which serves three or more structures or facilities and is not owned by Halifax Regional Municipality or the Province of Nova Scotia. Therefore, all private lanes providing access to three or more structures or facilities must be named.

DISCUSSION

The following lists of street names have been reviewed in keeping with HRM's Civic Addressing Policies and By-law and staff advise that all of the proposed names are consistent with the Policies and By-law. Attachment B provides a more detailed discussion on each recommendation, including an evaluation of the names in relation to the Policies and By-law. Therefore, it is recommended that Regional Council approve all names, as contained in Attachment A.

Proposed Street Namings

1. Public Street Naming

Proposed Name	Community	Origin	Мар	Rationale For Naming
Boyne Court	Eastern	Created through	1	New public streets shall be
Boyne Court	Passage	subdivision #15469	'	named
Castlebridge Lane	Eastern	Created through	1	New public streets shall be
Castleblidge Larie	Passage	subdivision #15469	ı	named
Kerri Lea Lane	Eastern	Created through	4	New public streets shall be
Rem Lea Lane	Passage	subdivision #15469	'	named
Kinsale Court	Eastern	Created through	1	New public streets shall be
Kilisale Court	Passage	subdivision #15469	ı ı	named
Marble Court	Halifax	Crested through	2	New public streets shall be
Marble Court	Пашах	subdivision#17862		named
Onyx Crescent	Halifax	Crested through	2	New public streets shall be
Onlyx Crescent	Παιπαχ	subdivision#17862		named
Titanium Crescent	Halifax	Crested through	2	New public streets shall be
Titaliiuiii Ciesceiii	I Idiliax	subdivision#17862		named
Travertine Court	Halifax	Crested through	2	New public streets shall be
rravertifie Court	ιιαιιιαχ	subdivision#17862		named

2. Private Lane Naming

Proposed Name	Community	Origin	Мар	Admin Order Criteria
Duckcove Court	Hubley	Created through Open Space Development Agreement Case 16559	3	Lane will services at least 3 structures
Scaup Landing	Hubley	Created through Open Space Development Agreement Case 16559	3	Lane will services at least 3 structures
Fairhaven Way	Middle Sackville	Created through subdivision #17842	4	Lane will services at least 3 structures

FINANCIAL IMPLICATIONS

The costs associated with the Administration of the HRM's Civic Addressing By-law and Administrative Order can be accommodated within the 2016-2017 operating budget for C420 Planning - Subdivision and Development. A total of seven new private lane signs and two public street signs are required. The costs for three private lane signs and the eight public signs will be the responsibility of the property owners.

RISK CONSIDERATION

There are no significant risks associated with the recommendations contained within this report.

COMMUNITY ENGAGEMENT

The community engagement process is consistent with the intent of the HRM Community Engagement Strategy. The level of community engagement was notification and/or consultation with affected property owners in accordance with the HRM Civic Addressing By-law [Section 4(2)]. As per the standard consultation process all relevant property owners and tenants were notified and/or consulted by letter.

ENVIRONMENTAL IMPLICATIONS

No environmental implications were identified.

ALTERNATIVE

Regional Council may choose not to approve some or all of the street namings as contained in Attachment A. This alternative is not recommended as these street names meet the street naming criteria set out in HRM's Civic Addressing Policies (Administrative Order 29).

ATTACHMENTS

Map 1: Boyne Court, Castlebridge Lane, Kerri Lea Lane, Kinsale Court, Eastern Passage Map 2: Marble Court, Onyx Crescent, Titanium Crescent, Travertine Court, Halifax

Map 3: Duckcove Court, Scaup Landing, Hubley

Map 4: Fairhaven Way, Middle Sackville
Attachment A: Amending Administrative Order #29
Attachment B: Details of Proposed Street Naming

Attachment C: Administrative Order #29 Schedule A - Street Naming Guidelines

A copy of this report can be obtained online at http://www.halifax.ca/council/agendasc/cagenda.php then choose the appropriate meeting date, or by contacting the Office of the Municipal Clerk at 902.490.4210, or Fax 902.490.4208.

Report Prepared by: Gayle MacLean, Civic Addressing Coordinator, 902,490.4105

Report Approved by:

Kelly Denty, Manager of Current Planning, 902.490.4800

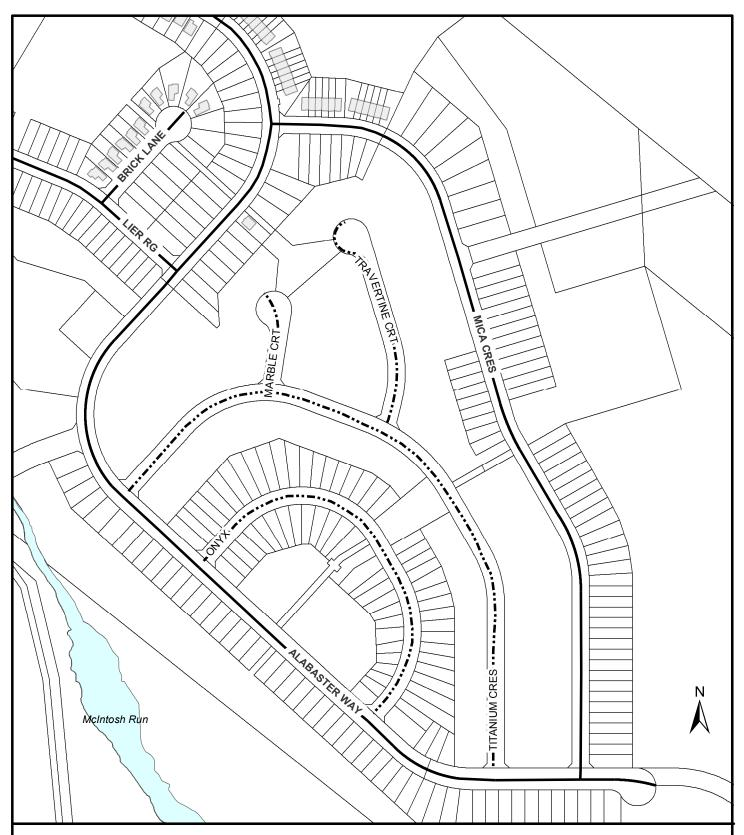
Report Approved by: Bob Bjerke, Chief Planner and Director, Planning and Development, 902.490.1627



--- New Public Street



This map was compiled by the staff of the Civic Addressing Program. Halifax Regional Municipality Civic Addressing takes responsibility only for civic address information portrayed in the map and does not guarantee the accuracy of any representation on this plan.




Map 2 - Marble Court, Onyx Crescent, Titanium Crescent, and Travertine Court Halifax

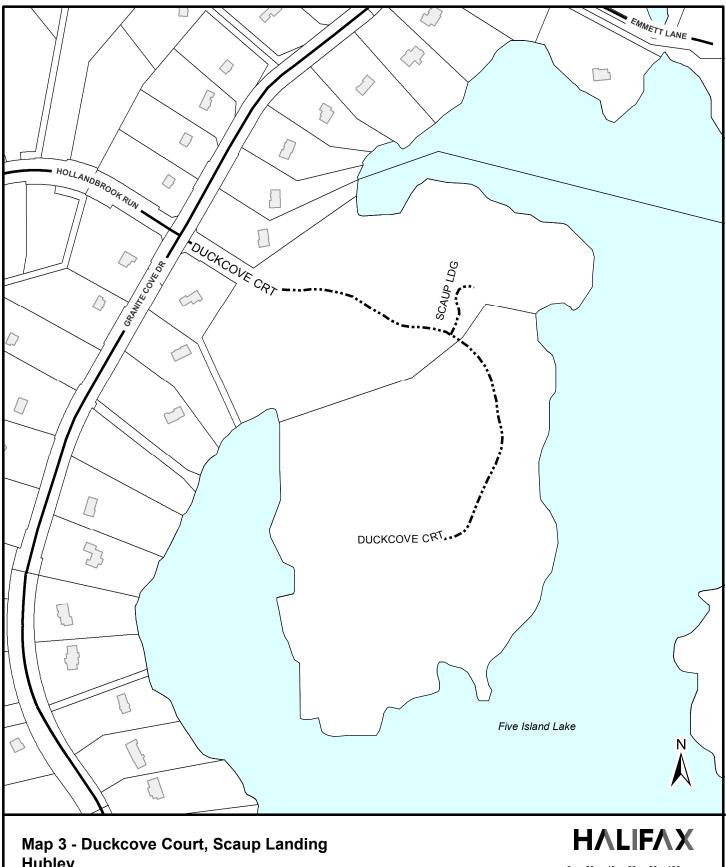
Legend

--- New Public Street

HΛLIFΛX

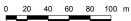


This map was compiled by the staff of the Civic Addressing Program. Halfax Regional Municipality Civic Addressing takes responsibility only for civic address information portrayed in the map and does not guarantee the accuracy of any representation on this plan.

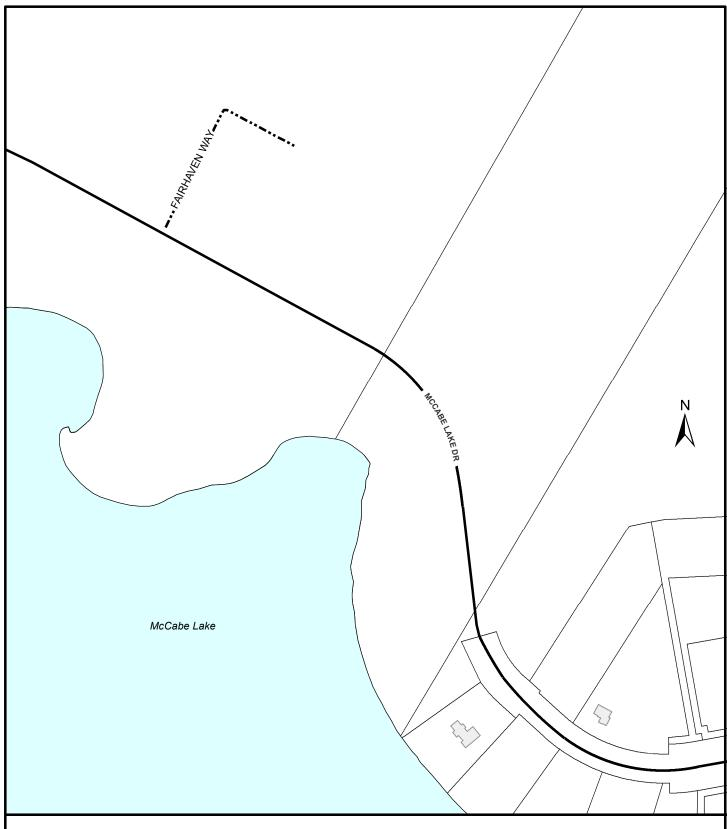


Hubley

--- New Private Road




This map was compiled by the staff of the Civic Addressing Program. Halfax Regional Municipality Chic Addressing takes responsibility only for civic address information portrayed in the map and does not guarantee the accuracy of any representation on this plan.



Map 4 - Fairhaven Way, Middle Sackville

--- New Private Road

HALIFAX



This map was compiled by the staff of the Civic Addressing Program. Halfax Regional Municipality Civic Addressing takes responsibility only for civic address information portrayed in the map and does not guarantee the accuracy of any representation on this plan.

Attachment A:

(Amending Administrative Order #29)

HALIFAX REGIONAL MUNICIPALITY ADMINISTRATIVE ORDER 29 RESPECTING HRM CIVIC ADDRESSING POLICIES

BE IT RESOLVED that Administrative Order 29, Respecting HRM Civic Addressing Policies, is further amended as follows:

1. Schedule C is amended row starting "Bradford"	l by adding	the following row after the row	starting "Boylan" and before the	
BOYNE	COURT	EASTERN PASSAGE	Date of Council Approval	
2. Schedule C is further at the row starting "Castlestone"	mended by	adding the following row after t	he row starting "Casa" and before	
CASTLEBRIDGE	LANE	EASTERN PASSAGE	Date of Council Approval	
3. Schedule C is further as before the row starting "Dugge		adding the following row after t	he row starting "Dronachy" and	
DUCKCOVE	COURT	HUBLEY	Date of Council Approval	
4. Schedule C is further as before the row starting "Fairwi		adding the following row after the	he row starting "Fahie" and	
FAIRHAVEN	WAY	MIDDLE SACKVILLE	Date of Council Approval	
5. Schedule C is further as before the row starting "Keyes		adding the following row after t	he row starting "Kernwood" and	
KERRI LEA	LANE	EASTERN PASSAGE	Date of Council Approval	
6. Schedule C is further as before the row starting "Kirby"		adding the following row after t	he row starting "Kinross" and	
KINSALE	COURT	EASTERN PASSAGE	Date of Council Approval	
7. Schedule C is further as before the row starting "Marge		adding the following row after t	he row starting "Manetail" and	
MARBLE	COURT	HALIFAX	Date of Council Approval	
8. Schedule C is further amended by adding the following row after the row starting "Ollies" and before the row starting "Opal":				
ONYX	CRES	HALIFAX	Date of Council Approval	

9.	Schedule C is further amended by adding the following row after the row starting "Saxbury" and
before	the row starting "Scholars":

SCAUP	LANDING	HUBLEY	Date of Council Approval
JOCAGI		I HODEL I	Date of Council Approval

10. Schedule C is further amended by adding the following row after the row starting "Tinder" and before the row starting "Tony":

TITANIUM	CRES	HALIFAX	Date of Council Approval
I III ANION	CKES		Date of Council Approval

11. Schedule C is further amended by adding the following row after the row starting "Transport" and before the row starting "Treetop":

TRAVERTINE COUR	HALIFAX	Date of Council Approval
-----------------	---------	--------------------------

Attachment B: Details of Proposed Street Naming

1. Public Street Names:

a) Boyne Court, Eastern Passage

Reason for the naming:

This public street was created through subdivision #15469 (Map 1).

Civic Addressing
By-law/Policy:

Halifax Regional Municipality's Charter allows for Regional Council to name and rename any street or private road in accordance with the Civic Addressing Policies as submitted through the subdivision process for new public streets

and new private roads

HRM Civic Addressing

Public Safety
Committee:

The Committee does not provide recommendations on new public street

names.

<u>Proposed Name:</u> Boyne Court - This name was suggested by the developer. This name meets

the street naming criteria laid out in the Policies.

Recommendation: In accordance with the By-law and Policies, civic addressing staff

recommends that the new public street, as shown on Map 1, be named Boyne

Court.

b) Castlebridge Lane, Eastern Passage

Reason for the naming:

This public street was created through subdivision #15469 (Map 1).

Civic Addressing
By-law/Policy:

Halifax Regional Municipality's Charter allows for Regional Council to name and rename any street or private road in accordance with the Civic Addressing Policies as submitted through the subdivision process for new public streets

and new private roads

HRM Civic Addressing

Public Safety
Committee:

The Committee does not provide recommendations on new public street

names.

<u>Proposed Name:</u> Castlebridge Lane - This name was suggested by the developer. This name

meets the street naming criteria laid out in the Policies.

Recommendation: In accordance with the By-law and Policies, civic addressing staff

recommends that the new public street, as shown on Map 1, be named

Castlebridge Lane.

c) Kerri Lea Lane, Eastern Passage

Reason for the naming:

This public street was created through subdivision #15469 (Map 1).

Civic Addressing
By-law/Policy:

Halifax Regional Municipality's Charter allows for Regional Council to name and rename any street or private road in accordance with the Civic Addressing Policies as submitted through the subdivision process for new public streets and new private roads

HRM Civic Addressing
Public Safety

The Committee does not provide recommendations on new public street names.

Proposed Name:

Committee:

Kerri Lea Lane - This name was suggested by the developer. This name meets the street naming criteria laid out in the Policies.

Recommendation:

In accordance with the By-law and Policies, civic addressing staff recommends that the new public street, as shown on Map 1, be named Kerri Lea Lane.

d) Kinsale Court, Eastern Passage

Reason for the naming:

This public street was created through subdivision #15469 (Map 1).

Civic Addressing
By-law/Policy:

Halifax Regional Municipality's Charter allows for Regional Council to name and rename any street or private road in accordance with the Civic Addressing Policies as submitted through the subdivision process for new public streets and new private roads

HRM Civic Addressing
Public Safety

Public Safety
Committee:

The Committee does not provide recommendations on new public street names.

Proposed Name:

Kinsale Court - This name was suggested by the developer. This name meets the street naming criteria laid out in the Policies.

Recommendation:

In accordance with the By-law and Policies, civic addressing staff recommends that the new public street, as shown on Map 1, be named Kinsale Court.

e) Marble Court, Halifax

Reason for the naming:

This public street was created through subdivision #17862 (Map 2).

Civic Addressing
By-law/Policy:

Halifax Regional Municipality's Charter allows for Regional Council to name and rename any street or private road in accordance with the Civic Addressing Policies as submitted through the subdivision process for new public streets and new private roads

HRM Civic Addressing
Public Safety
Committee:

The Committee does not provide recommendations on new public street names.

Proposed Name:

Marble Court - This name was suggested by the developer. This name meets the street naming criteria laid out in the Policies.

Recommendation:

In accordance with the By-law and Policies, civic addressing staff recommends that the new public street, as shown on Map 2, be named Marble Court.

f) Onyx, Crescent, Halifax

Reason for the naming:

This public street was created through subdivision #17862 (Map 2).

Civic Addressing
By-law/Policy:

Halifax Regional Municipality's Charter allows for Regional Council to name and rename any street or private road in accordance with the Civic Addressing Policies as submitted through the subdivision process for new public streets and new private roads

HRM Civic Addressing
Public Safety
Committee:

The Committee does not provide recommendations on new public street names.

Proposed Name:

Onyx Crescent - This name was suggested by the developer. This name meets the street naming criteria laid out in the Policies.

Recommendation:

In accordance with the By-law and Policies, civic addressing staff recommends that the new public street, as shown on Map 2, be named Onyx Crescent.

g) Titanium Crescent, Halifax

Reason for the naming:

This public street was created through subdivision #17862 (Map 2).

Civic Addressing
By-law/Policy:

Halifax Regional Municipality's Charter allows for Regional Council to name and rename any street or private road in accordance with the Civic Addressing Policies as submitted through the subdivision process for new public streets and new private roads

HRM Civic Addressing
Public Safety
Committee:

The Committee does not provide recommendations on new public street names.

Halli

<u>Proposed Name:</u> Titanium Crescent - This name was suggested by the developer. This name

meets the street naming criteria laid out in the Policies.

Recommendation: In accordance with the By-law and Policies, civic addressing staff

recommends that the new public street, as shown on Map 2, be named

Titanium Crescent.

h) Travertine Court, Halifax

Reason for the naming:

This public street was created through subdivision #17862 (Map 2).

Civic Addressing
By-law/Policy:

Halifax Regional Municipality's Charter allows for Regional Council to name and rename any street or private road in accordance with the Civic Addressing Policies as submitted through the subdivision process for new public streets

and new private roads

HRM Civic Addressing

Public Safety Committee: The Committee does not provide recommendations on new public street

names.

<u>Proposed Name:</u> Travertine Court - This name was suggested by the developer. This name

meets the street naming criteria laid out in the Policies.

Recommendation: In accordance with the By-law and Policies, civic addressing staff

recommends that the new public street, as shown on Map 2, be named

Travertine Court.

2. Private Lane Namings:

a) Duckcove Court, Hubley

Reason for the naming:

This private lane was created through open space development agreement.

case #16559 (Map 3)

Civic Addressing
By-law/Policy:

Halifax Regional Municipality's Charter allows for Regional Council to name and rename any street or private road in accordance with the Civic Addressing Policies as submitted through the subdivision process for new public streets

and new private roads

HRM Civic Addressing

Public Safety Committee: The Committee does not provide recommendations on new private lane

names.

<u>Proposed Name:</u> Duckcove Court - This name was suggested by the developer. This name

meets the street naming criteria laid out in the Policies.

Recommendation: In accordance with the By-law and Policies, civic addressing staff

recommends that the new private lane, as shown on Map 3, be named Duckcove Court. As this private lane naming is the result of an open space development agreement, the developer will be responsible for the installation

cost of the private lane sign.

b) Scaup Landing, Hubley

Reason for the naming:

This private lane was created through open space development agreement.

case #16559 (Map 3)

Civic Addressing By-law/Policy:

Halifax Regional Municipality's Charter allows for Regional Council to name and rename any street or private road in accordance with the Civic Addressing Policies as submitted through the subdivision process for new public streets

and new private roads

HRM Civic Addressing

Public Safety Committee:

The Committee does not provide recommendations on new private lane

names

<u>Proposed Name:</u> Scaup Landing - This name was suggested by the developer. This name

meets the street naming criteria laid out in the Policies.

Recommendation: In accordance with the By-law and Policies, civic addressing staff

recommends that the new private lane, as shown on Map 3, be named Scaup

Landing. As this private lane naming is the result of an open space

development agreement, the developer will be responsible for the installation

cost of the private lane sign

c) Fairhaven Way, Middle Sackville

Reason for the naming:

This private lane was created through subdivision #17842 (Map 4).

Civic Addressing
By-law/Policy:

Halifax Regional Municipality's Charter allows for Regional Council to name and rename any street or private road in accordance with the Civic Addressing Policies as submitted through the subdivision process for new public streets and new private roads

HRM Civic Addressing

Public Safety Committee: The Committee does not provide recommendations on new private lane

names.

Proposed Name: Fairhaven Way - This name was suggested by the developer. This name

meets the street naming criteria laid out in the Policies.

Recommendation: In accordance with the By-law and Policies, civic addressing staff

recommends that the new private lane, as shown on Map 4, be named Fairhaven Way. As this private lane naming is the result of a subdivision, the developer will be responsible for the installation cost of the private lane sign.

Schedule A Street Naming Guidelines

General Principles

<u>Uniqueness</u> - there should be no duplication of names.

<u>Distinctiveness</u> - names that sound very similar should be avoided in order to avoid diction problems when people are making emergency calls under stress <u>Continuity</u> - a road running in one direction should have one name only and should have

the same name throughout its entire length.

Guidelines

Street Name Characteristics

- A1. No name shall be duplicated including similar names that are differentiated by street type.
- A2. No name shall sound like an existing name.
- A3. No name shall contain numbers, special characters, decimals, hyphens, apostrophes, periods, or punctuation of any kind.
- A4. No double barreled names shall be permitted except for HRM place names listed in the Nova Scotia Gazetteer or approved heritage names.
- A5. No streets names shall incorporate product, trademark or copyright names.
- A6. No name of more than 10 characters in length shall be permitted where the street type is more than 2 characters in length and no name of more than 11 characters in length shall be permitted where the street type is 2 characters in length except for HRM place names listed in the Nova Scotia Gazetteer or approved heritage names.

Street Type Definitions (new streets only)

A7. An appropriate street type shall be used as follows:

Street Type	Use Guideline currently under review	Primary Abbreviation (Database Application)	Secondary Abbreviation (Signage Application)	Notes
Avenue		AVE	AVE	
Boulevard		BLVD	BLVD	
Brae		BRAE	BR	No longer accepted
Circle		CIRC	CIR	
Close		CLOSE	CL	
Connector		CONN	CN	No longer accepted
Court		CRT	СТ	
Crescent		CRES	CR	
Crest		CREST	CRST	No longer accepted
Cross		CROSS	CRS	No longer accepted
Diversion		DIVRSN	DIV	No longer accepted
Drive		DR	DR	
East		EAST		No longer accepted
Extension		EXTN	EXT	No longer accepted
Gate		GATE	GT	
Gateway		GTWY	GWY	No longer accepted
Green		GREEN	GRN	
Grove		GROVE	GRV	
Hall		HALL	HL	No longer accepted
Heights		HTS	HTS	
Highway		HWY	HWY	
Hill		HILL	HL	
Street Type	Use Guideline currently under review	Primary Abbreviation (Database Application)	Secondary Abbreviation (Signage Application)	Notes

Landing	LNDG	LDG	
Lane	LANE	LN	
Loop	LOOP	LP	
Park	PARK	PK	
Parkway	PKY	PKY	
Path	РАТН	PTH	
Place	PLACE	PL	
Ramp	RAMP	RMP	
Ridge	RIDGE	RG	
Road	RD	RD	
Route	RTE	RTE	
Row	ROW	ROW	
Run	RUN	RUN	
Siding	SI	SI	No longer accepted
Square	SQR	SQ	No longer accepted
Street	ST	ST	
Terrace	TERR	TR	
Trail	TRL	TL	
Turn	TURN	TRN	No longer accepted
Walk	WALK	WK	
Water Access	WA		
Way	WAY	WAY	
West	WEST		No longer accepted
Woods	WOODS	WDS	No longer accepted

Italics indicates legacy street types that are no longer acceptable in HRM.

Street Network Considerations

- A8. Continuous streets shall have one name throughout their entire length.
- A9. No street name shall be continued through a right angle turn.
- A10. A continuous street intersecting the same collector road more than twice shall be given a different name.

- A11. The same name shall not be used at both ends of a loop road if the middle portion of the road has not been taken over by the Municipality.
- A12. A cul-de-sac shall have a different street name from its cross road.

Water Access

A13. Where access to a property is by water only, the street name shall be deemed to be the name of the island or waterbody as listed in the Nova Scotia Gazetteer.

Heritage Names

- A14. The use of heritage names shall be encouraged.
- A15. All street names for the community of Bedford (Municipal District 21) shall conform with the former Town of Bedford Street Naming Policy (1987)¹.

Theme Names

A16. Where street names in a neighbourhood are based on a specific theme, the name of all new street within the neighbourhood shall be consistent with the theme.

¹ This policy is currently administered by the Development Officer for the Central Region