**Re: Item No. 11.3** 





## PROJECT DATA

Lot Area: 28,386 SF

Lot Coverage: 33%

No. of Floors: 3 to 6

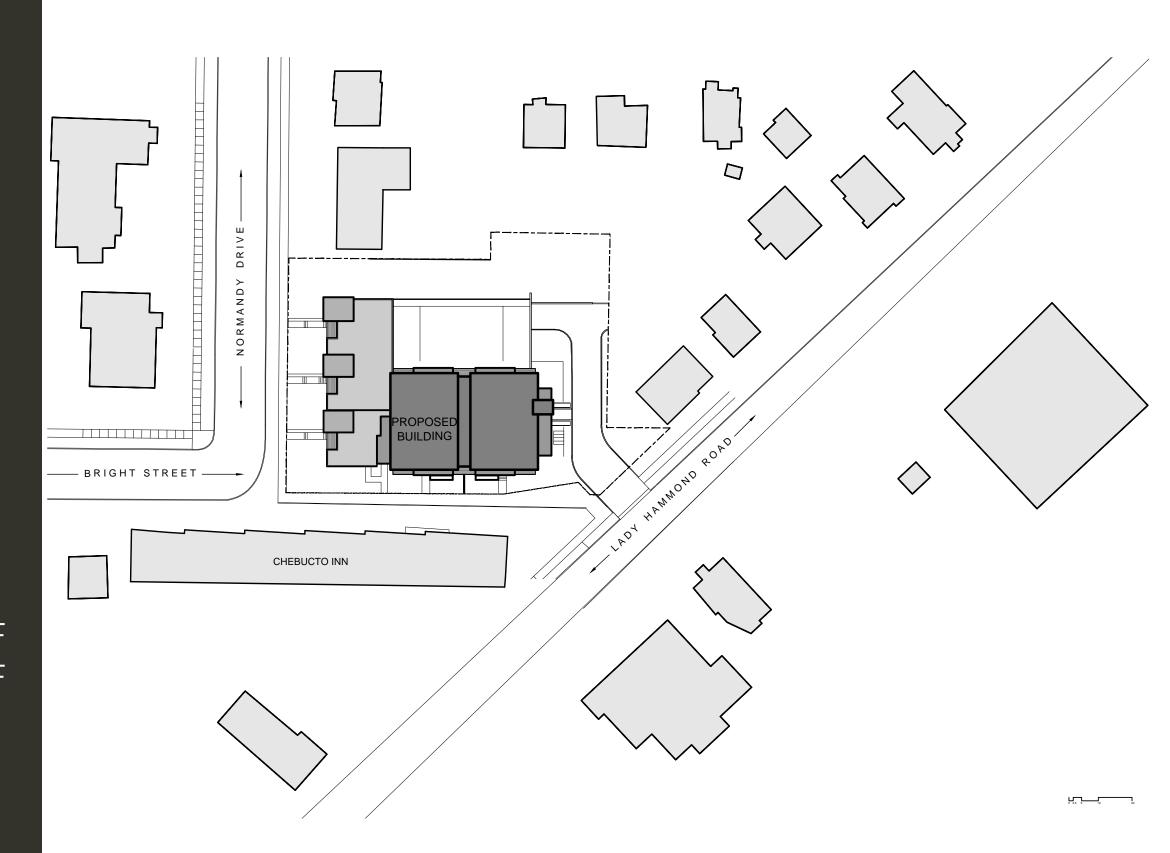
No. of Units: 41

Unit Types:

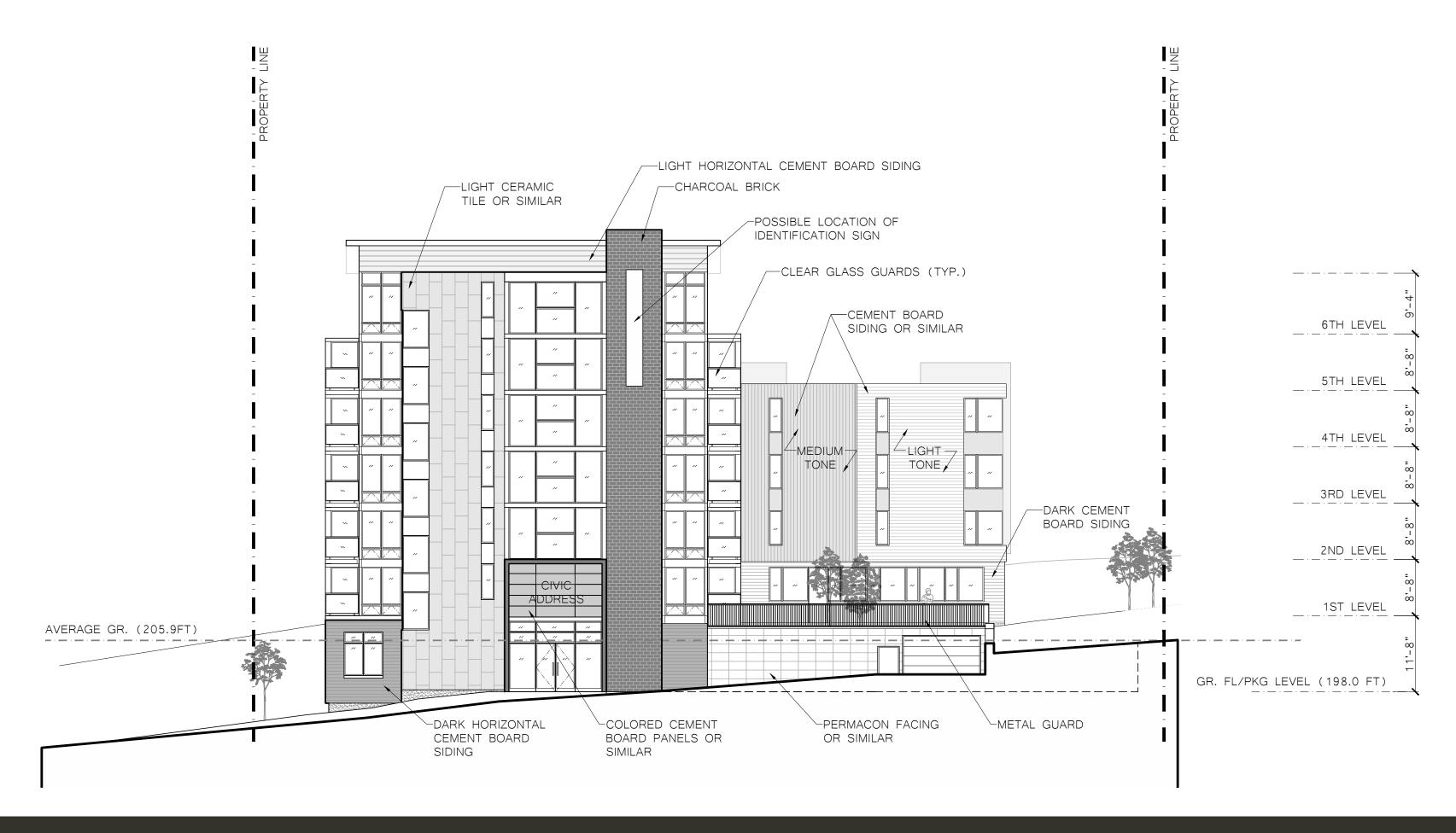
32% 1-Br 68% 2-Br

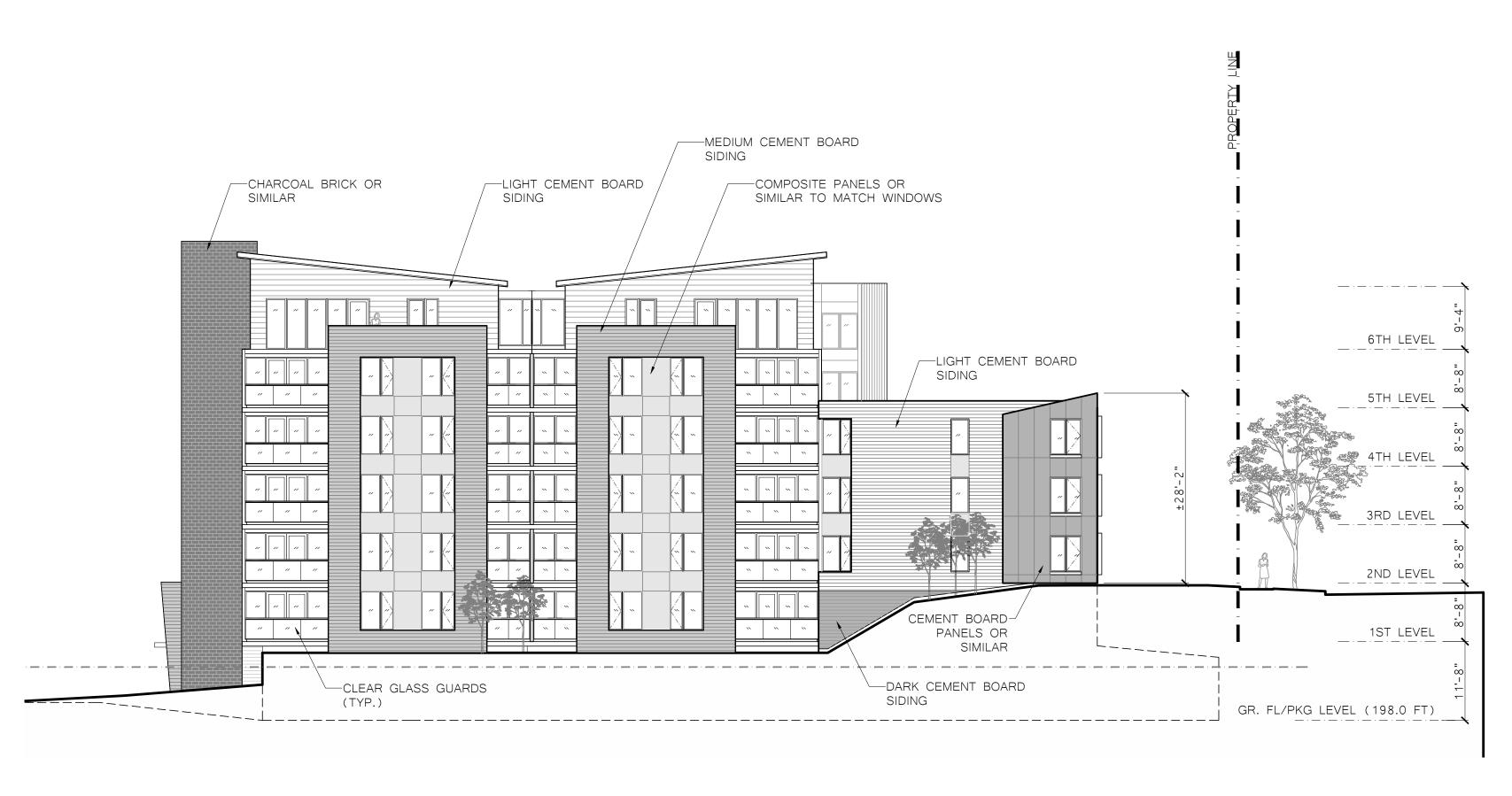
Indoor Amenity Area: 1,095 SF Outdoor Amenity Area: 3,364 SF

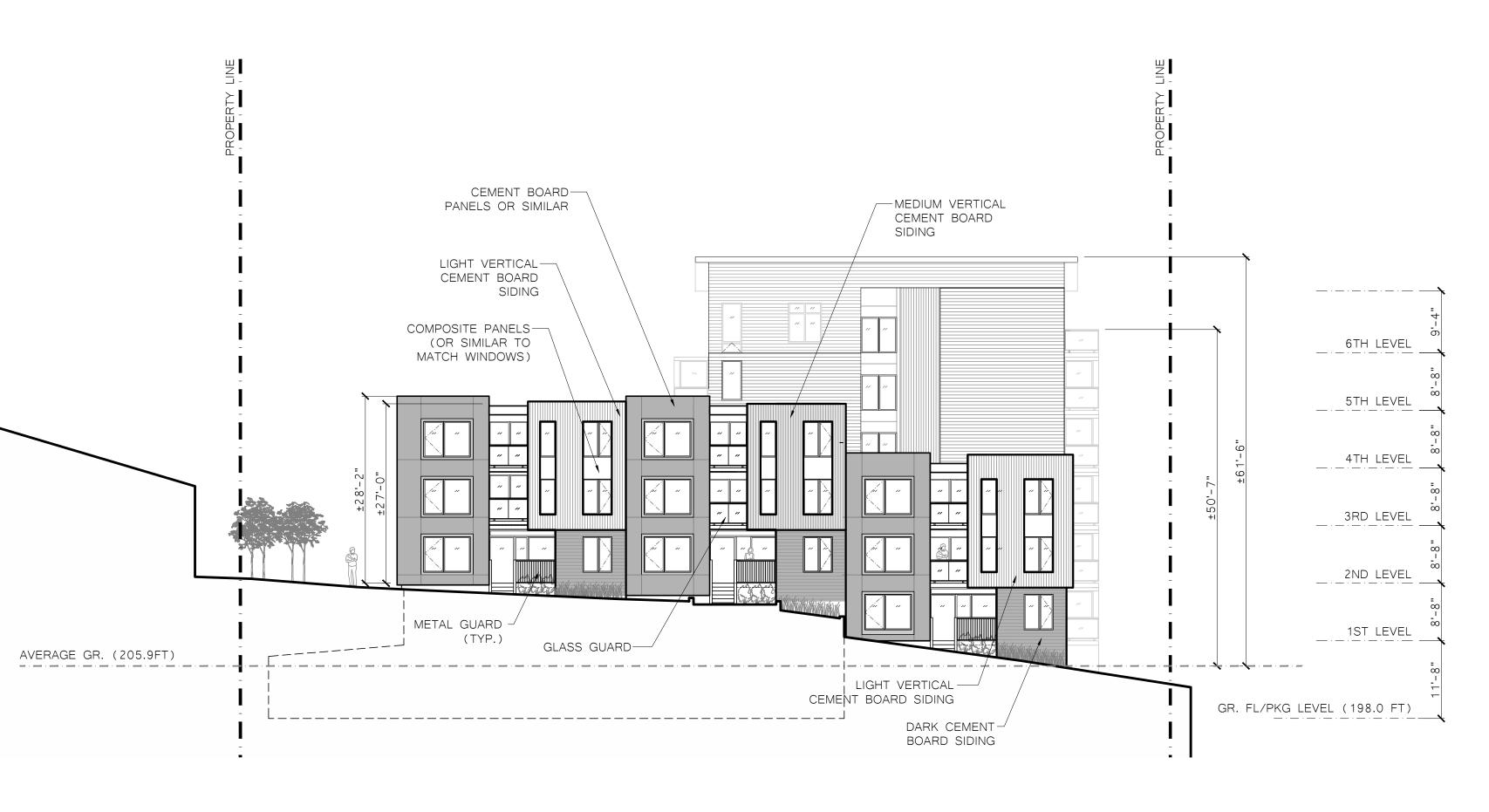
No. of Parking: 39

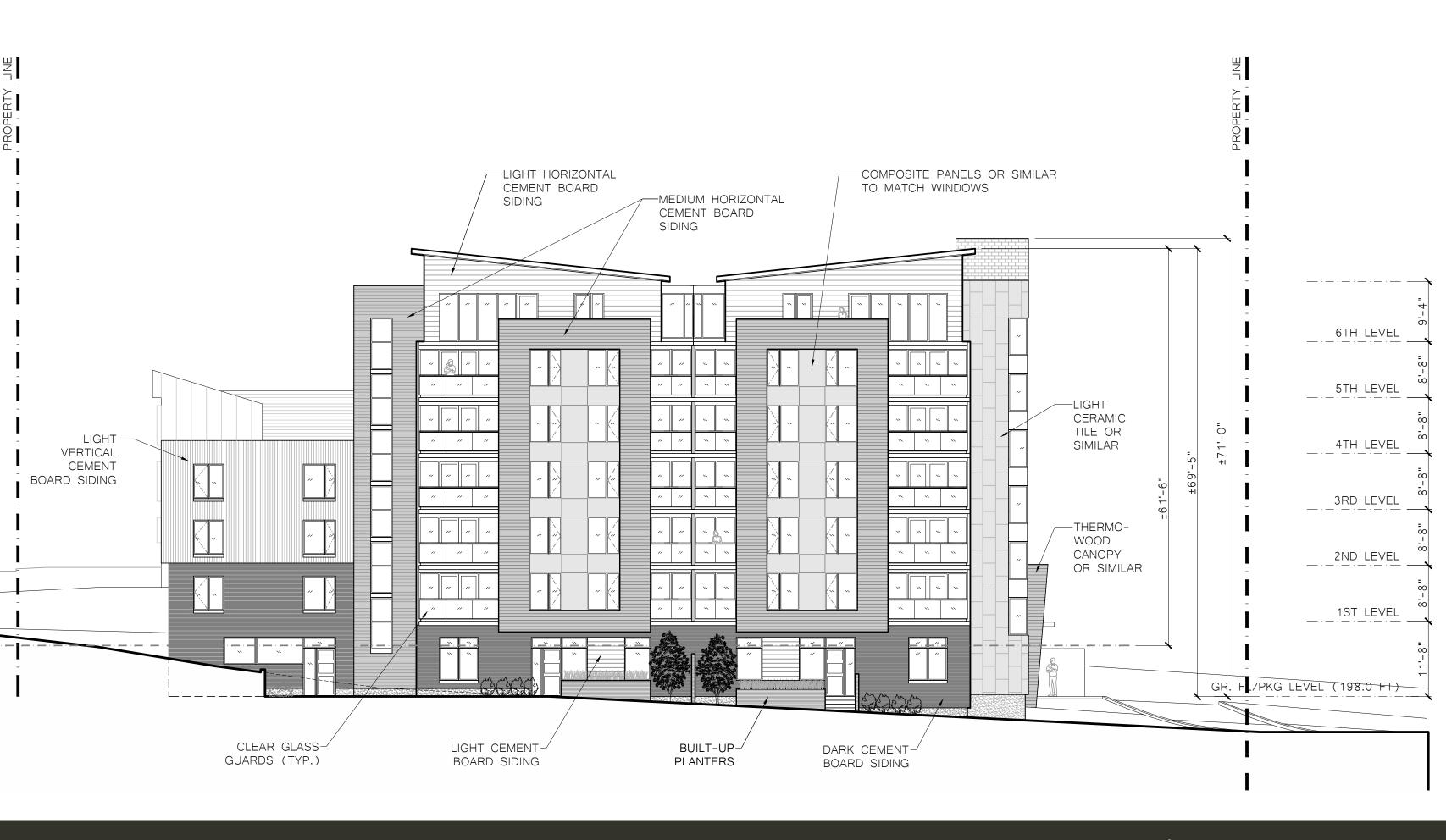






















- PROJECT MODIFICATIONS - (from PIM)

## LANDSCAPE

- tree/vegetative buffering to adjacent single family dwellings
- integrated design at entries
- articulated and varied plant species, paving and builtin planters.

## ARCHITECTURE

- simplified volumes and coordinated building materials
- increased depth and volumetric articulation facing Normandy Drive
- recessed balconies along Normandy Drive
- separate entries with integrated landscaping for all units at grade.
- reduction of balcony sizes
- clear glass balcony guards

## BUILDING HEIGHT & MASS

- increased setback to interior lot line along Normandy Drive
- reduction of 1 storey
- adjusted building siting in relation to 30 foot change in grade across site
- taller portion of building stepped down with grade change.
- overall 2 storey reduction relative to Normandy Dr. / High St.





- BEFORE / AFTER -



