#### HALIFAX

## Watershed Advisory Committee

Introduction to the Draft 'Package A' Centre Planning Documents

Attachment A

## CENTRE PLAN 2017

PLANNING & DEVELOPMENT | HALIFAX

# DRAFT REGIONAL CENTRE SECONDARY MUNICIPAL PLANNING STRATEGY PACKAGE A

**CENTRE PLAN 2018** 

The fellowing version of the Draft Regional Centre Secondary Municipal Planning Strategy - Package A has been prepared for public consultation purposes only. It does not contain comprehensive regulatory language, and is subject to change.

PLANNING & DEVELOPMENT

**HALIFAX** 







#### DRAFT REGIONAL CENTRE LAND USE BY-LAW (PACKAGE A)

The following version of the Draft Regional Centre Land Use By-law (Package A) has been prepared for public consultation purposes only. It does not contain comprehensive regulatory language, and is subject to change.


Enactment

ffective Date

ignatures

DRAFT Regional Centre LUB — February 2018

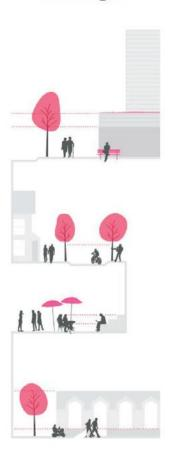




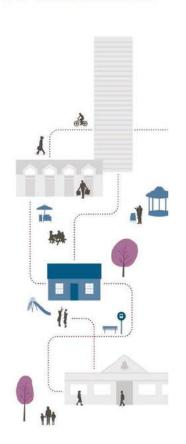
#### **Core Concepts**

The Centre Plan is divided into four chapters that state the Goals, Objectives, and Policies that will guide staff in realizing the Core Concepts of the Plan. The four core concepts are:

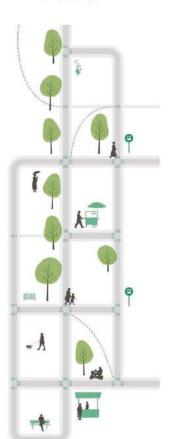
#### Human Scale Design



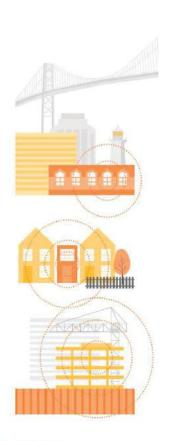
Complete Communities



Pedestrians First



Strategic Growth



**CENTRE PLAN** 

#### **H**ALIFAX

## Themes Within the Draft Plan

## Increased Focus on Urban Design

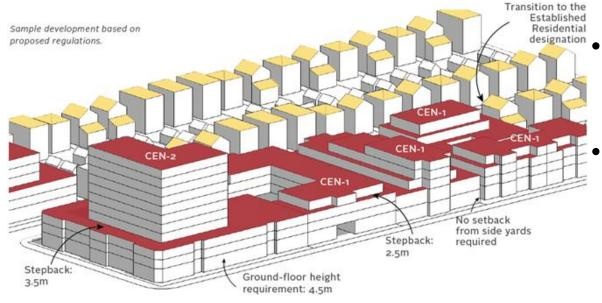
- Design Guidelines for Package A designations applied through Site Plan Approval
- Streetwalls, setbacks, and stepbacks part of updated requirements
- Transition regulations from mid-rise and highrise buildings to low-rise buildings based on adjacent zones





#### **Built Form Framework**

#### Beginning at LUB Section 78



- Proposed controls of Height, Gross Floor Area Ratio, Streetwall Height, Setbacks, and Stepbacks
  - Maximum Tower Floorplate size of 750 m<sup>2</sup>
  - Maximum overall building dimension of 40-64 metres below streetwall and 35 metres in highrise buildings

#### **Transition Rules**

Land Use By-law: Beginning at Section 109 as well as Sections 144 and 184

- Transition to Established
   Residential areas a key to the
   success of adding density to
   Package A Designations
- Transition Requirements include Setbacks, Stepbacks after a Streetwall, as well as Landscaped Buffers in some circumstances





#### Heritage

- Restoration of heritage buildings on a development site qualifies for density bonusing
- Continued planning flexibility for registered heritage properties through a development agreement option
- Future Heritage Conservation Districts and Cultural Landscapes identified;
- Continued protection of view corridors, viewplanes, and ramparts using an updated system
- Design guidelines for development that abuts or is adjacent to registered heritage buildings extended to all Package A zones





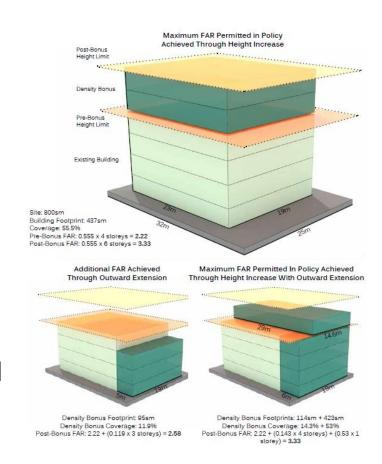
## Housing & Density Bonusing

- Mix of unit types required in multi-unit developments
- Greater location choices for shared / special care housing uses
- No vehicle parking requirements for multi-unit developments in Centres and Corridors
- Reduced rent rental housing though density bonusing in developments over GFAR of 3.5 in 'Package A' areas
- Continued investigation of government and community partnerships to address affordable housing targets



#### **Density Bonusing**

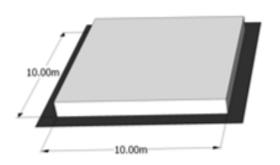
- For developments over GFAR of 3.5, and up to the maximum GFAR and height
- A defined list of eligible public benefits (heritage, affordable rental housing, affordable community cultural space public art, open space)
- Mandatory inclusion of affordable housing for 75% of the required bonus
- The required value of public benefits will be based on updated local land values
- Units to offer a rent reduced 40% from market average for a period of 15 years

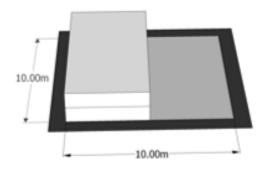


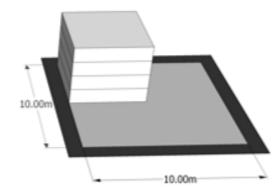
#### **Floor Area Ratio**

 $FAR = \underline{Gross Floor Area (m^2)}$   $Total Lot Area (m^2)$ 

An FAR of 1 indicates that the lot has been covered once with total floor space





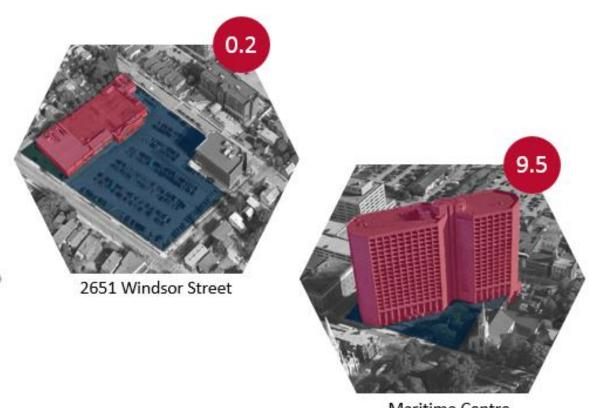


#### Floor Area Ratio Snapshot

FAR = Gross Floor Area (m<sup>2</sup>) Total Lot Area (m2)



5552 Kaye Street



Maritime Centre

#### Sustainability

- Newly permitted urban agriculture uses including chickens (hens only) and bees (one hive for most properties)
- Electric Vehicle Charging Station requirements for certain large scale developments;
- Extended requirements for 'Green Roofs' outside of the downtown
- Focus of growth in areas best served by transit





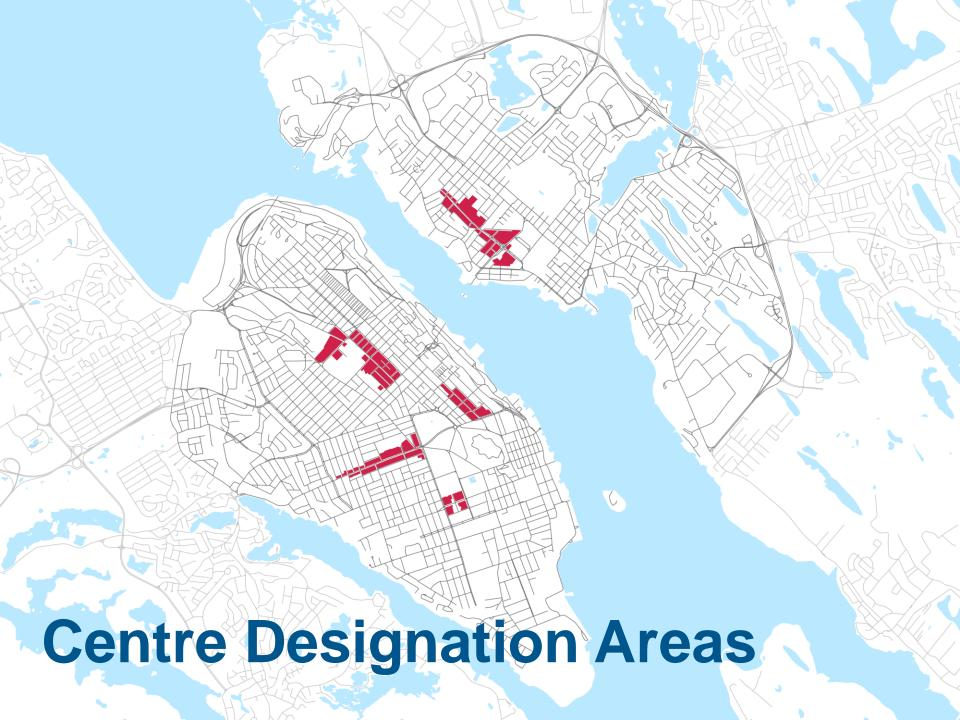
#### **Mobility & Transportation**

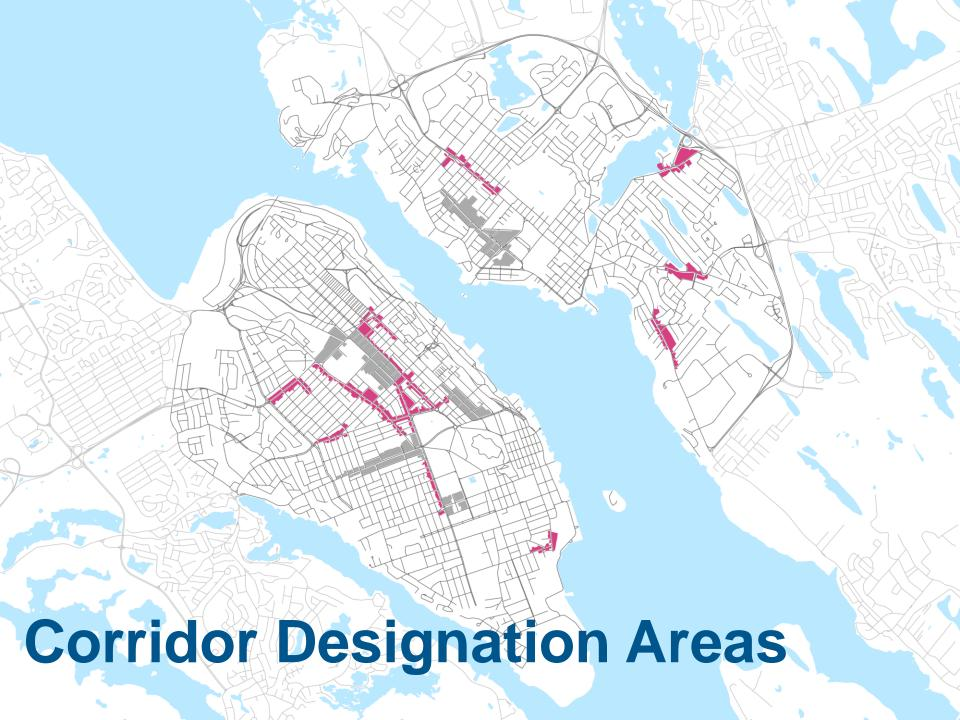
- Modernized bicycle parking requirements and spacing
- Required off-street loading space for residential and commercial uses above a certain threshold
- Growth focused strategically in Centres, and Corridors with current and proposed high frequency transit
- Mixed-use buildings permitted in all Package A zones aiding in reducing the need for travel
- Policies to encourage and require traditional street-grid connections

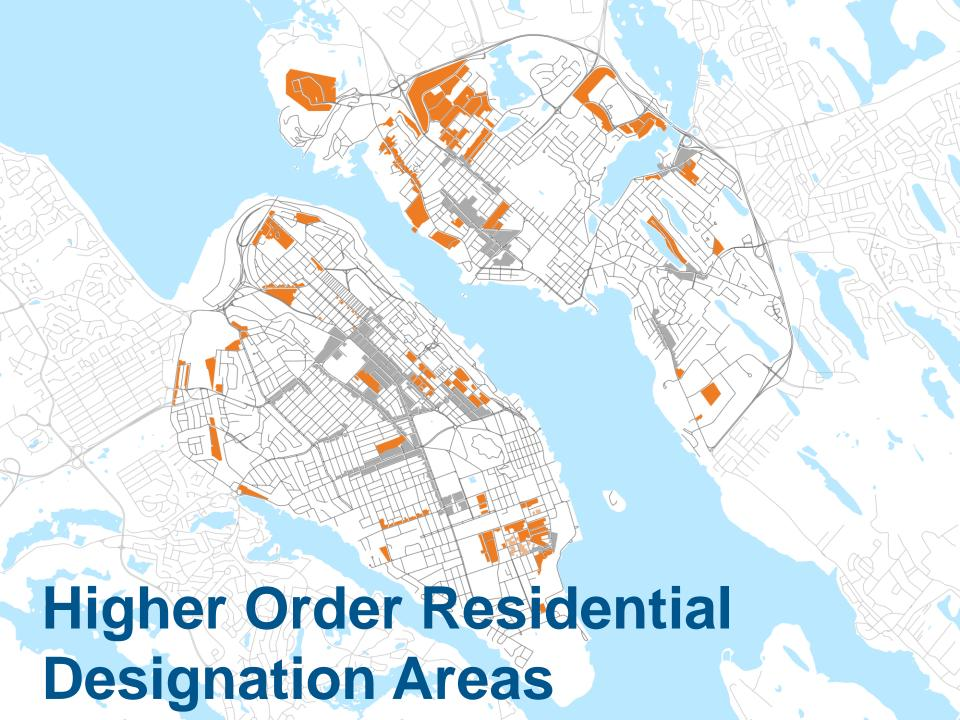


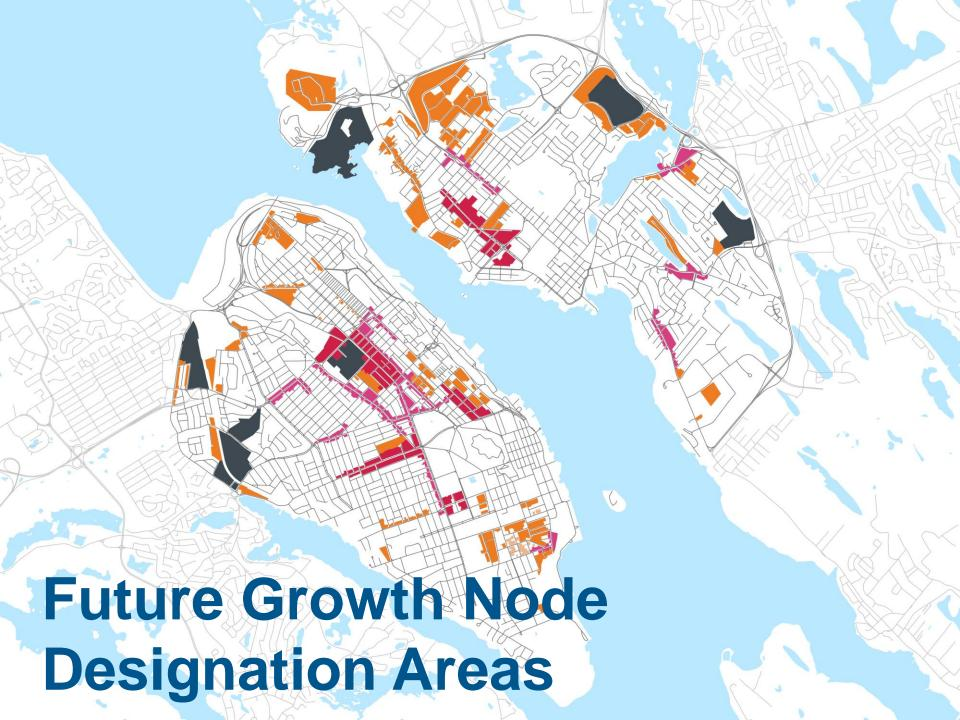
#### **H**ALIFAX

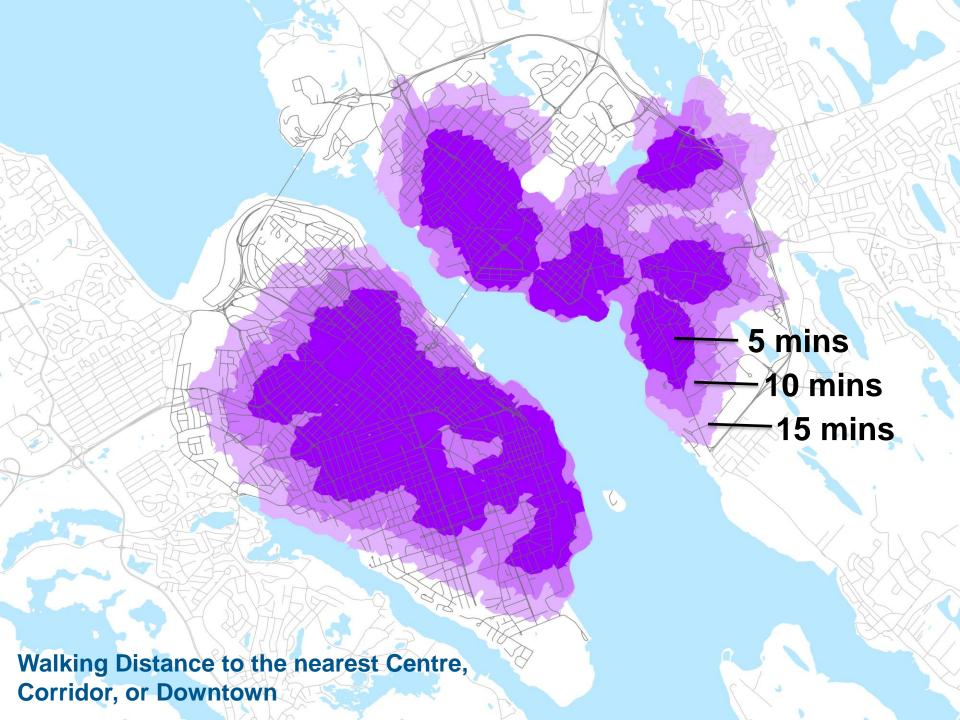
## Introducing our 4 Designations











#### **H**ALIFAX

What's to Come?

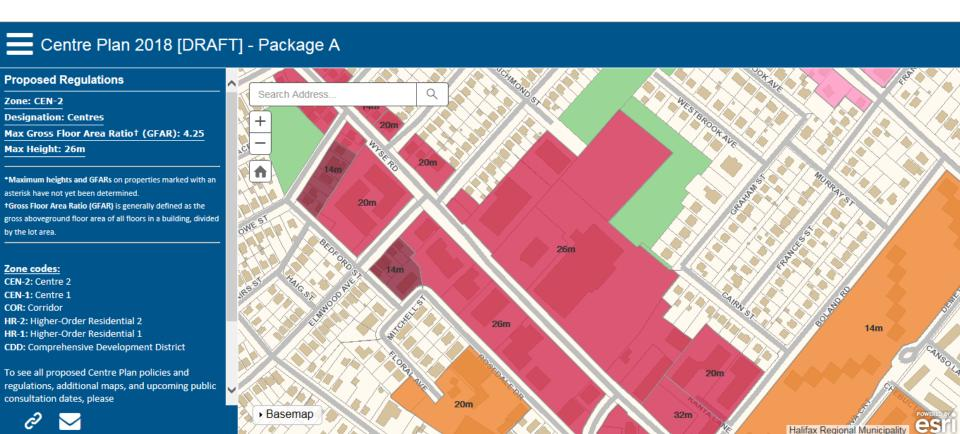
#### Public Engagement To-Date

- 50+ Roadshow presentations to organizations around the Municipality
- <u>Centreplan.ca</u> Zone 1-pagers, and other background documents
- Links to
   https://www.shapeyourcityhalifax.ca
   website containing fillable forms to
   receive feedback on SMPS, LUB,
   and Design Manual separately





#### **Interactive GIS Map**



http://www.arcgis.com/apps/InformationLookup/index.html?appid=00a11a2ea9aa487382eb7a6473e6c33c

**CENTRE PLAN** 

WITH YOUR HELP, WE'RE GOING TO TURN LET'S SHAPE THE FUTURE OF OUR CITY, TODAY CET HANDS ON AT CENTREPLAN. CA **HALIFAX** 

Questions, Comments, or Feedback:

planhrm@halifax.ca