

P.O. Box 1749 Halifax, Nova Scotia B3J 3A5 Canada

> Item No. 9.1 Halifax Regional Council June 19, 2018

TO: Mayor Savage and Members of Halifax Regional Council

Original Signed by

SUBMITTED BY:

Jane Fraser, Acting Chief Administrative Officer

DATE: May 24th, 2018

SUBJECT: H00445: Schmidtville Heritage Conservation District – Correspondence

SUPPLEMENTARY REPORT

ORIGIN

At its meeting on May 22nd, 2018, Regional Council passed the following motion:

That Halifax Regional Council defer First Reading of the Municipal Planning Strategy for Halifax, the Land Use By-law for Halifax Peninsula, Schmidtville Heritage Conservation District Plan, and the Schmidtville Heritage Conservation District By-law (Case H00445) and direct staff to prepare a supplementary report with a recommendation in response to the letter submitted by Norwood Enterprises Ltd. to Halifax and West Community Council at its meeting on May 15th, 2018, requesting changes to the Halifax Peninsula Land Use By-law amendments, prepared in support of the Schmidtville Heritage Conservation District Plan, to allow a double duplex dwelling on the vacant portion of their lot at 5560-62 Morris Street, Halifax.

LEGISLATIVE AUTHORITY

Heritage Property Act, including

Section "19A (1): A municipality may establish a heritage conservation district by concurrently adopting a heritage conservation district plan and a heritage conservation district by-law for a part of the municipality and there may be different conservation plans and conservation by-laws for different parts of the municipality."

Heritage Conservation Districts Regulations

Halifax Regional Municipality Charter, Part VIII

RECOMMENDATION

It is recommended that Halifax Regional Council amend the motion of May 22, 2018 by <u>replacing</u> Attachment D in the staff report dated March 6th 2018 with Attachment D of this report.

BACKGROUND

At their May 22nd meeting, Regional Council voted to defer first reading of Case H00445: Schmidtville Heritage Conservation District to enable staff to prepare a supplementary report to consider requested changes to the proposed amendments to the by-law for Halifax Peninsula which are a part of the Heritage Conservation District (HCD) document package dated March 6th 2018.

Michele Gerard of Norwood Enterprises Ltd., submitted a letter to the Halifax Peninsula Planning Advisory Committee at their April 25th, 2018 meeting, and Halifax and West Community Council at its meeting on May 15, 2018 (Attachment B). Ms. Gerard requested a change in the minimum lot area required for Double Duplex Dwellings from 4,600 square feet to 2,300 square feet specifically within the proposed Schmidtville Heritage Residential Commercial (SHRC) mixed use zone. They are requesting this change to build a four-unit dwelling on the vacant portion of their lot, currently used for parking, at 5560-62 Morris Street. Under the proposed land use by-law requirements, Ms. Gerard would only be able to build a two-unit dwelling.

In considering Norwood Enterprises' request and the feedback received during committee review, staff identified additional amendments to the land use by-law that clarify and advance the intent of the amendments to the HCD package as described in Attachment D.

DISCUSSION

Through the course of considering the request by Norwood Enterprises Ltd. (Attachment B) and through subsequent internal discussions and committee consideration, staff have identified a number of amendments to the proposed Schmidtville documents which are consistent with the HCD Plan and the background study approved by Council.

5560-62 Morris Street

In a letter presented to staff and tabled at the Halifax and West Planning Advisory Committee meeting, the owner of 5560-62 Morris Street (Norwood Enterprises Ltd.) is requesting the ability to construct a double duplex dwelling (four units) at the rear of their existing building. This property poses a unique challenge due to its configuration and the fact that its side yard creates a large void in the streetscape which is currently used for surface parking.

Staff supports this request since the double duplex dwelling will infill a vacant portion of the lot and it will not replace a contributing heritage building. As 5560-62 Morris Street is on a corner lot with its main frontage on Queen Street, staff are also recommending that the lot orientation be clearly identified in the land use by-law to allow for new construction or additions in the portion of the yard fronting on Morris Street. These changes are located within Section 70J (7) of the SHRC Zone as described in Attachment D.

Clarifications

Based on consideration stemming from committee deliberation and internal comments, staff also recommend that the following changes be made for clarification and described in Attachment D of this report:

- Amend the definition for "Schmidtville Heritage Building" to include a building which existed on the date of adoption of the plan;
- Amend the definition of "Schmidtville Heritage Property" to include any property which contains a "Schmidtville Heritage Building";
- Delete subsections 70 I(8) and 70 I(10) which are made redundant by the above amendments:

- Amend Subsection 70 I(12) to add clarity around minimum lot requirements along Wright Avenue for double duplex dwellings and semi-detached dwellings on new lots by requiring a minimum lot area of 4,000 sq. ft. and a minimum lot frontage of 40 feet. Minimum side yards for all permitted uses along Wright Avenue should be amended to be consistent with those in the rest of the District at three feet.
- Amend Subsections 70J(1) and 70J(6) to clarify that SHR uses are permitted on any property in the district and that new commercial uses are permitted only within a Converted Schmidtville Dwelling or Converted Schmidtville Multiple Dwelling House;
- Amend Subsection 70J(7) to indicate that all SHRC uses within a Schmidtville Heritage Property be treated consistently with a Converted Schmidtville Dwelling in the SHR Zone.
- Amend frontage requirements for clause 70I(6)(ii) to indicate that 25 feet is required for each half of a semi-detached dwelling;
- Add a requirement for three-foot front yards for new construction throughout the district with the exception of Wright Avenue to provide consistency with existing setbacks;
- Delete clause 70I(6)(v) since Converted Schmidtville Multiple Dwelling Houses shall be treated with the same requirements as Converted Schmidtville Dwellings;
- Require no side yards on the side of a building where a common wall is shared for Converted Schmidtville dwellings;
- Change the title of the section called "Additions other than Additions to Converted Schmidtville Multiple Dwelling House" to "Additions to Converted Schmidtville Dwelling";
- Delete "buildings and Schmidtville heritage" from Subsection 70I(9) due to redundancy; and
- Delete "Schmidtville Heritage Properties in" from Subsection 70J(7) since the requirements apply to all properties.

FINANCIAL IMPLICATIONS

There are no financial implications of the proposed changes in Attachment D.

The HRM costs associated with implementing the Schmidtville Heritage Conservation District Plan can be accommodated within annual operating budget for C310 Planning & Applications.

RISK CONSIDERATION

There are no significant risks associated with the recommendations in this Report. The risks considered rate Low.

To reach this conclusion, consideration was given to operational, financial, and/or strategic risks.

COMMUNITY ENGAGEMENT

The community engagement is consistent with the intent of the HRM Community Engagement Strategy. The level of community engagement was information sharing achieved through public accessibility to the required Halifax Peninsula Planning Advisory Committee and Heritage Advisory Committee meetings. The

original report identifies the full scope of community engagement for the process to establish the Schmidtville Heritage Conservation District. Regional Council shall hold a Public Hearing ahead of any decision to adopt the Schmidtville Heritage Conservation District.

ENVIRONMENTAL IMPLICATIONS

No concerns identified.

ALTERNATIVES

Halifax Regional Council may give First Reading to Attachment D that is attached to the March 6, 2018.

ATTACHMENTS

Attachment A: A letter submitted by Michele Gerard, Norwood Enterprises Ltd., to the Halifax and West

Community Council for review at its meeting on May 15, 2018.

Attachment D: Changes to the amendments to the Land Use By-law for Halifax Peninsula

A copy of this report can be obtained online at halifax.ca or by contacting the Office of the Municipal Clerk at 902.490.4210.

Report Prepared by: Seamus McGreal, Planner III, 902.490.4663

Report Approved by: Kurt Pyle, Acting Manager, Heritage Property Program, 902.490.6011

Report Approved by: Kelly Denty, Acting Director, Planning and Development, 902.490.4800

ATTACHMENT A

Letter submitted by Michele Gerard, Norwood Enterprises Ltd., to the Halifax and West Community Council for review at its meeting on May 15, 2018

Norwood Enterprises (Atlantic News)
5560 Morris Street (civic 1286 Queen St)
Halifax, Nova Scotia B3J 1C2

April 23, 2018

Re: Case H00445: Schmidtville Heritage Conservation District Plan, Bylaw, and Amendments to the Halifax Municipal Planning Strategy and the Land Use Bylaw for Halifax Peninsula

Dear Halifax Peninsula Planning Advisory Committee:

What a pleasure to have the Schmidtville Heritage Conservation District move forward in the approvals process. At the start of this planning initiative, Norwood Enterprises was unsure of the process, but through meetings with Staff and community have come to understand the Districts' laudable goal to protect key uses and built-form elements which contribute to Schmidtville being such a great place to live and operate a business.

In reviewing the Land Use Bylaw (LUB) we see an opportunity to make a minor amendment to help eventually replace the existing parking lot at the rear of Atlantic News with a residential double duplex infill. This is a unique condition in the plan area; it is the only frontage over 35 feet without a building/streetwall. As the attached page illustrates the existing condition is a parking area for six vehicles. Below the existing condition is a diagrammatic representation of a double duplex (4-unit) infill.

It is our understanding from working with Staff, to achieve this type of infill an amendment to proposed Section 70J(7) will be necessary. In the coming weeks, before community council we will look to staff for them to offer additional amendment (s)that may be required to enable such an infill

Section 70J(7) presently reads:

"Requirements of Sections 70I(6) to 70I(10) of the SHR Zone shall apply to all uses within Schmidtville heritage properties in the SHRC Zone, except that the rear yard shall be a minimum of 4 feet."

It is requested this Section be amended to read:

Requirements of Sections 70I(6) to 70I(10) of the SHR Zone shall apply to all uses within Schmidtville heritage properties in the SHRC Zone, except that the rear yard shall be a minimum of 4 feet and the lot area requirement be a minimum of 2,300 square feet.

From our review of the proposed Policy, this amendment to the LUB respects the intent of Policy to:

- maintain and reinforce the areas character;
- permit appropriate new residential forms;
- reinforce the streetwall were one is presently absent: and,

does not encourage an existing building being demolished.

Thank you for your consideration. I will be present at today's (April 23, 2018) Committee meeting. I would be pleased to respond to any questions if called upon by the Chair. Also, a heartfelt thank you to Seamus McGreal and Aaron Murnaghan for their hard work and quick response to our inquiry.

Kindest Regards.

Original Signed Michele Gerard

Norwood Enterprises Ltd. (Atlantic News)





Attachment D

By-law to Amend the Halifax Peninsula Land Use By-law to Implement the Schmidtville Heritage Conservation District Plan

BE IT ENACTED by the Halifax Regional Council of the Halifax Regional Municipality that the Land Use By-law for Halifax Peninsula is hereby amended as follows:

1.	Table of Contents is amended by inserting the text as shown in bold after "CD-3 Zone" as follows:
	SHR Zone[page number]
	SHRC Zone[page number]
2.	Map ZM-2 Schedules and Secondary Plan Areas is amended as shown in the attached Schedule I.
3.	The attached Schedule HCD-1, Schmidtville Heritage Conservation District, is added after Map ZM-23, Wind Energy Zoning.
4.	Section 1, Definitions, is amended by inserting the text as shown in bold after "Bachelor Unit" as follows:
	<u>"Bakery"</u> , for the purposes of the SHRC Zone, means a place for baking and selling baked goods.
5.	Section 1, Definitions, is amended by inserting the text as shown in bold after "Converted Multiple Dwelling House" as follows:
	<u>"Converted Schmidtville Dwelling"</u> means a Schmidtville heritage building altered to contain four or less dwelling units.
	<u>"Converted Schmidtville Multiple Dwelling House"</u> means a Schmidtville heritage building altered to contain up to ten dwelling units.
6.	Section 1, Definitions, is amended by inserting the text as shown in bold after "Double Duplex Dwelling House" as follows
	"Drug Store" means a store where medicinal drugs are dispensed and sold.
7.	Section 1, Definitions, is amended by inserting the text as shown in bold after "Front Yard" as follows:
	"Grocery Store" means the primary use of premises for retail of food, excluding a restaurant.
8.	Section 1, Definitions, is amended by inserting the text as shown in bold after "Schedule HA-1" as follows:
	"Schedule HCD-1" means the area designated as Schedule HCD-1, Schmidtville Heritage

"Schmidtville Heritage Building" means a Schmidtville Heritage Building as identified on

Conservation District, on zoning map ZM-2.

Schedule HCD-1 which existed on [date of adoption].

"Schmidtville Heritage Property" means a property containing a Schmidtville Heritage Building.

- 9. Section 1, Definitions, is amended by deleting the text as shown in strikeout as follows:
 - "Personal Service Use" means, in the RC-4 Zone, a use providing services for the personal needs of individuals and includes uses providing grooming, tailors, depots for collecting dry cleaning and laundry, and other similar uses.
- 10. The Land Use By-law is amended by inserting the following new zone after the "CD-3 C&D Materials Disposal Sites Zone" as shown in bold as follows:

SHR Zone

Schmidtville Heritage Residential Zone

- 70I(1) The following uses shall be permitted in the SHR Zone subject to the requirements:
 - (a) Converted Schmidtville dwelling;
 - (b) Detached one-unit dwelling house or duplex dwelling;
 - Semi-detached dwelling or double duplex dwelling house; (c)
 - (d) Townhouse building;
 - Converted Schmidtville Multiple Dwelling House on properties (e) identified on Schedule ZM-24;
 - the office of a professional person located in the dwelling house (f) used by such professional person as their private residence;
 - a home occupation; (g)
 - a public park or playground; (h)
 - church or church hall; (i)
 - a day care facility for not more than 14 children in conjunction with (j) a dwelling;
 - a special care home containing not more than ten persons including (k) resident staff members; and
 - Uses accessory to any of the foregoing uses. **(I)**
- 70I(2) No person shall in any SHR Zone carry out, or cause or permit to be carried out, any development for any purpose other than one or more of the uses set out in subsection (1).
- 701(3) No person shall in any SHR Zone use or permit to be used any land or building, in whole or in part, for any purpose other than one or more of the uses set out in subsection (1).

PARKING



70I(4) Notwithstanding Section 6, no parking is required for buildings erected, altered or used in the SHR Zone. Bicycle parking shall be provided as required by Sections 6A, 6B, and 6C.

SIGNS

701(5) Notwithstanding section 16DA, General Sign Provisions, a sign may be erected, placed or displayed provided that it is in accordance with the Schmidtville Heritage Conservation District By-law.

REQUIREMENTS FOR SCHMIDTVILLE HERITAGE PROPERTIES

Properties identified as Schmidtville heritage properties that are altered or 70I(6) used in the SHR Zone shall comply with the following:

		Lot Frontage (Ft.)	Lot Area (Sq. Ft.)
i)	Converted Schmidtville dwelling, Converted Schmidtville Multiple Dwelling House, detached one family dwelling house, and duplex dwelling	25	2300
ii)	Semi-detached dwelling, and double duplex dwelling	50 25 for each half of a semi- detached dwelling	4600
iii)	Townhouse building	20 ft. per unit	1800 sq ft. per unit
iv)	Maximum lot frontage	The maximum lot street shall be 105	•
v)	Maximum height	(a) Notwithstanding Map ZM-17, an addition shall only be permitted to the rear of a Schmidtville heritage building and such addition shall not exceed 20 feet in height;	



(b) Notwithstanding Section

70I(6)(vi)(a) and Map ZM-17, where the permitted height on a property is 25 feet, as identified on Map ZM-17, an addition may match but shall not exceed the height of the Schmidtville

heritage building as measured between the highest point of its roof and the mean grade of the finished ground adjoining the building;

(c) Notwithstanding Map ZM-17, a Schmidtville heritage building may exceed its existing height by an additional two feet if it is raised at its foundation.

vi) Rear yard

- (a) 30 feet; or
- (b) Where the permitted height on a Schmidtville heritage property is 25 feet, as identified on Map ZM-17, the rear yard shall be a minimum of 20 feet:

vii) Side yards An addition shall not exceed the building's existing proximity to a side lot line except no side yards are required on the side of a building where a common wall is shared;

- **Additions to Converted** viii) Schmidtville Dwelling
- (a) The depth of an entire building shall not exceed 60 feet from its front wall to its rear wall
- (b) The maximum width of an addition shall not exceed twothirds of the width of the building
- ix) **Additions to Converted** Schmidtville Multiple **Dwelling House**

Additions to a converted Schmidtville multiple dwelling house shall comply with all requirements in Section 70l(6)(ix) with the following exceptions:

- The depth of the entire building (a) shall not exceed 80 feet from its front wall to its rear wall (See Sketch A);
- For the first 10 feet of depth, the addition to the rear of an existing Schmidtville Heritage Building shall be no wider than 2/3 of the width of the existing building. For the remainder of



the depth, the addition to rear of the existing Schmidtville Heritage Building, shall be no wider than the width of the existing Building. (See Sketch A);

x) **Accessory Buildings**

- Notwithstanding Section 4F, an (a) accessory building is permitted in the rear yard only;
- (b) The footprint of an accessory building shall not exceed 150 square feet;

70I(7)

Schmidtville heritage properties that exist as of [date of adoption] are not required to meet the lot frontage and lot area requirements in Section 70I(6) but all other requirements of Section 70I(6) shall apply.

REQUIREMENTS FOR PROPERTIES WHICH ARE NOT SCHMIDTVILLE HERITAGE PROPERTIES

70I(8) All properties, which are not Schmidtville Heritage Properties, altered in the

SHR Zone shall comply with the same requirements as Schmidtville

heritage properties in Section 70I(6).

70I(9) Notwithstanding section 70I(8) but subject to 70I(10), the following requirements shall apply to all new construction on properties which are

not Schmidtville heritage properties:

i) **Building Height** As set out on Map ZM-17

- ii) **Building Depth** The depth of a building shall not exceed (a) 30 feet from its front wall to its rear wall;
 - (b) Where the permitted height on a property is 25 feet, as identified on Map ZM-17, the depth of the building shall not exceed 45 feet from its front wall to its rear wall;
- Side Yards iii) Side yards shall be a minimum of 3 feet, except

no side yards are required on the side of buildings which share a common wall;

iv) **Front and Rear** The front yard shall be a minimum of 3 feet and Yard the rear yard shall be a minimum of 30 feet;

70I(10) Notwithstanding 70l(9), where a Schmidtville heritage property on a through lot has been subdivided and is located on Wright Avenue, the



following requirements shall apply to the new properties with frontage on Wright Avenue:

- (a) Notwithstanding Map ZM-17, a building shall not exceed a height of 25 feet;
- (b) Lot frontage shall be a minimum of 20 feet for all permitted uses except that a semi-detached dwelling and double duplex dwelling shall have a minimum of 40 feet;
- Notwithstanding Section 70I(9)(iv), a (c) rear yard shall be a minimum of 4 feet and a front yard shall be a minimum of 10 feet.
- (d) Minimum lot area shall be 2,000 square feet for all permitted uses except that a semi-detached dwelling and double duplex dwelling shall have a minimum of 4,000 feet;
- Minimum lot area for a Townhouse (e) building shall be 1,000 square feet per townhouse.
- 11. Insert the attached Sketch A Section 70C(6)(x), Additions to Converted Schmidtville Multiple Dwelling House, after the newly inserted SHR Zone Schmidtville Heritage Residential Zone.
- 12. The Land Use By-law is amended by inserting the following new zone after the "the newly inserted SHR Zone Schmidtville Heritage Residential Zone and after the newly inserted Sketch A as shown in bold as follows:



SHRC Zone

Schmidtville Heritage Residential Commercial Zone

- 70J(1) SHR uses shall be permitted in any property in the SHRC Zone.
- 70J(1A) The following uses shall only be permitted within a converted Schmidtville dwelling or a Converted Schmidtville Multiple Dwelling House in the SHRC Zone:
 - (a) grocery store or drug store;
 - (b) personal service use:
 - (c) stores for the purpose of retail trade and rental, excluding:
 - (i) motor vehicle dealers,
 - (ii) motor vehicle repair shops,
 - (iii) adult entertainment uses, and
 - (iv) amusement centres;
 - (d) offices:
 - (e) restaurant, excluding drive-throughs;
 - (f) bakery;
 - bed and breakfast; (g)
 - (h) community facilities;
 - (i) commercial recreation use;
 - (j) cultural use;
 - (k) hotel;
 - (I) inn;
 - (m) institution; and
 - (n) any use accessory to any of the foregoing uses.
- 70J(2) No person shall in any SHRC Zone carry out, or cause or permit to be carried out any development for any purpose other than for SHRC uses set out in Section 70J(1).
- 70J(3) No person shall in any SHRC Zone use or permit to be used any land or building in whole or in part for any purpose other than one or more of the uses set out in Section 70J(1).

PARKING

70J(4) Notwithstanding Section 6, no parking is required for buildings erected, altered or used in the SHRC Zone. Bicycle parking shall be provided as required by Sections 6A, 6B, and 6C.

SIGNS

70J(5) Notwithstanding section 16DA, General Sign Provisions, a sign may be erected, placed or displayed provided that it is in accordance with the Schmidtville Heritage Conservation District By-law.

REQUIREMENTS



- 70J(6) A use permitted in accordance with subsection 70J(1A) shall only be permitted in a Schmidtville heritage building if such building existed on [date of adoption].
- 70J(7) All SHRC uses within a Schmidtville heritage property shall be subject to the same requirements as a Converted Schmidtville dwelling. Requirements of Sections 70I(6) to 70I(9) of the SHR Zone shall apply to all uses within the SHRC Zone with the following exceptions:
 - (a) the rear yard shall be a minimum of 4 feet;
 - (b) the front of the property and building at 5560-62 Morris Street shall be the frontage facing Queen Street; and
 - a corner lot property may be subdivided to create a new lot and a (c) semi detached dwelling or a double duplex dwelling house is permitted onthe new lot, providing the new lot has a minimum lot area of 2,300 square feet.
- 13. P Zone, Park and Institutional Zone, of the Land Use By-law is amended by inserting the following text as shown in bold after Section 67(3) as follows:
 - 67(4) Notwithstanding Section 67(1), redevelopment of P Zone properties within the Historic Park and Institutional Area, as shown on Schedule HCD-1, Schmidtville Heritage Conservation District, shall be considered only by development agreement if the construction of any addition to an existing building exceeds a footprint of 1,500 square feet or any new building exceeds a footprint area of 1,500 square feet in accordance with Policy 7.9.8 of the District IX Policies of Section V of the Municipal Planning Strategy and Council shall consider the requirements listed in Policy 7.9.9 of the District IX Policies section V of the Municipal Planning Strategy.
- 14. Development Agreement Provisions, South-End Development Agreements, is amended by inserting the following text as shown in bold after clause 94(1)(u), "1017 and 1021 Beaufort Avenue", as follows:

Schmidtville Historic Park and Institutional Area

Permit the redevelopment of the Historic Park and Institutional Area when a proposed (v) development involves the construction of a building, if the construction of any addition to an existing building exceeds a footprint of 1,500 square feet or any new building exceeds a footprint area of 1,500 square feet in accordance with Policy 7.9.8 of the District IX Policies of Section V of the Municipal Planning Strategy and Council shall consider the requirements listed in Policy 7.9.9 of the District IX Policies section V of the Municipal Planning Strategy...

> THIS IS TO CERTIFY that the by-law of which this is a true copy was duly passed at a duly



neeting of the Cou al Municipality held A.D. 201	
ler the corporate s	he Municipal Clerk eal of the said
day of	, A.D. 201
	Kevin Arjoon

APPENDICES

Appendix A: Amendment to ZM-1 Zoning Map

Appendix B: Amendment to Map ZM-2 Schedules and Secondary Plan Areas

Amendment to Map ZM-17 Height Precincts Appendix C:

Appendix D: Insertion of Map ZM-24 Areas where Converted Schmidtville Multiple Dwelling House are

Permitted

Insertion of Map HCD-1 Schmidtville Heritage Conservation District Appendix E:

Insertion of Sketch A Section 70C(6)(x) – Additions to Converted Schmidtville Multiple Appendix F:

Dwelling House



APPENDIX A

Amendment to ZM-1 Zoning Map

BE IT ENACTED by the Halifax Regional Council of the Halifax Regional Municipality that the Land Use By-law for Halifax Peninsula is hereby further amended as follows:

1. Amend Map ZM-1 Zoning Map, as shown in the attached Schedule A.

this is a true copy was duly passed at a duly called meeting of the Council of Halifax Regional Municipality held on the day of , A.D. 201	1
Given under the hand of the Municipal Clerk and under the corporate seal of the said Municipality this day of, A.D. 201	
Kevin Arjoo	on



Schmidtville Area, Halifax



Areas to be Rezoned from R-2A to P



Areas to be Rezoned from R-2A, RC-1, & RC-2 to SHRC (Schmidtville Heritage Residential Commercial)



Areas to be Rezoned from R-2A & P to SHR (Schmidtville Heritage Residential)



Plan area boundary

Halifax Peninsula Land Use By-law Area

Zone - Halifax Peninsula

R-2A General Residential Conversion

R-3 Multiple Dwelling

RC-1 **Neighbourhood Commercial** Residential Minor Commercial RC-2

Park and Institutional

U-2 Low-Density University

Zone - Downtown Halifax

DH-1 Downtown Halifax

ICO Institutional, Cultural and Open Space





This map is an unofficial reproduction of a portion of the Zoning Map for the plan area indicated.

The accuracy of any representation on this plan is not guaranteed.

Effective: T:\work\planning\SER_Group\SER_Projects\SER17028\Maps_Plans\

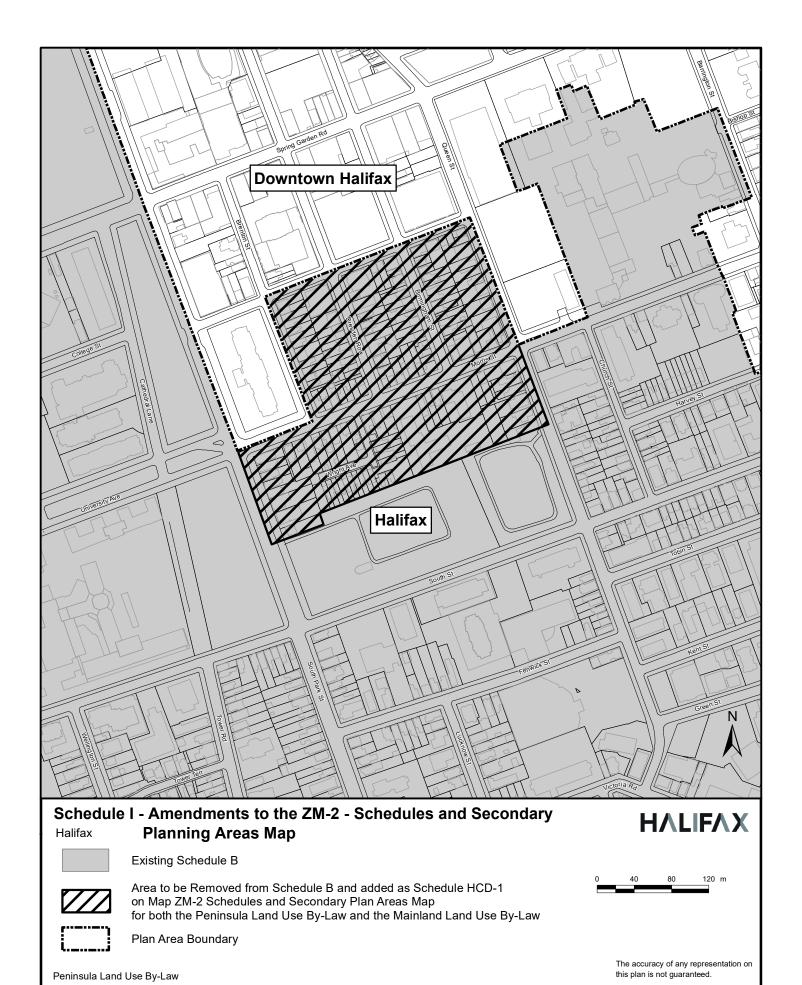
APPENDIX B

Amendment to Map ZM-2 Schedules and Secondary Plan Areas

BE IT ENACTED by the Halifax Regional Council of the Halifax Regional Municipality that the Land Use By-law for Halifax Peninsula is hereby further amended as follows:

1.	Amend Map ZM-2 Schedules and Secondary I.	Plan Areas, as shown in the attached Schedule
		THIS IS TO CERTIFY that the by-law of which this is a true copy was duly passed at a duly called meeting of the Council of Halifax Regional Municipality held on the day of , A.D. 201
		Given under the hand of the Municipal Clerk and under the corporate seal of the said Municipality this day of, A.D. 201

Kevin Arjoon



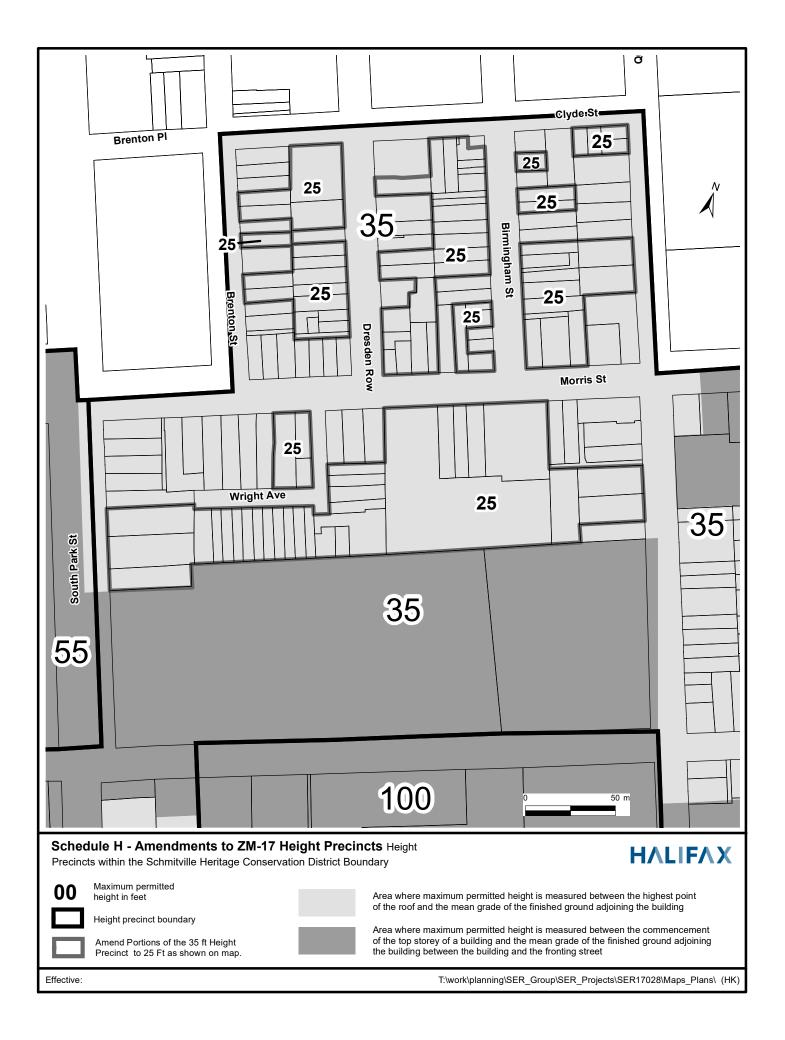
APPENDIX C

Amendment to Map ZM-17 Height Precincts

BE IT ENACTED by the Council of the Halifax Regional Municipality that the Land Use By-law for Halifax Peninsula is hereby further amended as follows:

1. Amend Map ZM-17 Height Precincts, as shown in the attached Schedule H.

THIS IS TO CERTIFY that this is a true copy was ducalled meeting of the Coure Regional Municipality hele, A.D. 201	lly passed at a duly uncil of Halifax
Given under the hand of and under the corporate sometimes of the corporate sometimes and under the corporate sometimes and under the corporate sometimes and under the hand of the corporate sometimes and under the hand of some some some some some some some some	•
	Kevin Arjoon



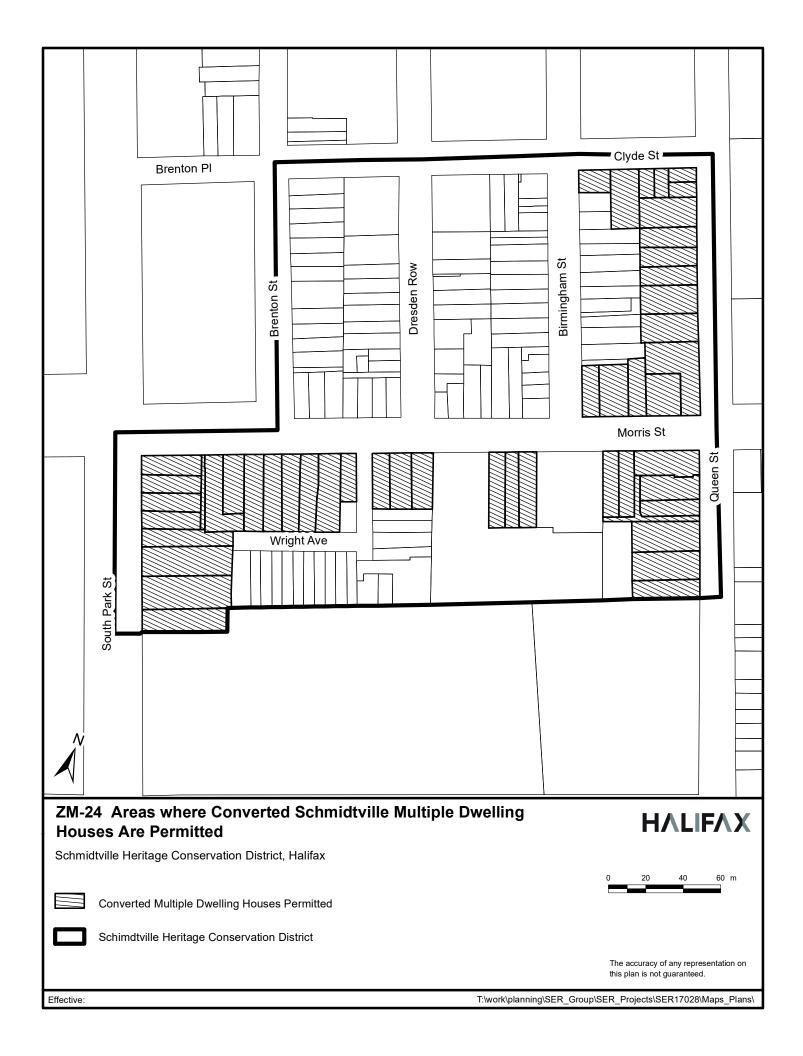
APPENDIX D

Insertion of Map ZM-24 Areas where Converted Multiple Dwelling House are Permitted

BE IT ENACTED by the Council of the Halifax Regional Municipality that the Land Use By-law for Halifax Peninsula is hereby further amended as follows:

1. Insert the attached Map ZM-24 Areas where Converted Multiple Dwelling Houses are Permitted, after Map ZM-23, Wind Energy Zoning.

THIS IS TO CERTIFY that the by-law of which this is a true copy was duly passed at a duly called meeting of the Council of Halifax Regional Municipality held on the day of , A.D. 201
Given under the hand of the Municipal Clerk and under the corporate seal of the said Municipality this day of , A.D. 201
Kevin Arjoon



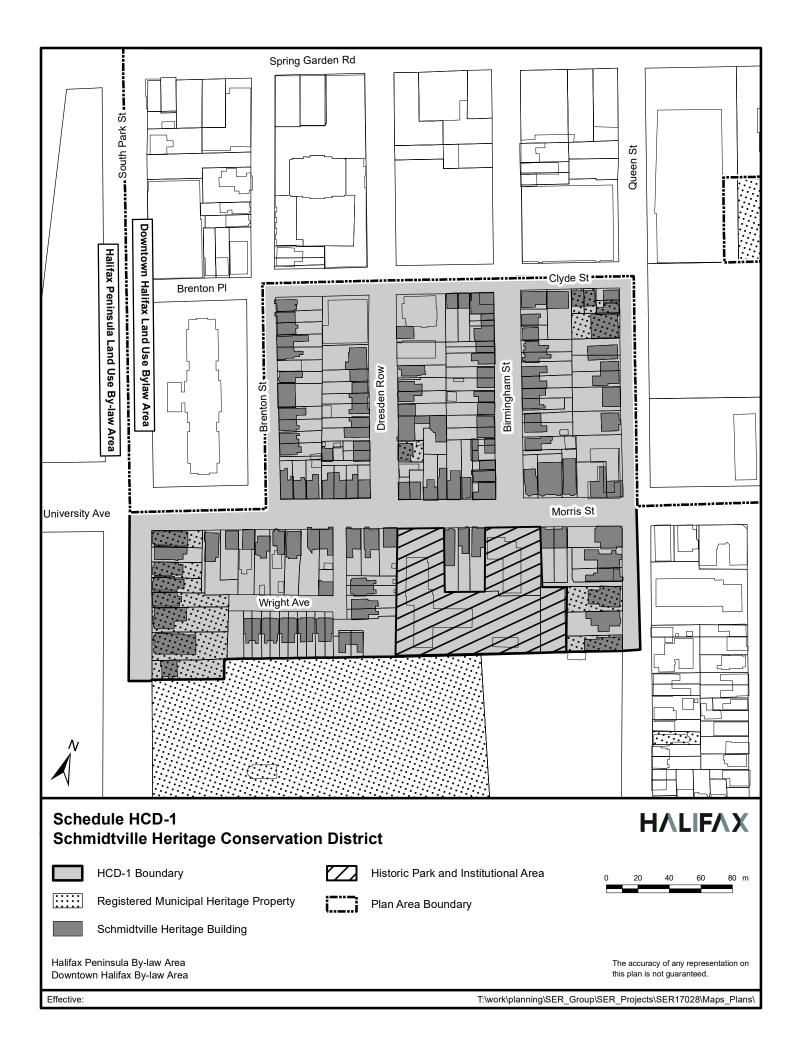
APPENDIX E

Insertion of Map HCD-1 Schmidtville Heritage Conservation District

BE IT ENACTED by the Council of the Halifax Regional Municipality that the Land Use By-law for Halifax Peninsula is hereby further amended as follows:

1. Insert the attached Schedule HCD-1, Schmidtville Heritage Conservation District, after Map ZM-23, Wind Energy Zoning.

Kevin Arioor
Given under the hand of the Municipal Clerk and under the corporate seal of the said Municipality this day of , A.D. 201
THIS IS TO CERTIFY that the by-law of which this is a true copy was duly passed at a duly called meeting of the Council of Halifax Regional Municipality held on the day of , A.D. 201



APPENDIX F

Insertion of Sketch A Section 70C(6)(x) – Additions to Converted Schmidtville Multiple Dwelling House

BE IT ENACTED by the Council of the Halifax Regional Municipality that the Land Use By-law for Halifax Peninsula is hereby further amended as follows:

1. Insert the attached Sketch A Section 70C(6)(x) – Additions to Converted Schmidtville Multiple Dwelling House, after the "U-2 Zone High-Density University" Zone.

THIS IS TO CERTIFY that the by-law of which this is a true copy was duly passed at a duly called meeting of the Council of Halifax Regional Municipality held on the day of , A.D. 201	ch
Given under the hand of the Municipal Clerk and under the corporate seal of the said Municipality this day of A.D. 201	,
Kevin Arjo	oon

Street Right of Way

Sketch A

Section 70C(6)(x) – Additions to Converted Schmidtville Multiple Dwelling House

- The depth of the entire building shall not exceed 80 feet from its front wall to its rear wall.
- The maximum width of an addition may be as wide as the width of the building if one-third of its width is no closer than 10 feet to the Schmidtville heritage building