# HALIFAX URBAN GREENWAY - IMPLEMENTATION PLAN ATAC MEETING



June 21, 2018





Planning Context

History of HUGA

Objectives of ATAC Meeting

Alignment of Greenway Trail

Project Scope

**Design Options** 

**Next Steps** 

## **Project Background**

- Halifax Urban Greenway is a multi-use pathway with a proposed connection from COLT to Point Pleasant Park.
- The vision was to use the top of the CN Rail cut as the location for the Active Transportation (AT) Greenway.
- HUGA (Halifax Urban Greenway Association) is a community group with a vision for the Greenway.
- HRM and WSP met with HUGA to discuss a realigned route for the Greenway Trail. The reassigned trail will proceed along Oxford Street from Coburg Road to South Street.





**Planning** Context

History of HUGA

Objectives of **ATAC Meeting** 

Alignment of **Greenway Trail** 

Project Scope

**Design Options** 

**Next Steps** 

#### **Planning Context**

2014: Making Connections: AT Priorities Plan



**Active Transportation** 

Proposed Greenway

Francisioned Greenway

Active Transportation Greenway



Planning Context

History of HUGA

Objectives of ATAC Meeting

Alignment of Greenway Trail

Project Scope

**Design Options** 

**Next Steps** 


#### **Planning Context**

AT Priorities Plan: Greenway Network Vision



#### "Recommendation #31:

The municipality should focus on making connections in the greenway network in general, and specifically tackling those connections into and through the regional centre. Halifax should also continue to improve connections between existing communities and nearby greenways."



Active Transportation Greenway

Proposed Greenway

(Routing Study Complete)

Other Trails

Candidate & Existing Bike Routes - See Maps 2A, B, C



Planning Context

History of HUGA

Objectives of ATAC Meeting

Alignment of Greenway Trail

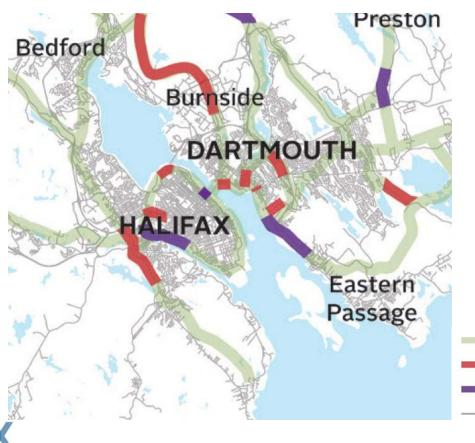
Project Scope

**Design Options** 

**Next Steps** 

#### **Planning Context**

2017: Integrated Mobility Plan



#### Policy 3.1.5 (c)

"Expedite the planning, design and construction of the regional network of multi-use pathways."

#### Action 79:

"Deliver the Priority Active Transportation Greenway Network connections by 2022..."

Greenway Network Vision

Build by 2020

**Priority Planning Projects** 

Roads



Planning Context

History of HUGA

Objectives of ATAC Meeting

Alignment of Greenway Trail

Project Scope

**Design Options** 

**Next Steps** 

#### **Planning Context**

Chain of Lakes Trail connection to George Dauphinee Avenue

- Planning project completed in 2016
- Anticipated Construction of eastern segment in 2019.





Planning Context

History of HUGA

Objectives of ATAC Meeting

Alignment of Greenway Trail


Project Scope

**Design Options** 

**Next Steps** 

#### **History of HUGA**

- HUGA is a community group advocating for this project for over 15 years.
- Report completed in 2002, outlined an alignment for a greenway from Chebucto Road to Point Pleasant Park.
- Completed first segment of trail on Beaufort Avenue.
- A concept plan was completed in 2015 in conjunction with HRM.
- The 2017 Vision prepared by HUGA was completed in June 23, 2017.





Planning Context

History of HUGA

Objectives of ATAC Meeting

Alignment of Greenway Trail

Project Scope

**Design Options** 

**Next Steps** 

## **Objectives of ATAC Meeting**

Meeting with ATAC committee members to:

- Gauge interest
- Needs
- Concerns
- Other active transportation features
- Options to avoid/focus on





Planning Context

History of HUGA

Objectives of ATAC Meeting

Alignment of Greenway Trail

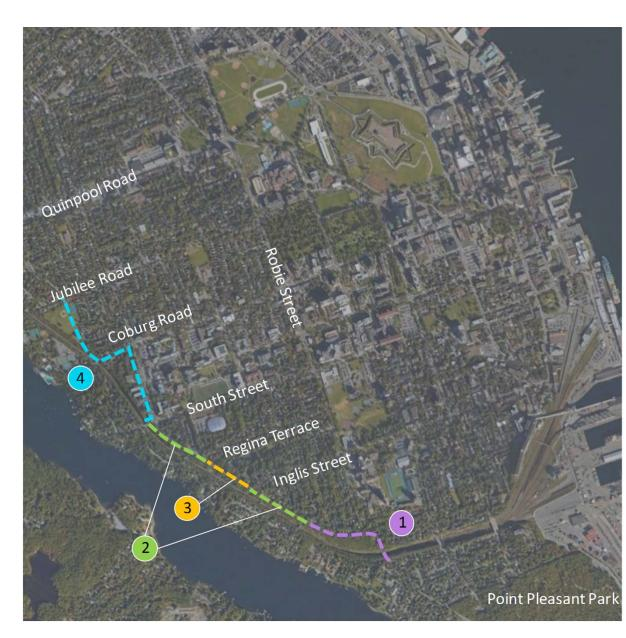
Project Scope

**Design Options** 

**Next Steps** 

## Alignment of Greenway Trail

- Point Pleasant Park to existing Greenway on Beaufort Avenue
- 2. Existing Halifax
  Urban Greenway on
  Beaufort Avenue
  (complete)
- Existing Halifax
   Urban Greenway on
   Beaufort Avenue
   (narrow section)
- 4. South Street to Jubilee Road





Planning Context

History of HUGA

Objectives of ATAC Meeting

Alignment of Greenway Trail

Project Scope

**Design Options** 

**Next Steps** 

#### **Project Scope**

- Project Initiation and Management
  - ✓ Site Walk
- ✓ Data Collection/Review of Existing Conditions
- ✓ Conceptual Design Development
  - ✓ Prepare conceptual design plans for each segment
- Public and Stakeholder Consultation
  - ✓ Internal Meeting December 13th, 2017
  - ✓ Community Meeting December 14th, 2017
  - ✓ External Meeting January 10th, 2018
  - ✓ CN Meeting February 2018
  - ✓ HUGA Meeting February 2018
  - ✓ Meeting with Dalhousie University, SMU and Armbrae Academy Spring 2018
  - ✓ Open House June 7, 2018 (2 sessions)
- ATAC Meeting June 21, 2018
- Prepare Draft Assessment Report Summer 2018
- Final Report Fall 2018



# Preliminary Design Options

Planning Context

History of HUGA

Objectives of ATAC Meeting

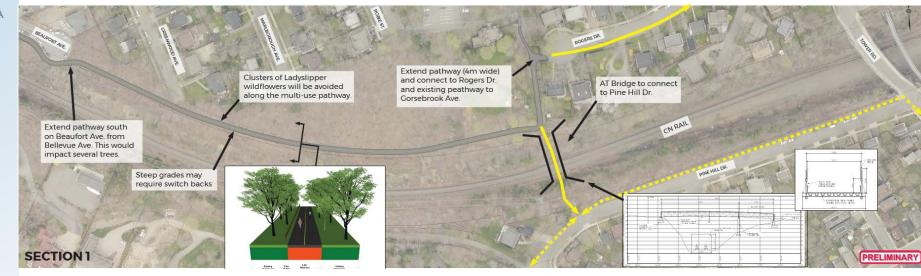
Alignment of Greenway Trail

Project Scope

**Design Options** 

**Next Steps** 

#### Section 1 - Pine Hill Drive to Oakland Road







Planning Context

History of HUGA

Objectives of ATAC Meeting

Alignment of Greenway Trail

Project Scope

**Design Options** 

**Next Steps** 

#### Section 2 - Beaufort Avenue, Inglis Street to Regina Terrace







Planning Context

History of HUGA

Objectives of ATAC Meeting

Alignment of Greenway Trail

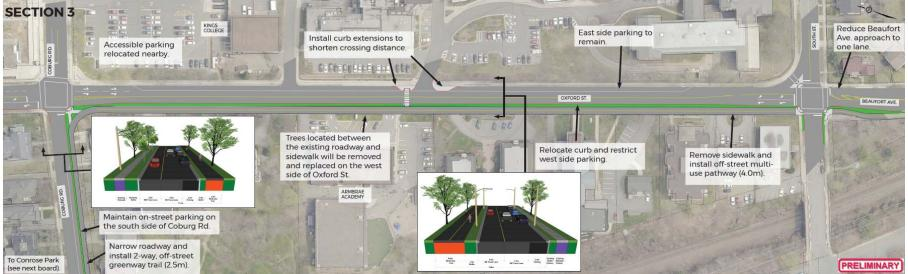
Project Scope

**Design Options** 

**Next Steps** 

#### **Section 3 - Oxford Street**









Planning Context

History of HUGA

Objectives of ATAC Meeting

Alignment of Greenway Trail

Project Scope

**Design Options** 

Next Steps



## **Existing Cross Section**



Planning Context

History of HUGA

Objectives of ATAC Meeting

Alignment of Greenway Trail

Project Scope

**Design Options** 

Next Steps



#### **Potential Cross Section**



Planning Context

History of HUGA

Objectives of ATAC Meeting

Alignment of Greenway Trail

Project Scope

**Design Options** 

Next Steps





# Conceptual Extension Options

Planning Context

History of HUGA

Objectives of ATAC Meeting

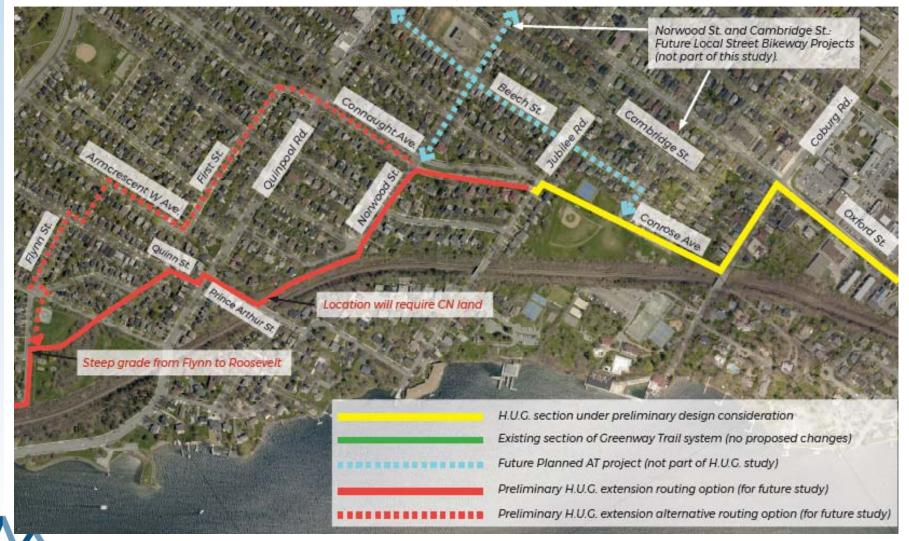
Alignment of Greenway Trail

Project Scope

**Design Options** 

Next Steps







Planning Context

History of HUGA

Objectives of ATAC Meeting

Alignment of Greenway Trail

Project Scope

**Design Options** 

Next Steps

**Section 5 - Flynn Park to COLT** 





Planning Context

History of HUGA

Objectives of ATAC Meeting

Alignment of Greenway Trail

Project Scope

**Design Options** 

**Next Steps** 

#### **Next Steps**

- Project Initiation and Management
  - ✓ Site Walk
- ✓ Data Collection/Review of Existing Conditions
- ✓ Conceptual Design Development
  - ✓ Prepare conceptual design plans for each segment
- Public and Stakeholder Consultation
  - ✓ Internal Meeting December 13th, 2017
  - ✓ Community Meeting December 14th, 2017
  - ✓ External Meeting January 10th, 2018
  - ✓ CN Meeting February 2018
  - ✓ HUGA Meeting February 2018
  - ✓ Meeting with Dalhousie University, SMU and Armbrae Academy Spring 2018
  - ✓ Open House June 7, 2018 (2 sessions)
  - ✓ ATAC Meeting June 21, 2018
- Prepare Draft Assessment Report Summer 2018
- Final Report Fall 2018



# Thank you!

