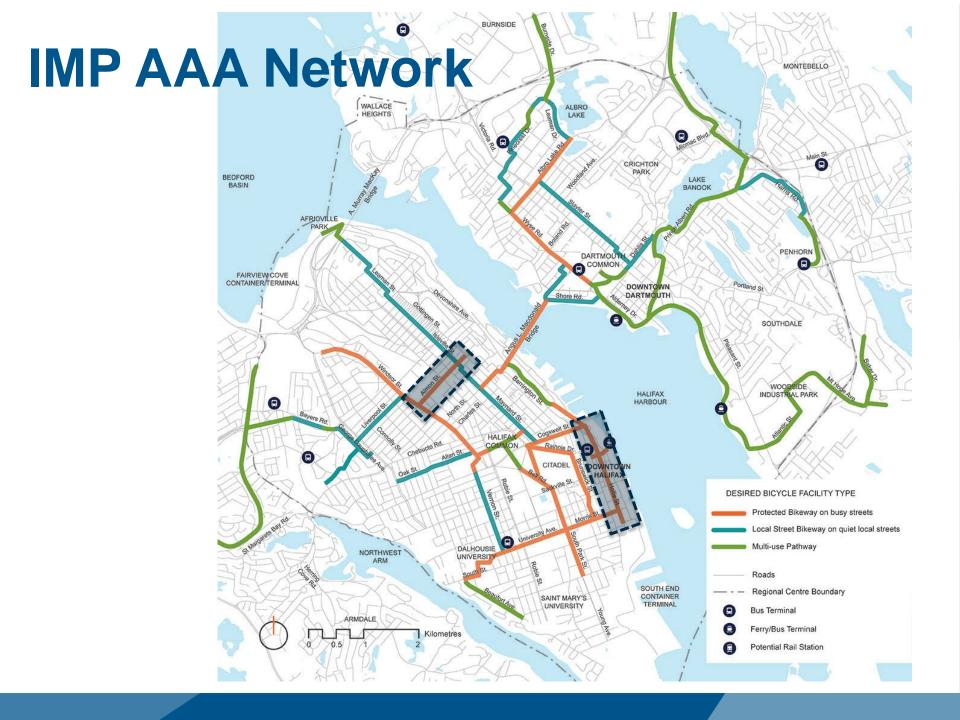
HALIFAX

Update to ATAC

Downtown & Almon Street Bikeways

Active Transportation Advisory Committee



Downtown Bikeways Update

- Finalizing What We Heard report
- Close to completing evaluation of 4 options
- Explored potential to integrate transit priority with oneway bikeway on Lower Water St.
- Exploring potential to reduce outbound Lower Water @ Historic Properties pinch point to one traffic lane
 - Need to continue to accommodate wide loads
 - Video analysis of current traffic patterns
- Recommendation report to TSC in December 2018

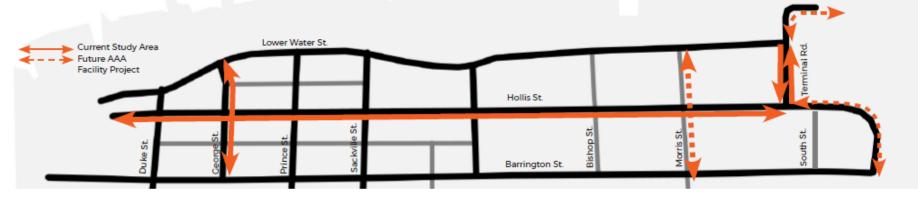


Downtown Bikeways Update

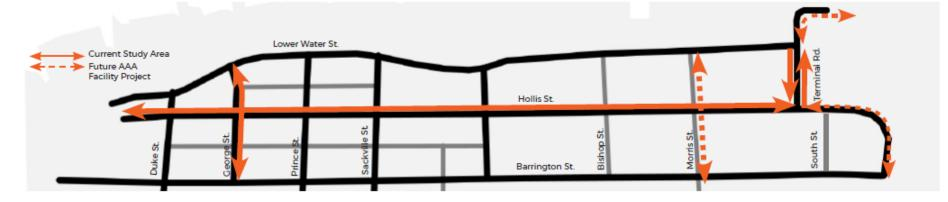
- Target to construct preferred option in 2019, pending Council approval
 - Use interim treatments
 - Similar to design for South Park Street bike lanes
 - Pre-cast concrete curb + flexible bollards
 - Planter boxes
 - Shared bike lane-bus stops
- Consider upgrading to raised bike lanes + other streetscape improvements when street(s) are recapitalized



OPTION A: HOLLIS STREET RAISED BI-DIRECTIONAL BIKE LANES (WEST SIDE)

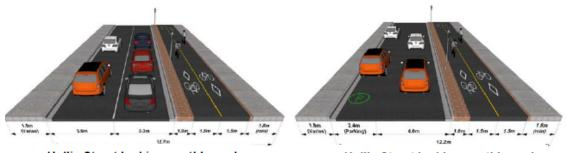


OPTION B: HOLLIS STREET RAISED BI-DIRECTIONAL BIKE LANES (EAST SIDE)





OPTION A: Raised Bi-Directional Bike Lanes on Hollis Street (West Side)



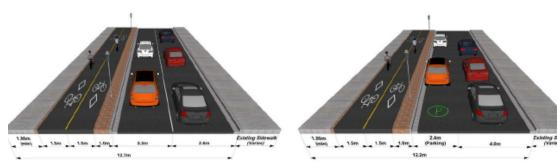
Hollis Street looking southbound

Duke Street to Sackville Street

Hollis Street looking southbound

Sackville Street to Terminal Road

OPTION B: Raised Bi-Directional Bike Lanes on Hollis Street (East Side)



Hollis Street looking southbound

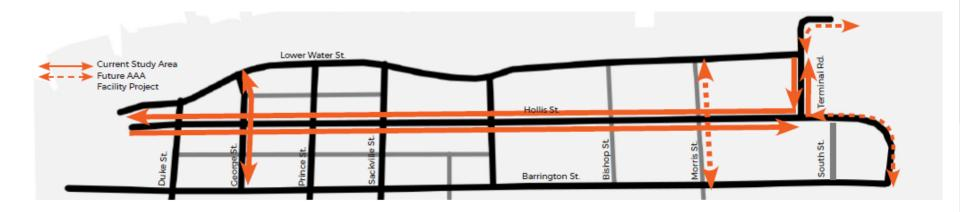
Duke Street to Sackville Street

Hollis Street looking southbound

Sackville Street to Terminal Road



OPTION C: HOLLIS STREET SOUTHBOUND BIKE LANE (WEST SIDE) WITH RAISED NORTHBOUND BIKE LANE (EAST SIDE)





OPTION C: Hollis Street Southbound Bike Lane (West Side) with Raised Bike Lane on East Side



Hollis Street looking southbound

Duke Street to Sackville Street



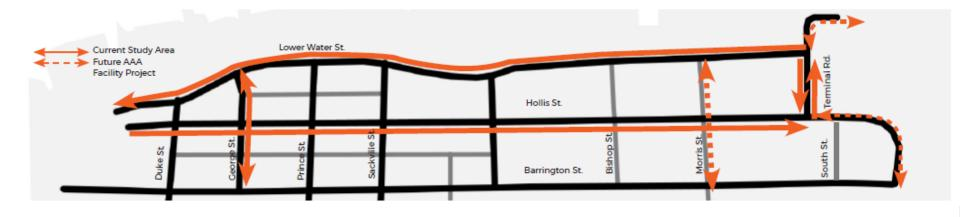
Hollis Street looking southbound

Sackville Street to Terminal Road



Hollis/Lower Water Option

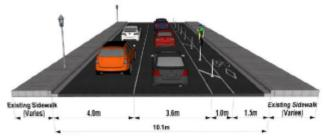
OPTION D: HOLLIS STREET AND UPPER AND LOWER WATER STREETS UNI-DIRECTIONAL BIKE LANES





Hollis/Lower Water Option

OPTION D: Uni-Directional Bike Lanes on Hollis Street and Lower Water Street



Hollis Street looking southbound

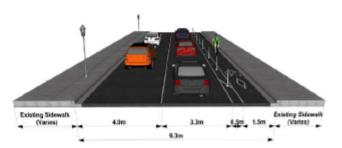
hbound Hollis Street looking southbound

Duke Street to Sackville Street (Southbound)

Existing Sidewalk 2.4m (Varies) 4.3m 1.0m 1.5m (Varies) 9.2m

Lower Water St. looking northbound

Duke Street to Sackville Street (Northbound)



Sackville Street to Terminal Road (Southbound)

Lower Water St. looking northbound

Duke Street to Sackville Street (Northbound)

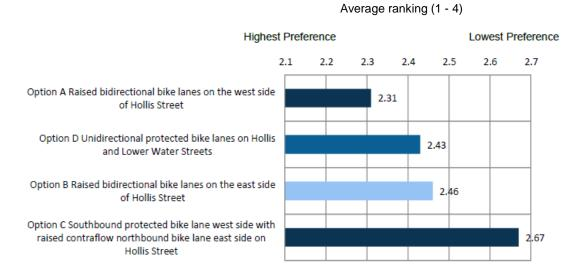


Online Survey Snapshot

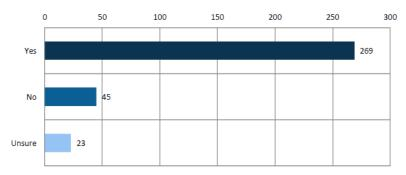
341 responded to SYC survey

Top 3 considerations:

- Safety and comfort for cyclists,
- Easy transition & connectivity between adjacent bicycle facilities
- Convenient bicycle access to destinations downtown

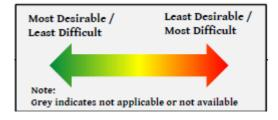


10. Are you generally supportive of this project?





		Downtown Bicycle Facility Options						
		Existing Conditions	Option A	Option B	Option C	Option D	Option C - Enhanced	Option D - Enhanced
User Experience	Cyclist Facility Type (Protection)							
	Cyclist Visibility & User Expectations							
	Walking							
	Number of Private Driveway Crossings or Stop-controlled Intersections							>
	Road Safety							
	Connectivity					>		
Impacts	Streetscaping							
	Traffic Impacts							
	Loading/Parking Impacts on Hollis Street							
	Loading/Parking Impacts on Lower Water Street							
	Implementation Cost							
Public Support	Public Feedback Response							
	Average Score		3.23	3.23	3.85	3.54	4.00	3.75



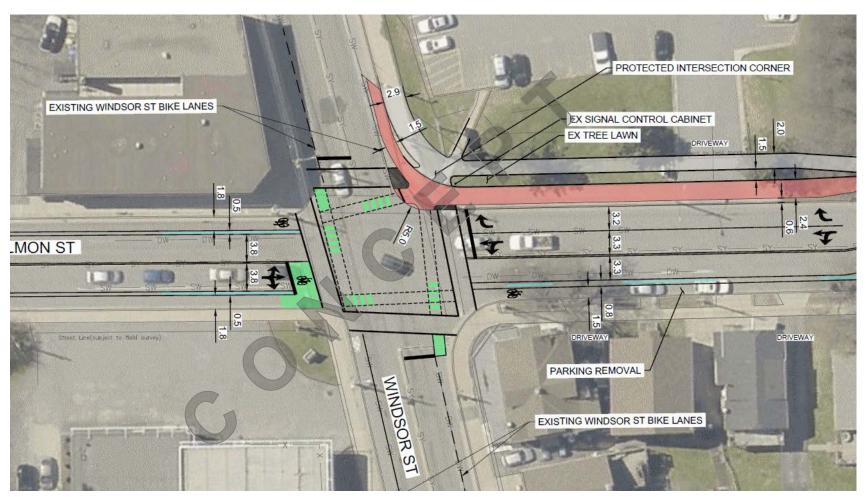


Almon Street Bikeway Update

- Goal is AAA connection from Windsor to Gottingen
- Working with consultant to finalize functional plan
- Coordinating with North End/West End bikeway team
- Recommendation report to TSC in December 2018
- Target to construct in 2019, pending Council approval

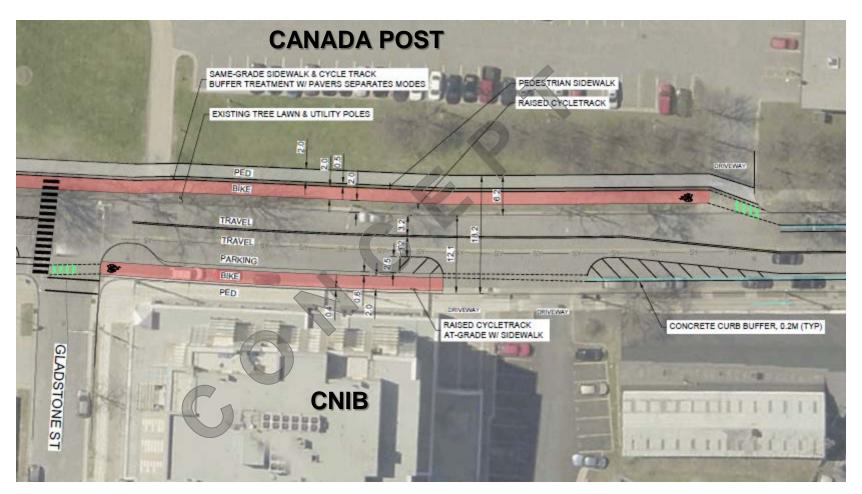


Almon/Windsor Intersection





Curbside Access for CNIB





Almon/Robie Intersection





Almon/Agricola Intersection







BIKEWAY FEEDBACK NEEDED

Two new 'All Ages and Abilities' (AAA) bikeway connections are coming to Halifax's North and West End.

We want to know: what does a comfortable and convenient bikeway look like to you?

Please join us and have your say!

Tuesday, Oct. 23Noon – 2 p.m. and 6 – 8 p.m.
Halifax Forum, Maritime Hall
2901 Windsor St., Halifax

Thursday, Oct. 25 Noon – 2 p.m. and 6 – 8 p.m. Community YMCA 2269 Gottingen St., Halifax



Thank you!

Questions or Comments?