

P.O. Box 1749 Halifax, Nova Scotia B3J 3A5 Canada

Item No. 15.1.5 Halifax Regional Council February 26, 2019

то:	Mayor Savage and Members of Halifax Regional Council
SUBMITTED BY:	Original Signed by
	Jacques Dubé, Chief Administrative Officer
DATE:	January 2, 2019
SUBJECT:	Case CA0123: Proposed Amendments to Administrative Order 29, Respecting HRM Civic Addressing Policies - Street Naming from August 16, 2018 – November 30, 2018

ORIGIN

Street naming and renaming requests submitted through new subdivision applications and development permits from August 16, 2018 – November 30, 2018.

LEGISLATIVE AUTHORITY

Halifax Regional Municipality Charter, s.323 "The Council may... (c): by policy, name or rename any street or private road;"

By-law C-300, Respecting Civic Addressing

Administrative Order #29, Respecting HRM Civic Addressing Policies

RECOMMENDATION

It is recommended that Halifax Regional Council adopt the proposed amendments to Administrative Order 29 Respecting Civic Addressing Policies as set out in Attachment A of this report in order to approve:

- 1. the naming of eight new private lanes as identified in Attachment A and Maps 1, 2, 3, 4, 5, 6 and 7; and
- 2. the naming of a public street in Halifax as identified in Attachment A and Map 8.

BACKGROUND

The *Halifax Regional Municipality Charter* allows Regional Council to name and rename any street or private lane by policy. In accordance with the *HRM Charter*, Council has adopted Administrative Order 29, Respecting HRM Civic Addressing Policies and By-law C-300, Respecting Civic Addressing. Regional Council officially approves all new street names for public streets and private lanes.

Civic Addressing Policy and By-Law

The Civic Addressing By-Law (C-300) requires that all names must be approved in accordance with the Civic Addressing Policy. Schedule A of the Policy contains the guidelines that must be followed for all new street or lane names (see Attachment C). Names are required for those streets or lanes which are submitted through:

- a) the subdivision process for new public street and new private lane and;
- b) the application process for existing un-named private lanes.

The Civic Addressing By-law defines a private lane as any street, road or travel way which serves three or more structures or facilities and is not owned by Halifax Regional Municipality or the Province of Nova Scotia. Therefore, all private lanes providing access to three or more structures or facilities must be named.

Section A4 of the Street Name Guidelines (Schedule A of Admin Order 29) states that no double-barreled names shall be permitted except for HRM place names listed in the Nova Scotia Gazetteer or approved heritage names. Admin Order 46, Asset Naming Policies is the process by which public streets can be approved as heritage names. Therefore, private lane names shall be approved by Regional Council as part of the street naming process. These names are evaluated using the criteria approved through Admin Order 46.

DISCUSSION

The following list of street names have been reviewed in keeping with HRM's Civic Addressing Policies and By-law and staff advises that all the proposed names are consistent with the Policies and By-law. Attachment B provides a more detailed discussion on each recommendation, including an evaluation of the names in relation to the Policies and By-law. Therefore, it is recommended that Regional Council approve all names, as contained in Attachment A.

Proposed Street Namings

1. Private Lane Naming

Proposed Name	Community	Origin	Мар	Rationale For Naming
Breakhard Lane	Elderbank	Subdivision #20648	1	Lane services at least 3 structures or facilities
Brightside Court	Porters Lake	Subdivision #19427	2	Lane services at least 3 structures or facilities
Huntsman Lane	West Chezzetcook	Subdivision #19996	3	Lane services at least 3 structures or facilities
Luka Lane	Hammonds Plains	Subdivision #18177	4	Lane services at least 3 structures or facilities
Maritime Way	Upper Hammonds Plains	Development Permit	5	Lane services at least 3 structures or facilities
Paragon Way	Upper Hammonds Plains	Development Permit	5	Lane services at least 3 structures or facilities
Yellowtail Ridge	West Chezzetcook	Subdivision #21218	6	Lane services at least 3 structures or facilities

- 3 -	
-------	--

Yould Court	Upper Hammonds	Development	7	Lane services at least 3
	Plains	Permit		structures or facilities

2.Public Street Naming

Proposed Name	Community	Origin	Мар	Admin Order Criteria
Alamir Court	Halifax	Subdivision #20661	Q	All public streets shall be
	Παιπαλ	Subdivision #2000 I	0	named

FINANCIAL IMPLICATIONS

The costs associated with the Administration of the HRM's Civic Addressing By-law and Administrative Order can be accommodated within the 2018-2019 operating budget for C420 Land Development and Subdivision.

RISK CONSIDERATION

There are no significant risks associated with the recommendations contained within this report.

COMMUNITY ENGAGEMENT

The community engagement process is consistent with the intent of the HRM Community Engagement Strategy. The level of community engagement was notification and/or consultation with affected property owners in accordance with the HRM Civic Addressing By-law [Section 4(2)]. As per the standard consultation process all relevant property owners were notified and/or consulted.

ENVIRONMENTAL IMPLICATIONS

No environmental implications were identified.

ALTERNATIVE

Regional Council may choose not to approve some or all the street namings and renamings as contained in Attachment A. This alternative is not recommended as these street names meet the street naming criteria set out in HRM's Civic Addressing Policies (Administrative Order 29).

ATTACHMENTS

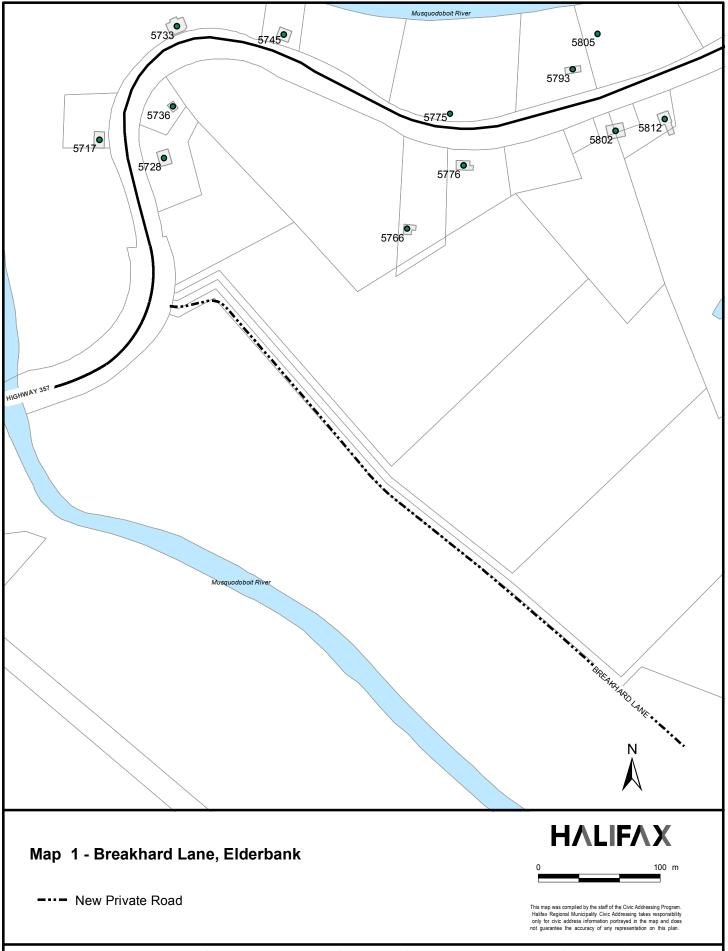
- Map 1: Breakhard Lane, Elderbank
- Map 2: Brightside Court, Porters Lake
- Map 3: Huntsman Lane, West Chezzetcook
- Map 4: Luka Lane, Hammonds Plains
- Map 5: Maritime Way & Paragon Way, Upper Hammonds Plains
- Map 6: Yellowtail Ridge, West Chezzetcook
- Map 7: Yould Court, Upper Hammonds Plains
- Map 8: Alamir Court, Halifax

Attachment A: Amending Administrative Order #29

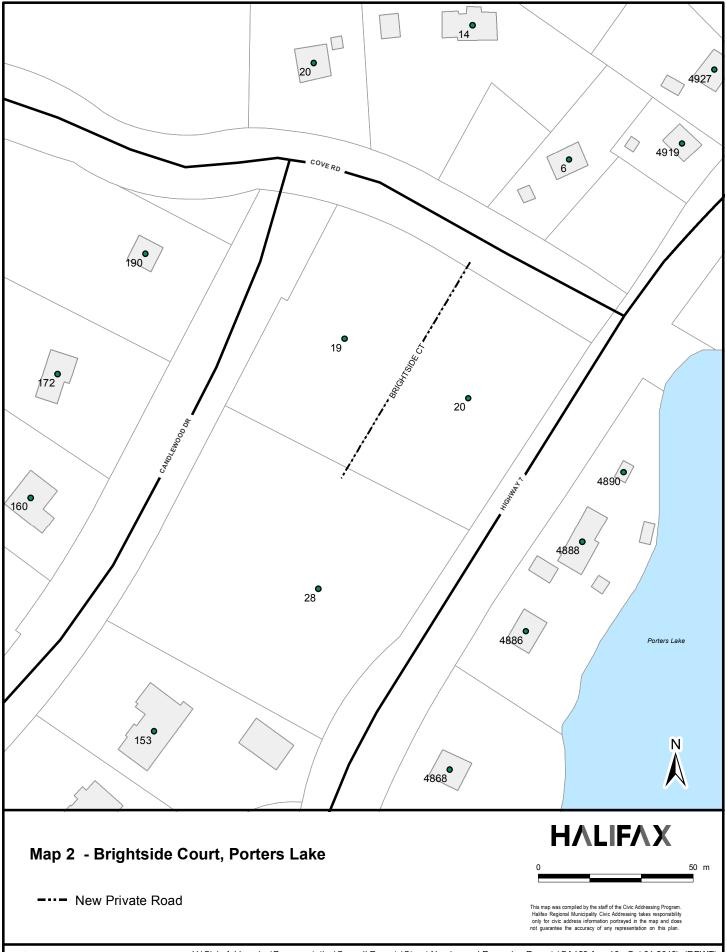
Attachment B: Project Details of Proposed Naming

Attachment C: Administrative Order #29 Schedule A - Street Naming Guidelines

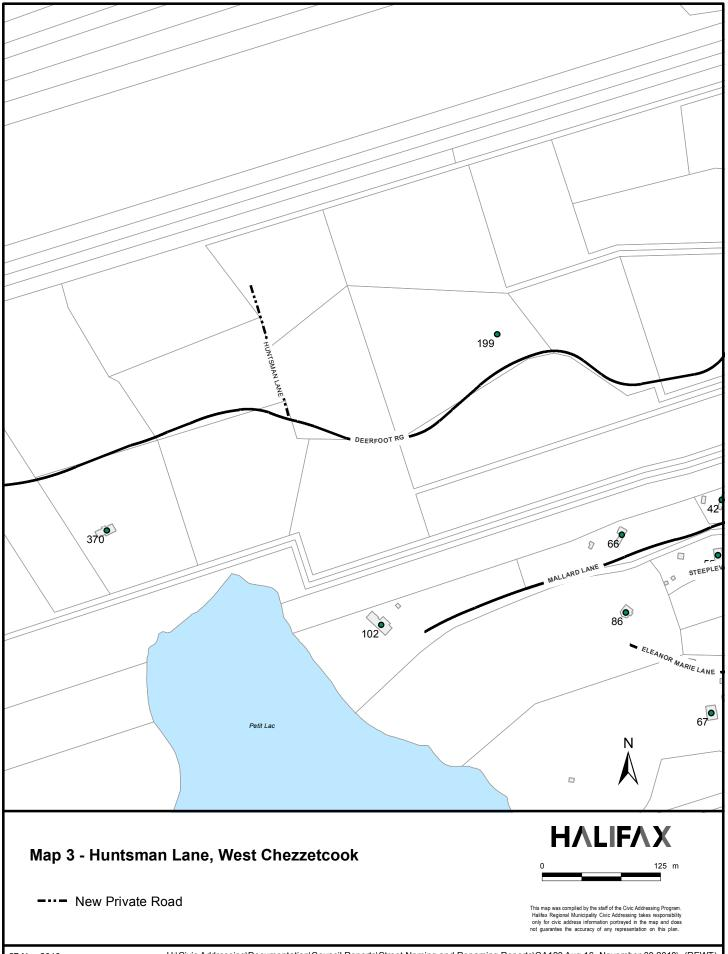
A copy of this report can 902.490.4210.	be obtained online at halifax.ca or by contacting the Office of the Municipal Clerk at
Report Prepared by:	Gayle MacLean, Civic Addressing Coordinator 902.490.4105
Report Approved by:	Original Signed Erin MacIntyre, Manager – Land Development & Subdivision, 902.490.1210
Report Approved by:	Original Signed Steven Higgins, Manager – Current Planning 902.490-4382
Report Approved by:	Original Signed by Alexandree Solution Statement 902.490.4800



H:\Civic Addressing\Documentation\Council Reports\Street Naming and Renaming Reports\CA123 Aug 16 - Oct 31,2018\ (REWT)

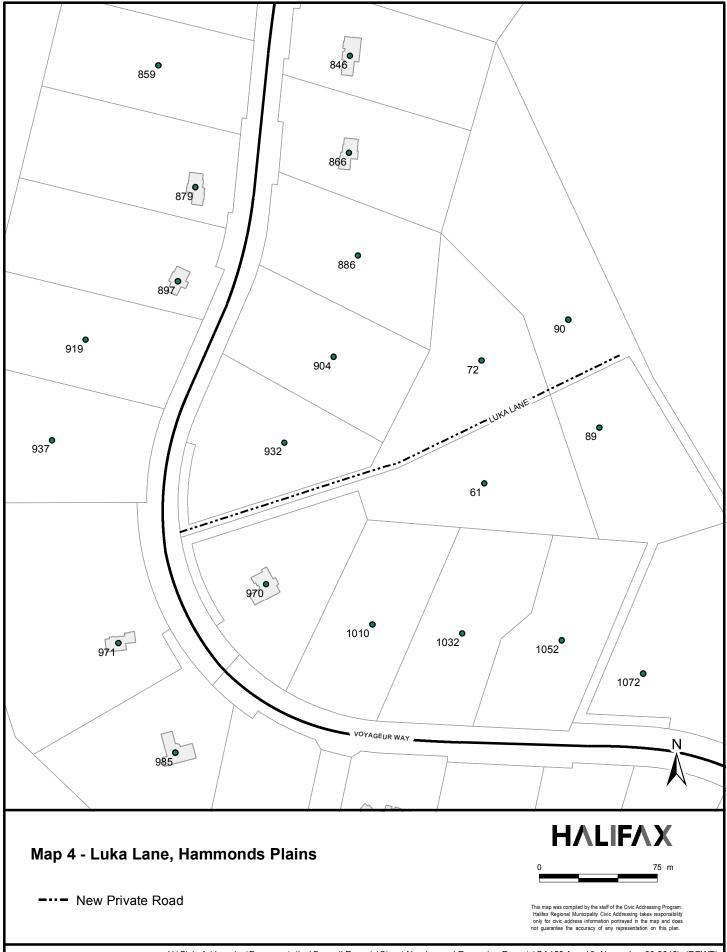


H:\Civic Addressing\Documentation\Council Reports\Street Naming and Renaming Reports\CA123 Aug 16 - Oct 31,2018\ (REWT)

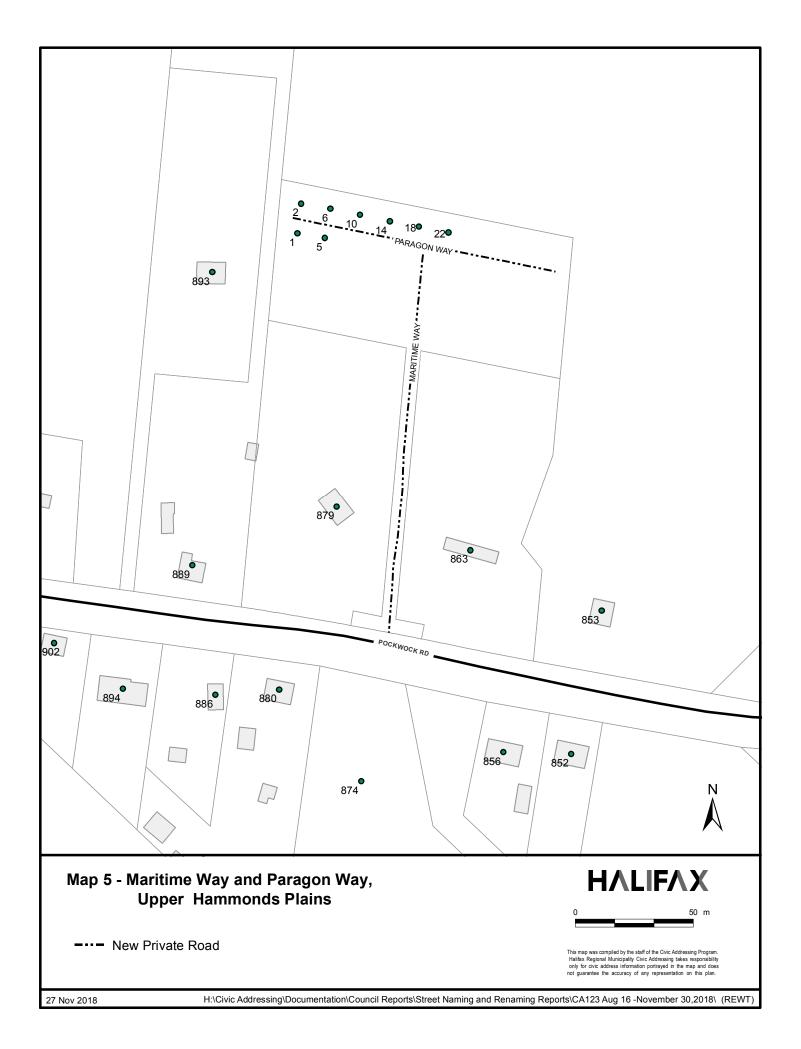


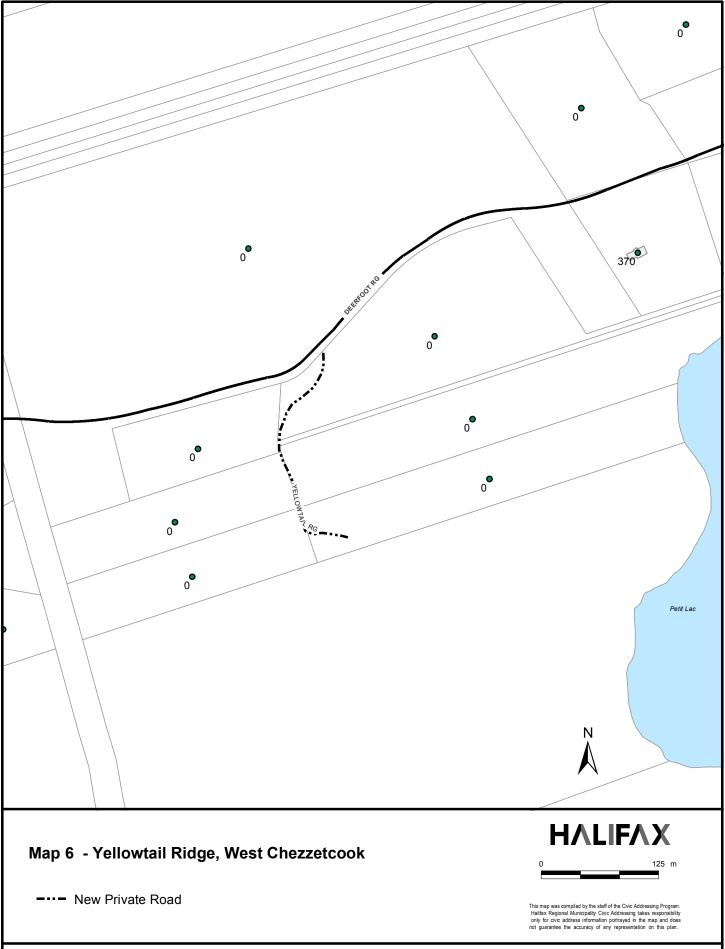
27 Nov 2018

H:\Civic Addressing\Documentation\Council Reports\Street Naming and Renaming Reports\CA123 Aug 16 -November 30,2018\ (REWT)



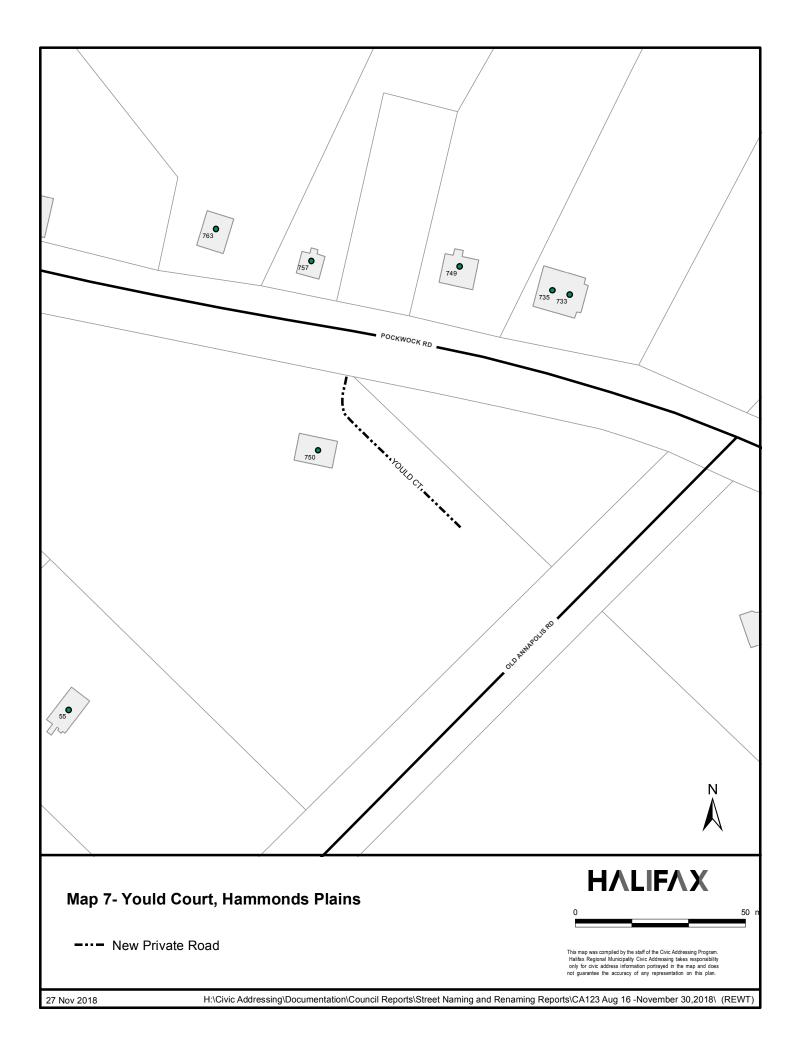
H:\Civic Addressing\Documentation\Council Reports\Street Naming and Renaming Reports\CA123 Aug 16 -November 30,2018\ (REWT)

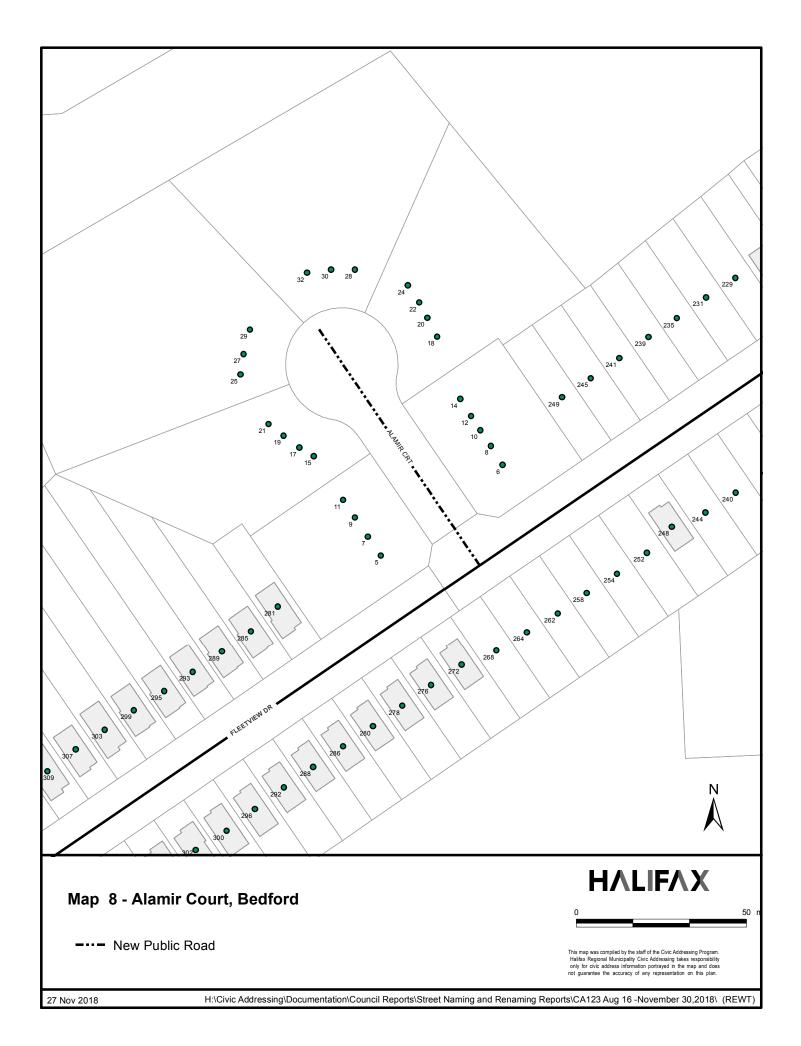




22 Nov 2018

H:\Civic Addressing\Documentation\Council Reports\Street Naming and Renaming Reports\CA123 Aug 16 -November 30,2018\ (REWT)





Attachment A: (Amending Administrative Order #29)

HALIFAX REGIONAL MUNICIPALITY ADMINISTRATIVE ORDER 29 RESPECTING HRM CIVIC ADDRESSING POLICIES

BE IT RESOLVED that Administrative Order 29, Respecting HRM Civic Addressing Policies, is further amended as follows:

1. Schedule C is amended by adding the following row after the row starting "Alabaster" and before the row starting "Alan":

ALAMIR	COURT	HALIFAX	Date of Council Approval
--------	-------	---------	--------------------------

2. Schedule C is further amended by adding the following row after the row starting "Breaker" and before the row starting "Bree":

BREAKHARD LANE ELDERBANK Date of Council Approval

3. Schedule C is further amended by adding the following row after the row starting "Bridle" and before the row starting "Broad":

BRIGHTSIDE COURT	PORTERS LAKE	Date of Council Approval
------------------	--------------	--------------------------

4. Schedule C is further amended by adding the following row after the row starting "Hunterwood" and before the row starting "Hurricane":

HUNTSMAN	LANE	WEST CHEZZETCOOK	Date of Council Approval
----------	------	------------------	--------------------------

5. Schedule C is further amended by adding the following row after the row starting "Lucy" and before the row starting "Lumpkin":

LUKA LANE HAMMONDS PLAINS Date of Council Approval
--

6. Schedule C is further amended by adding the following row after the row starting "Marine Parade" and before the row starting "Marjorie Russell":

MARITIME WAY UPPER HAMMONDS PLAINS Date of Council Approval	
---	--

7. Schedule C is further amended by adding the following row after the row starting "Paradise" and before the row starting "Parbury":

PARAGON WAY UPPER HAMMONDS PLAINS Date of Council Approval
--

8. Schedule C is further amended by adding the following row after the row starting "Yearling" and before the row starting "Yew":

YELLOWTAIL RIDGE WEST CHEZZETCOOK Date of Council Approval
--

9. Schedule C is further amended by adding the following row after the row starting "Yezen" and before the row starting "Zigzag":

YOULD COURT UPPER HAMMONDS PLAINS Date of Council Approval	
--	--

Attachment B: Project Details of Proposed Street Renaming and Naming

1. Private Lane Namings:

a) Breakhard Lane, Elderbank, Private Lane Naming

Reason for the naming:	This private lane was created through subdivision #20648. A map of the proposed Breakhard Lane is included as Map 1.
<u>Civic Addressing</u> <u>By-law/Policy:</u>	As per section 3(h) of the Civic Addressing By-law a private road means any street, road or travel way which serves three or more structures or facilities and is not owned by HRM or the Province of Nova Scotia. There will be at least three (3) structures accessed by this lane and in accordance with Policies, any lane providing access to three or more structures shall be named and the structures addressed accordingly.
HRM Civic Addressing Public Safety Committee:	The Committee does not provide recommendations on private lane namings.
Proposed Name:	Breakhard Lane - This name was suggested by the property owners. This name meets the street naming criteria laid out in the Policies.
Recommendation:	In accordance with the By-law and Policies civic addressing staff recommends that the un-named lane way, as shown in Map 1, be named Breakhard Lane.
b) Brightside Court, Porter	s Lake, Private Lane Naming
<u>Reason for</u> The naming:	This private lane was created through subdivision #19427. A map of proposed Brightside Court is included as Map 2.
<u>Civic Addressing</u> <u>By-law/Policy:</u>	As per section 3(h) of the Civic Addressing By-law a private road means any street, road or travel way which serves three or more structures or facilities and is not owned by HRM or the Province of Nova Scotia. There will be at least three (3) structures accessed by this lane and in accordance with Policies, any lane providing access to three or more structures shall be named and the structures addressed accordingly.
HRM Civic Addressing Public Safety Committee:	The Committee does not provide recommendations on private lane namings.
Proposed Name:	Brightside Court – This name was suggested by the property owner. This name meets the street naming criteria laid out in the Policies.
Recommendation:	In accordance with the By-law and Policies civic addressing staff recommends that the un-named lane way, as shown in Map 2, be named Brightside Court.

c) Huntsman Lane, West Chezzetcook, Private Lane Naming

Reason for the naming:	This private lane was created through subdivision #19996. A map of the proposed Huntsman Lane is included as Map 3.
<u>Civic Addressing</u> <u>By-law/Policy:</u>	As per section 3(h) of the Civic Addressing By-law a private road means any street, road or travel way which serves three or more structures or facilities and is not owned by HRM or the Province of Nova Scotia. There will be at least three (3) structures accessed by his lane and in accordance with Policies, any lane providing access to three or more structures shall be named and the structures addressed accordingly.
HRM Civic Addressing Public Safety Committee:	The Committee does not provide recommendations on private lane namings.
Proposed Name:	Huntsman Lane - This name was suggested by the property owner. This name meets the street naming criteria laid out in the Policies.
Recommendation:	In accordance with the By-law and Policies civic addressing staff recommends that the un-named lane way, as shown in Map 3, be named Huntsman Lane.
d) Luka Lane, Hammonds	Plains, Private Lane Naming
Reason for the naming:	This private lane was created through subdivision #18177. A map of the proposed Luka Lane is included as Map 4.
<u>Civic Addressing</u> <u>By-law/Policy:</u>	As per section 3(h) of the Civic Addressing By-law a private road means any street, road or travel way which serves three or more structures or facilities and is not owned by HRM or the Province of Nova Scotia. There will be at least three (3) structures accessed by his lane and in accordance with Policies, any lane providing access to three or more structures shall be named and the structures addressed accordingly.
HRM Civic Addressing Public Safety Committee:	The Committee does not provide recommendations on private lane namings.
Proposed Name:	Luka Lane - This name was suggested by the property owner. This name meets the street naming criteria laid out in the Policies.
Recommendation:	In accordance with the By-law and Policies civic addressing staff recommends that the un-named lane way, as shown in Map 4, be named Luka Lane.

e) Maritime Way, Upper Hammonds Plains, Private Lane Naming

Reason for the naming:	This private lane was created through a development permit. A map of the proposed Maritime Way is included as Map 5.			
<u>Civic Addressing</u> <u>By-law/Policy:</u>	As per section 3(h) of the Civic Addressing By-law a private road means any street, road or travel way which serves three or more structures or facilities and is not owned by HRM or the Province of Nova Scotia. There will be three (3) structures accessed by this lane and in accordance with Policies, any lane providing access to three or more structures shall be named and the structures addressed accordingly.			
HRM Civic Addressing Public Safety Committee:	The Committee does not provide recommendations on private lane namings.			
Proposed Name:	Maritime Way - This name was suggested by the property owner. This name meets the street naming criteria laid out in the Policies.			
Recommendation:	In accordance with the By-law and Policies civic addressing staff recommends that the un-named lane way, as shown in Map 5, be named Maritime Way.			
f) Paragon Way, Upper Ha	mmonds Plains, Private Lane Naming			
Reason for the naming:	This private lane was created through a development permit. A map of the proposed Paragon Way is included as Map 5.			
<u>Civic Addressing</u> <u>By-law/Policy:</u>	As per section 3(h) of the Civic Addressing By-law a private road means any street, road or travel way which serves three or more structures or facilities and is not owned by HRM or the Province of Nova Scotia. There will be three (3) structures accessed by this lane and in accordance with Policies, any lane providing access to three or more structures shall be named and the structures addressed accordingly.			
HRM Civic Addressing Public Safety Committee:	The Committee does not provide recommendations on private lane namings.			
Proposed Name:	Paragon Way - This name was suggested by the property owner. This name meets the street naming criteria laid out in the Policies.			
Recommendation:	In accordance with the By-law and Policies civic addressing staff recommends that the un-named lane way, as shown in Map 5, be named Paragon Way.			

g) Yellowtail Ridge, West Chezzetcook, Private Lane Naming

Reason for the naming:	This private lane was created through subdivision #21218. A map of the proposed Yellowtail Ridge is included as Map 6.
<u>Civic Addressing</u> <u>By-law/Policy:</u>	As per section 3(h) of the Civic Addressing By-law a private road means any street, road or travel way which serves three or more structures or facilities and is not owned by HRM or the Province of Nova Scotia. There will be at least three (3) structures accessed by his lane and in accordance with Policies, any lane providing access to three or more structures shall be named and the structures addressed accordingly.
HRM Civic Addressing Public Safety Committee:	The Committee does not provide recommendations on private lane namings.
Proposed Name:	Yellowtail Ridge - This name was suggested by the property owner. This name meets the street naming criteria laid out in the Policies.
Recommendation:	In accordance with the By-law and Policies civic addressing staff recommends that the un-named lane way, as shown in Map 6, be named Yellowtail Ridge.
h) Yould Court, Upper Han	nmonds Plains, Private Lane Naming
Reason for the naming:	This private lane was created through a development permit. A map of the proposed Yould Court is included as Map 7.
<u>Civic Addressing</u> <u>By-law/Policy:</u>	As per section 3(h) of the Civic Addressing By-law a private road means any street, road or travel way which serves three or more structures or facilities and is not owned by HRM or the Province of Nova Scotia. There will be three (3) structures accessed by this lane and in accordance with Policies, any lane providing access to three or more structures shall be named and the structures addressed accordingly.
HRM Civic Addressing Public Safety Committee:	The Committee does not provide recommendations on private lane namings.
Proposed Name:	Yould Court - This name was suggested by the developer. This name meets the street naming criteria laid out in the Policies.
Recommendation:	In accordance with the By-law and Policies civic addressing staff recommends that the un-named lane way, as shown in Map 7, be named Yould Court.

2. Public Street Naming:

a) Alamir Court, Halifax

Reason for the renaming:	This public street is being named through subdivision #20661 (Map 8). A map of the proposed Alamir Court is included as Map 8.
Civic Addressing By-law/Policy:	Halifax Regional Municipality's Charter allows for Regional Council to name and rename any street or private road in accordance with the Civic Addressing Policies as submitted through the subdivision process for new public streets and new private roads.
HRM Civic Addressing Public Safety Committee:	The Committee does not provide recommendations on public street namings.
Proposed Name:	Alamir Court, Halifax – this name was suggested by the developer. This name meets the street naming criteria laid out in the Policies.
Recommendation:	In accordance with the By-law, Policies and Standard Procedures, civic addressing staff recommends that the unnamed public street, as shown in Map 8, be named Alamir Court and signed appropriately.

Schedule A Street Naming Guidelines

General Principles

<u>Uniqueness</u> - there should be no duplication of names.

<u>Distinctiveness</u> - names that sound very similar should be avoided in order to avoid diction problems when people are making emergency calls under stress

<u>Continuity</u> - a road running in one direction should have one name only and should have the same name throughout its entire length.

Guidelines

Street Name Characteristics

- A1. No name shall be duplicated including similar names that are differentiated by street type.
- A2. No name shall sound like an existing name.
- A3. No name shall contain numbers, special characters, decimals, hyphens, apostrophes, periods, or punctuation of any kind.
- A4. No double barreled names shall be permitted except for HRM place names listed in the Nova Scotia Gazetteer or approved heritage names.
- A5. No streets names shall incorporate product, trademark or copyright names.
- A6. No name of more than 10 characters in length shall be permitted where the street type is more than 2 characters in length and no name of more than 11 characters in length shall be permitted where the street type is 2 characters in length except for HRM place names listed in the Nova Scotia Gazetteer or approved heritage names.

Street Type Definitions (new streets only)

A7.	An appropriate street type shall be used as follows:
-----	--

Street Type	Use Guideline currently under review	Primary Abbreviation (Database Application)	Secondary Abbreviation (Signage Application)	Notes
Avenue		AVE	AVE	
Boulevard		BLVD	BLVD	
Brae		BRAE	BR	No longer accepted
Circle		CIRC	CIR	
Close		CLOSE	CL	
Connector		CONN	CN	No longer accepted
Court		CRT	СТ	
Crescent		CRES	CR	
Crest		CREST	CRST	No longer accepted
Cross		CROSS	CRS	No longer accepted
Diversion		DIVRSN	DIV	No longer accepted
Drive		DR	DR	
East		EAST		No longer accepted
Extension		EXTN	EXT	No longer accepted
Gate		GATE	GT	
Gateway		GTWY	GWY	No longer accepted
Green		GREEN	GRN	
Grove		GROVE	GRV	
Hall		HALL	HL	No longer accepted
Heights		HTS	HTS	
Highway		HWY	HWY	
Hill		HILL	HL	
Street Type	Use Guideline currently under review	Primary Abbreviation (Database Application)	Secondary Abbreviation (Signage Application)	Notes

Landing	LNDG	LDG	
Lane	LANE	LN	
Loop	LOOP	LP	
Park	PARK	РК	
Parkway	РКҮ	РКҮ	
Path	РАТН	РТН	
Place	PLACE	PL	
Ramp	RAMP	RMP	
Ridge	RIDGE	RG	
Road	RD	RD	
Route	RTE	RTE	
Row	ROW	ROW	
Run	RUN	RUN	
Siding	SI	SI	No longer accepted
Square	SQR	SQ	No longer accepted
Street	ST	ST	
Terrace	TERR	TR	
Trail	TRL	TL	
Turn	TURN	TRN	No longer accepted
Walk	WALK	WK	
Water Access	WA		
Way	WAY	WAY	
West	WEST		No longer accepted
Woods	WOODS	WDS	No longer accepted

Italics indicates legacy street types that are no longer acceptable in HRM.

Street Network Considerations

- A8. Continuous streets shall have one name throughout their entire length.
- A9. No street name shall be continued through a right angle turn.
- A10. A continuous street intersecting the same collector road more than twice shall be given a different name.

- A11. The same name shall not be used at both ends of a loop road if the middle portion of the road has not been taken over by the Municipality.
- A12. A cul-de-sac shall have a different street name from its cross road.

Water Access

A13. Where access to a property is by water only, the street name shall be deemed to be the name of the island or waterbody as listed in the Nova Scotia Gazetteer.

Heritage Names

- A14. The use of heritage names shall be encouraged.
- A15. All street names for the community of Bedford (Municipal District 21) shall conform with the former <u>Town of Bedford Street Naming Policy (1987)</u>¹.

Theme Names

A16. Where street names in a neighbourhood are based on a specific theme, the name of all new street within the neighbourhood shall be consistent with the theme.

¹ This policy is currently administered by the Development Officer for the Central Region