




PLANNING & DEVELOPMENT | HALIFAX



PLANNING & DEVELOPMENT | HALIFAX

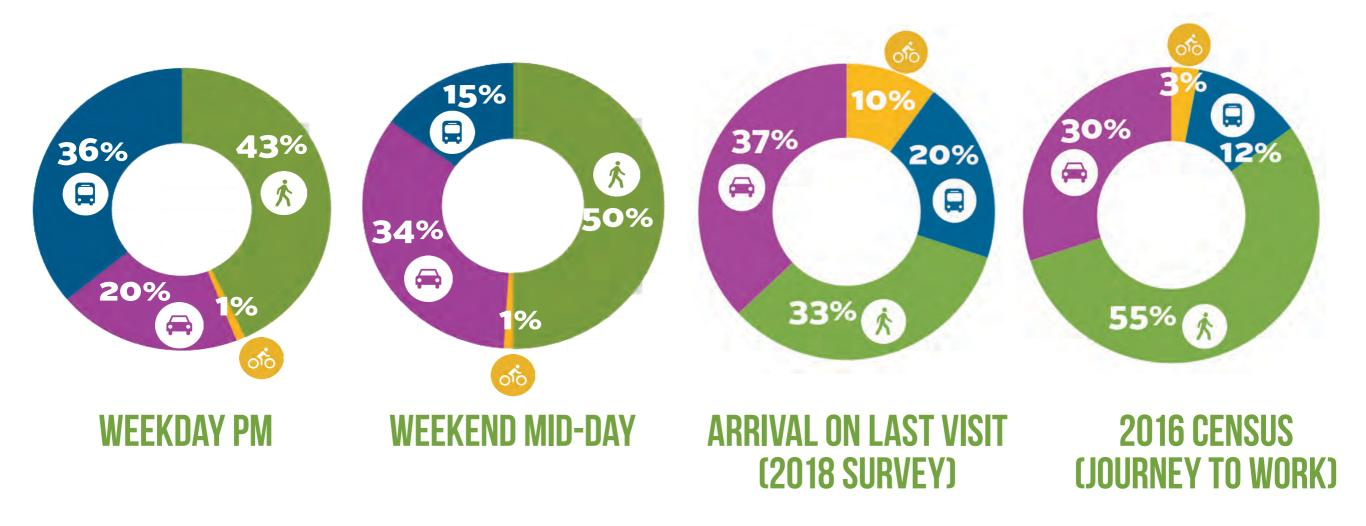
#ImagineSGR

CURRENT COUNCIL PRIORITIES

- COUNCIL'S COMMITMENT TO DOWNTOWN REVITALIZATION = APPROVED FUNDS FOR ARGYLE & SGR
- CENTRAL LIBRARY AND OTHER DOWNTOWN IMPROVEMENTS = MOMENTUM
- •INTEGRATED MOBILITY PLAN = COMPLETE STREETS APPROACH AND STREET AS PLACE
- HALIFAX TRANSIT MOVING FORWARD TOGETHER PLAN = TRANSIT PRIORITY CORRIDOR
- NOVA SCOTIA ACCESSIBILITY ACT = BARRIER FREE DESIGN
- •URBAN FOREST MASTER PLAN = MORE (HEALTHY) TREES IN THE DOWNTOWN



TRANSPORTATION MODE SPLIT



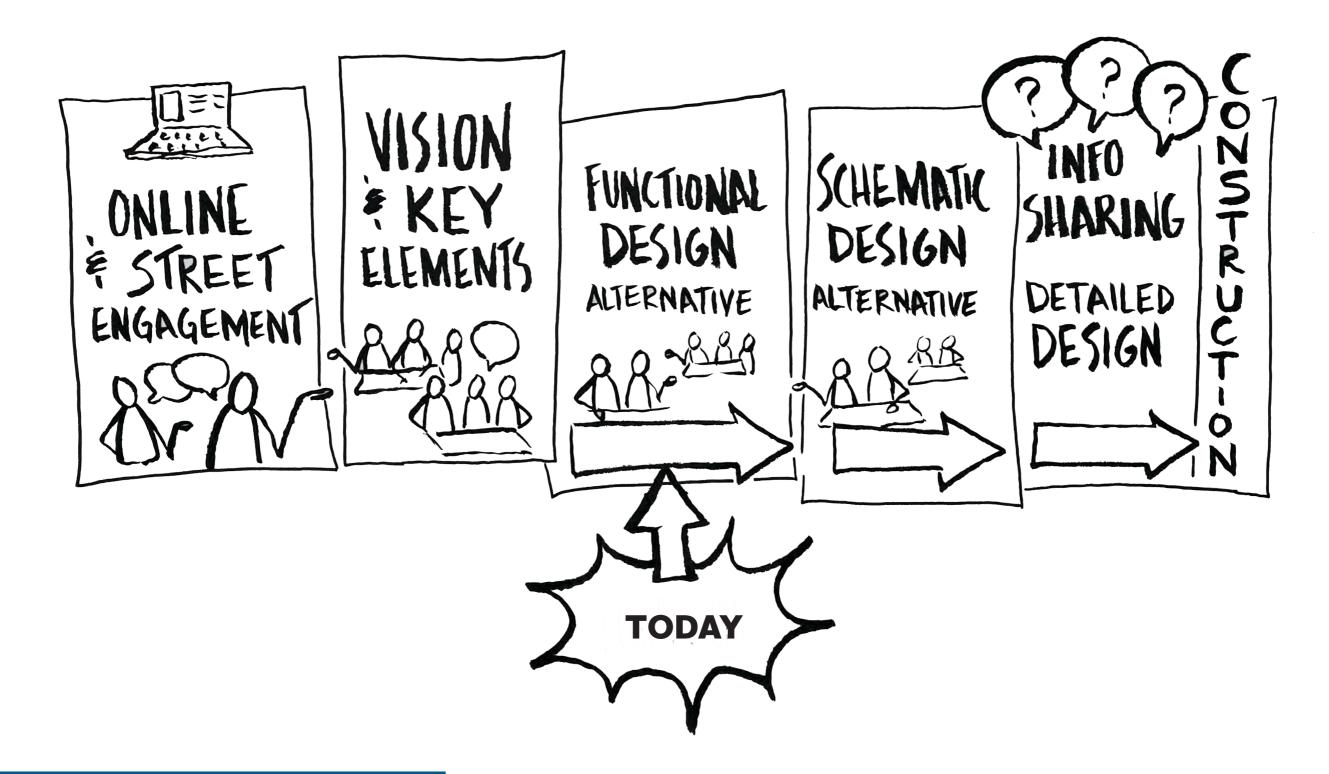
SUMMER 2018 ENGAGEMENT - WHAT WOULD YOU CHANGE MOST?



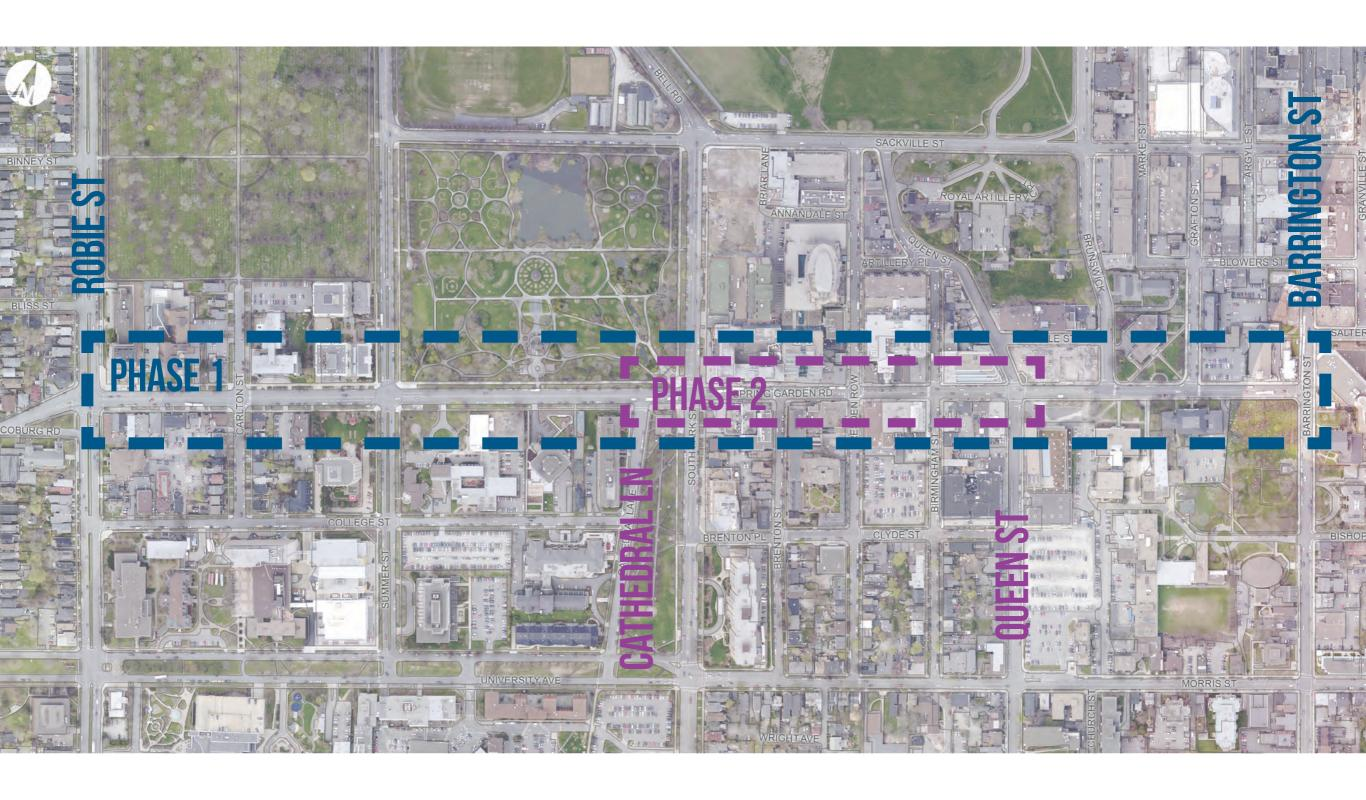
MORE PEDESTRIAN-FOCUSED (DE-EMPHASIZE AUTOMOBILE USAGE)

RESTRICT STREET USAGE TO BUSES AND TAXIS ONLY

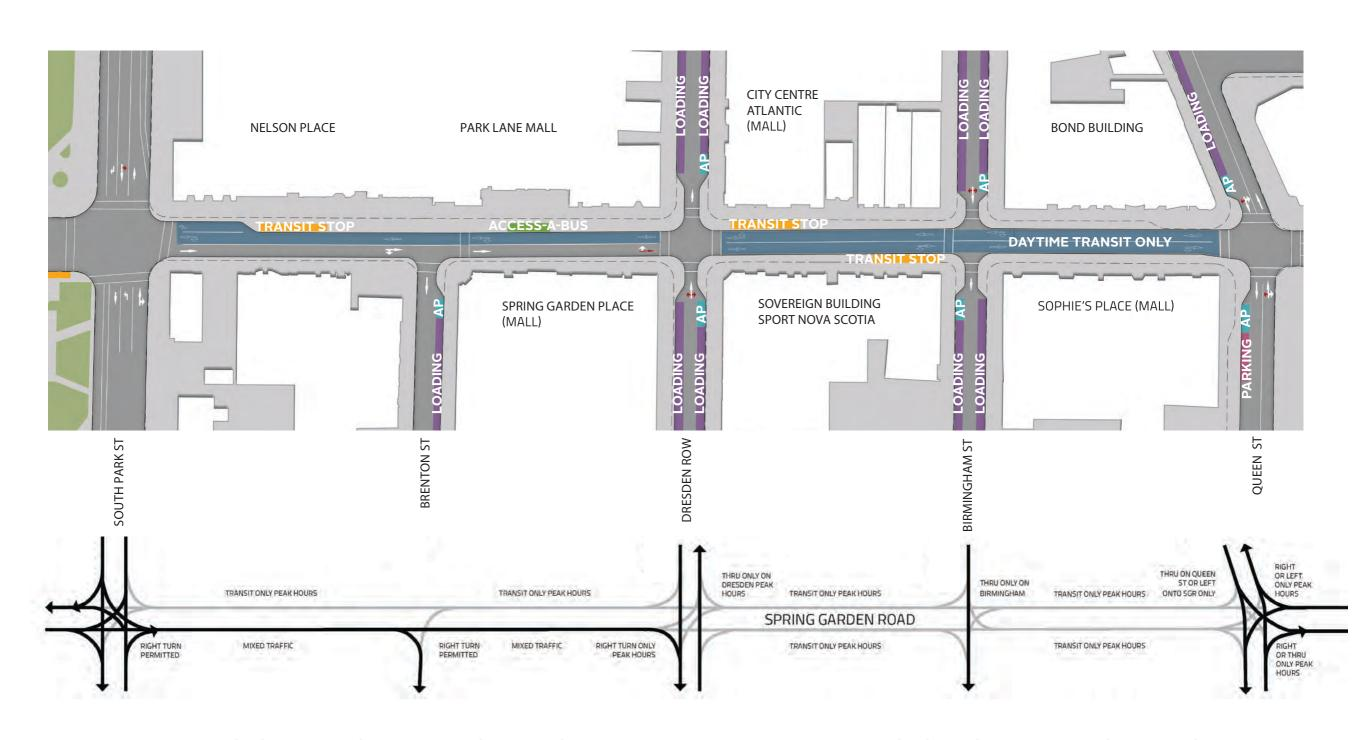
PROJECT PROCESS



FUNCTIONAL (PHASE 1) VS SCHEMATIC (PHASE 2) LIMITS



OPTION 3 - DAYTIME TRANSIT CORRIDOR



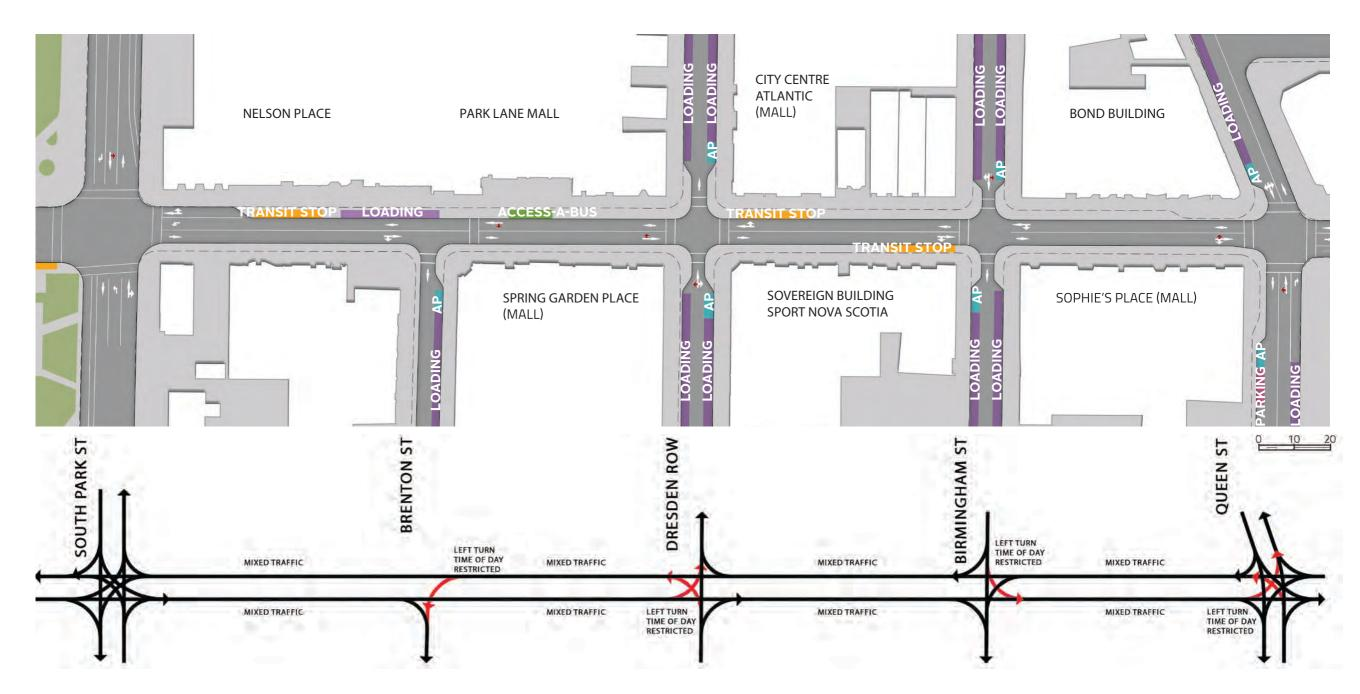
- DAYTIME BUS ONLY –QUEEN TO DRESDEN
- BUS STOPS ON SIDEWALK EXTENSIONS

- NO ON-STREET LOADING
- MAXIMIZES THE SIDEWALK- MOST OPPORTUNITIES FOR AMENITIES





OPTION 4 - HYBRID OPTION



- MAXIMIZES THE SIDEWALK— MOST OPPORTUNITIES FOR AMENITIES
- ONE SPACE DESIGNED FOR LOADING

- BUS STOPS ON SIDEWALK EXTENSIONS
- MOST LEFT TURNS PROHIBITED





EVALUATION CRITERIA SUMMARY

TRANSIT OPERATIONS - 20%

TRANSIT PASSENGER AMENITIES - 20%

PEDESTRIAN MOVEMENT - 20%

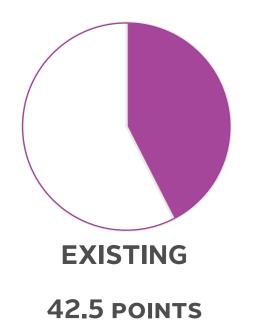
RETAIL / PEDESTRIAN EXPERIENCE & INTERACTION - 20%

LOADING - 5%


PARKING - 5%

VEHICULAR TRAFFIC - 5%

BICYCLE TRAFFIC - 5%

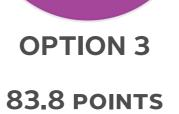


PLANNING & DEVELOPMENT











ONE-WAY ANALYSIS - STREETS CONSIDERED

