Re: Item No. 12.3

ROBIE + CUNARD

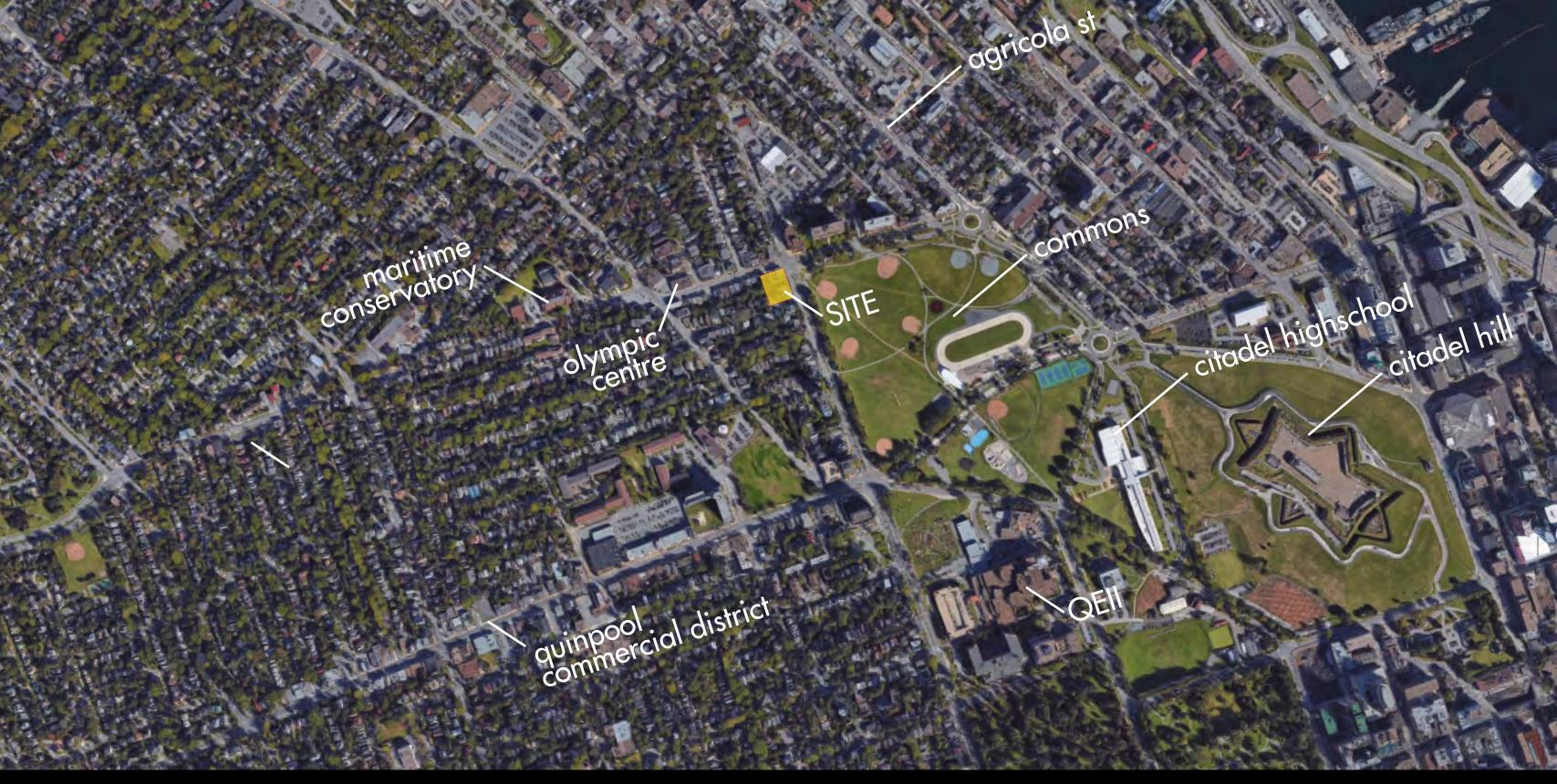
- HALIFAX -

- PRESENTED BY -



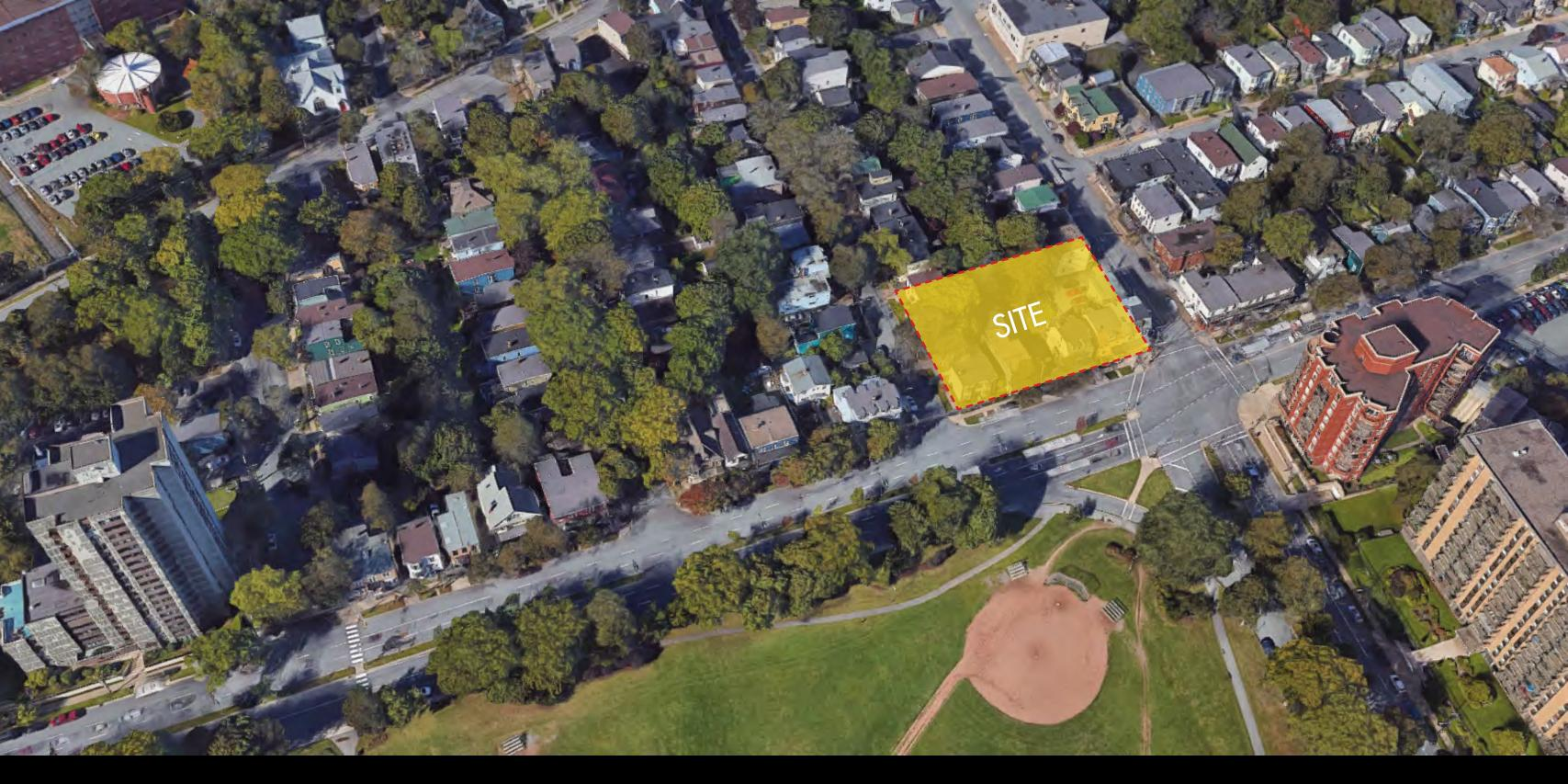
ARCHITECTS

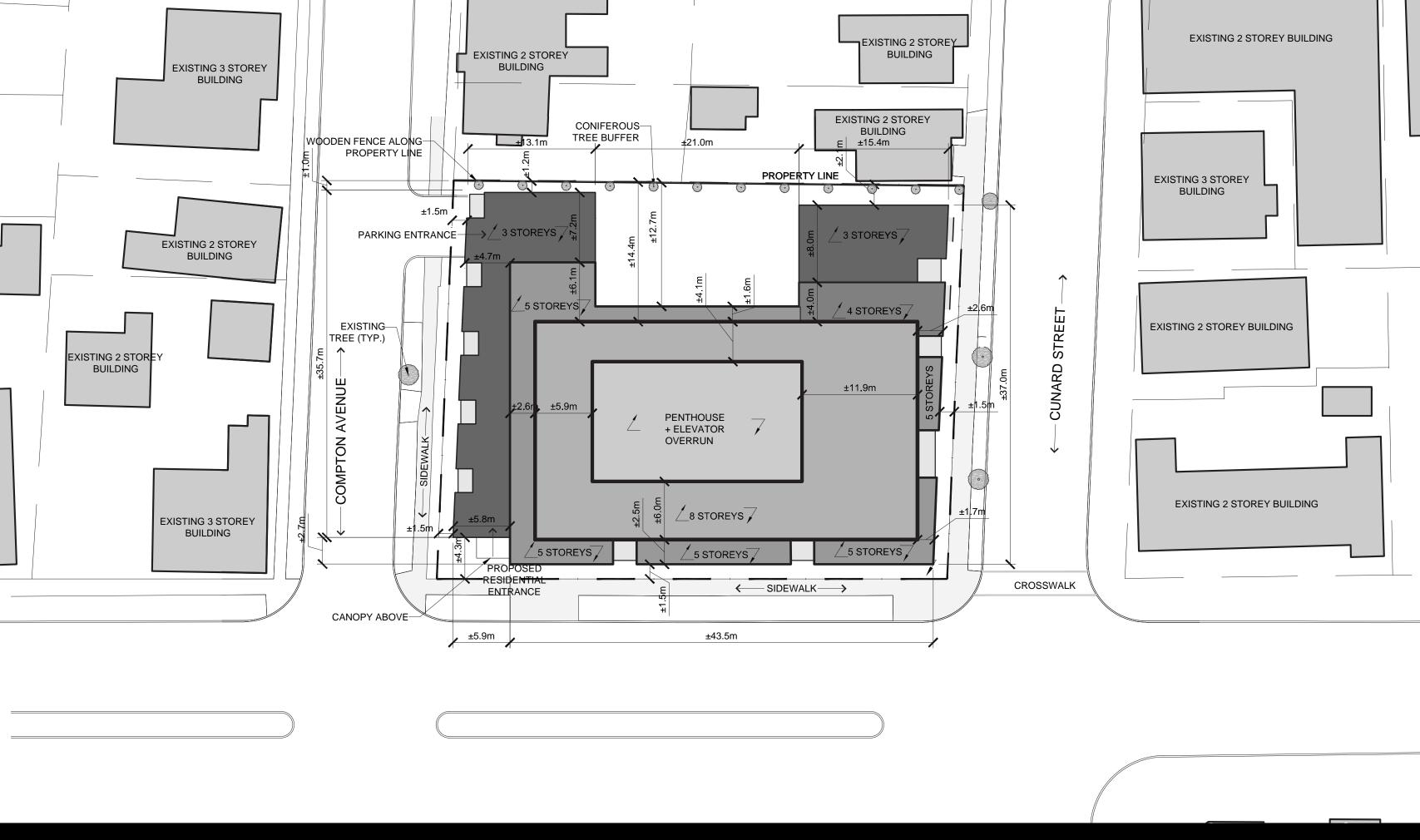
- THE GREATER CONTEXT -

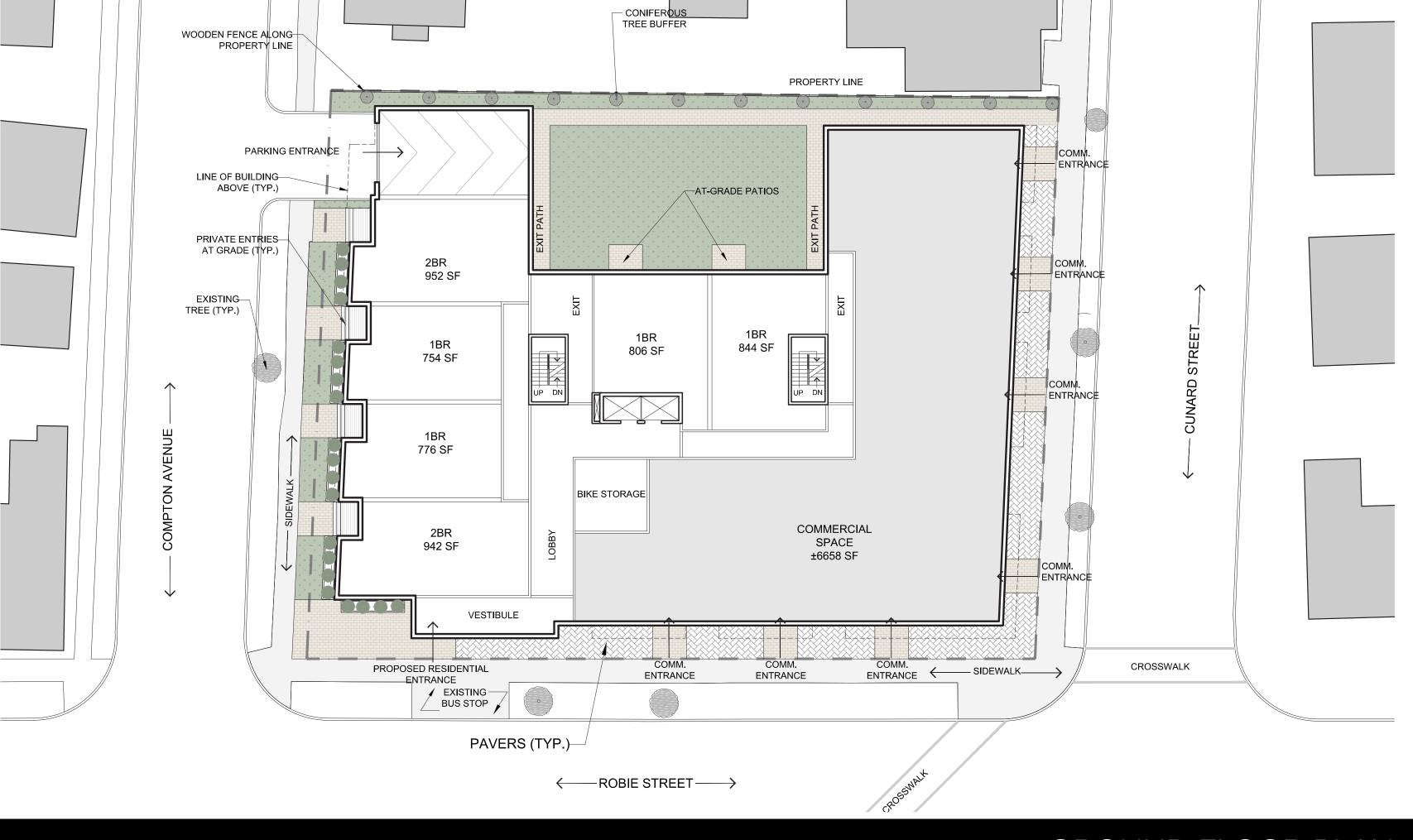


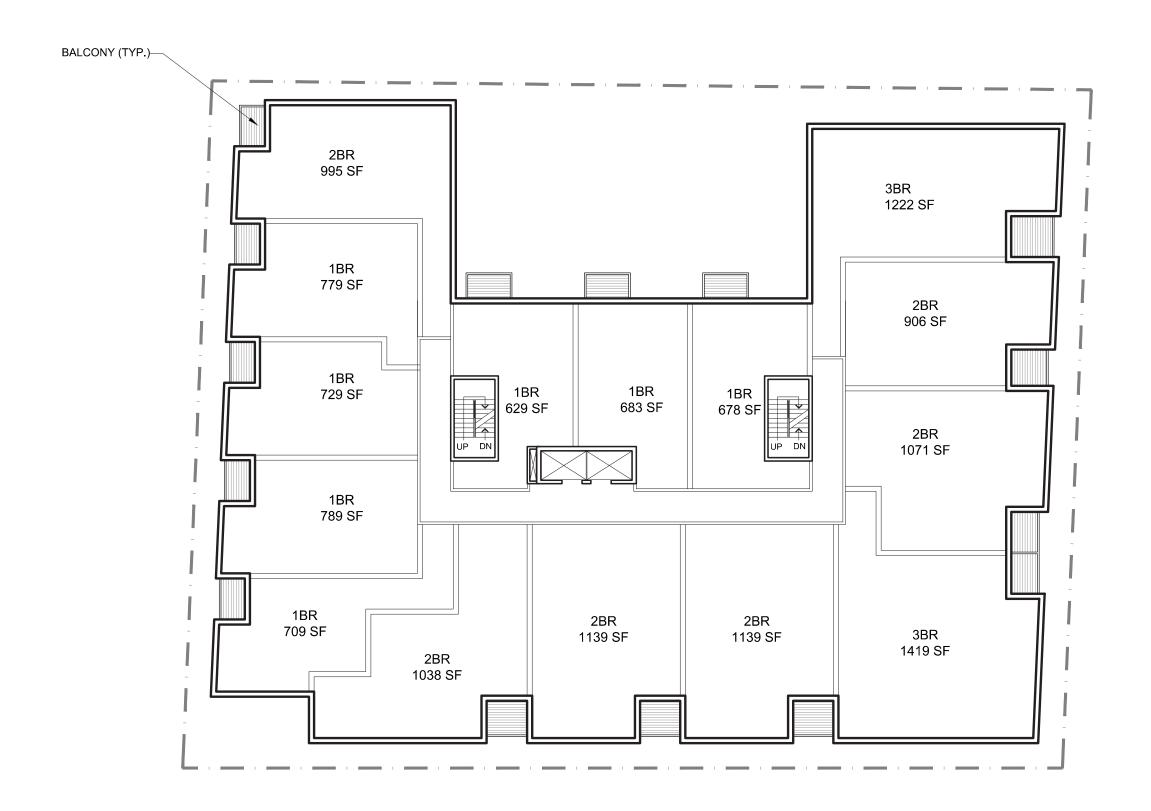
- THE IMMEDIATE CONTEXT -

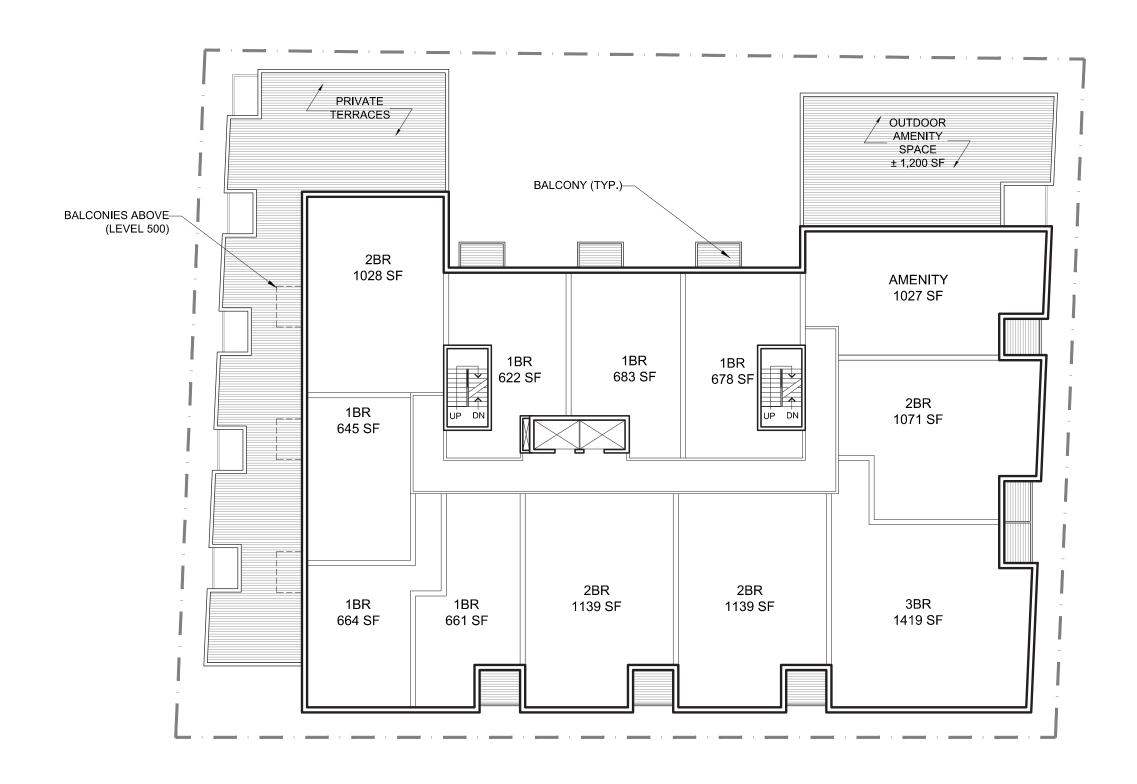


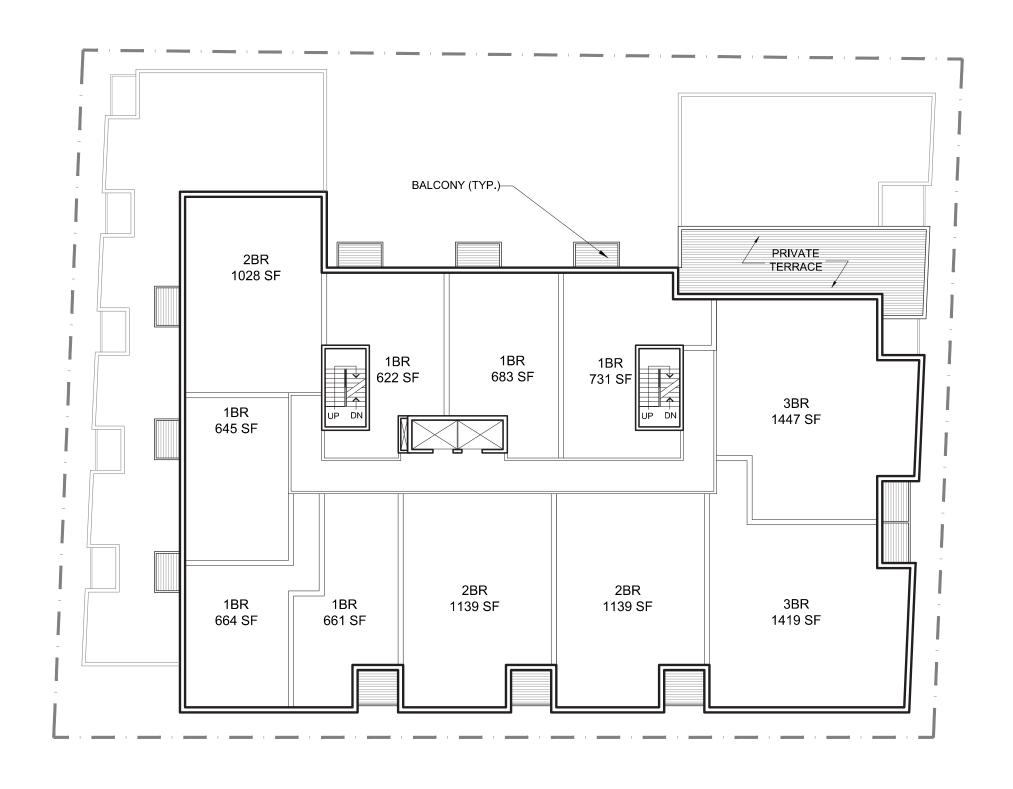


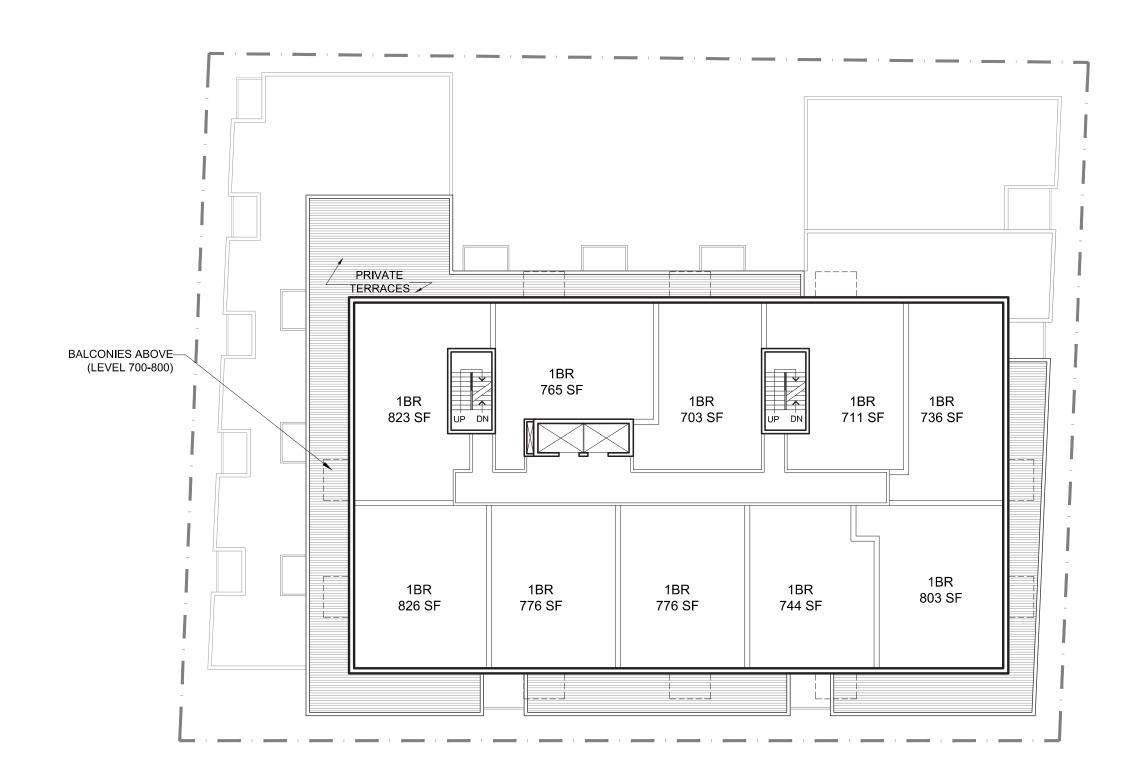


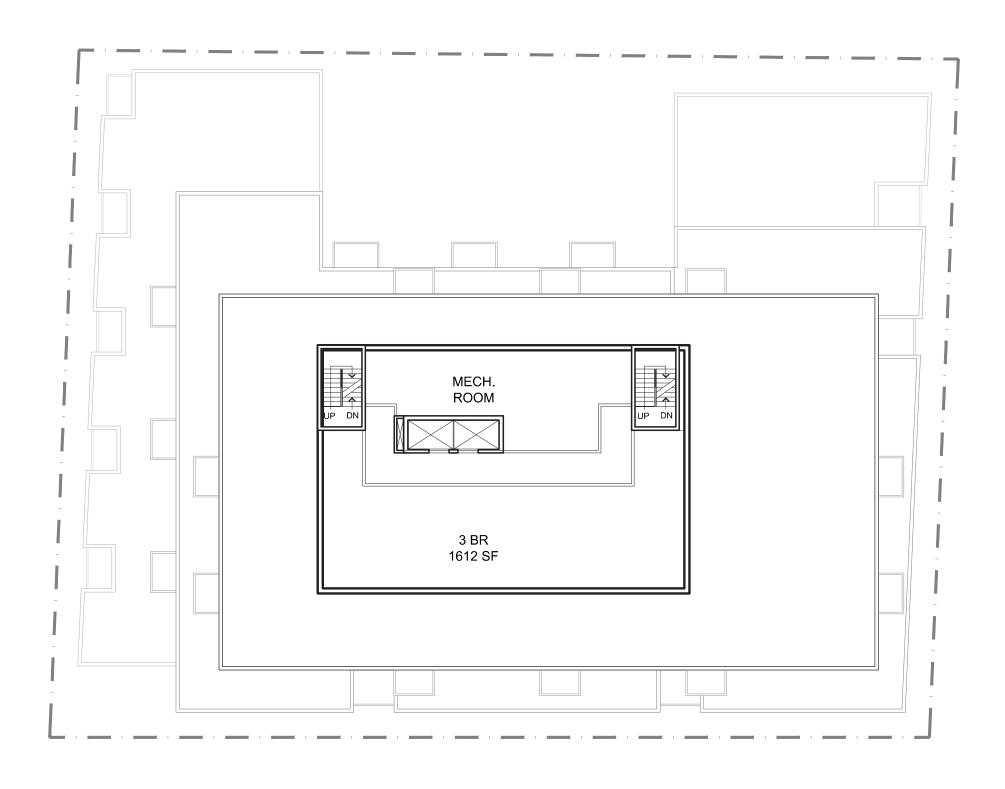














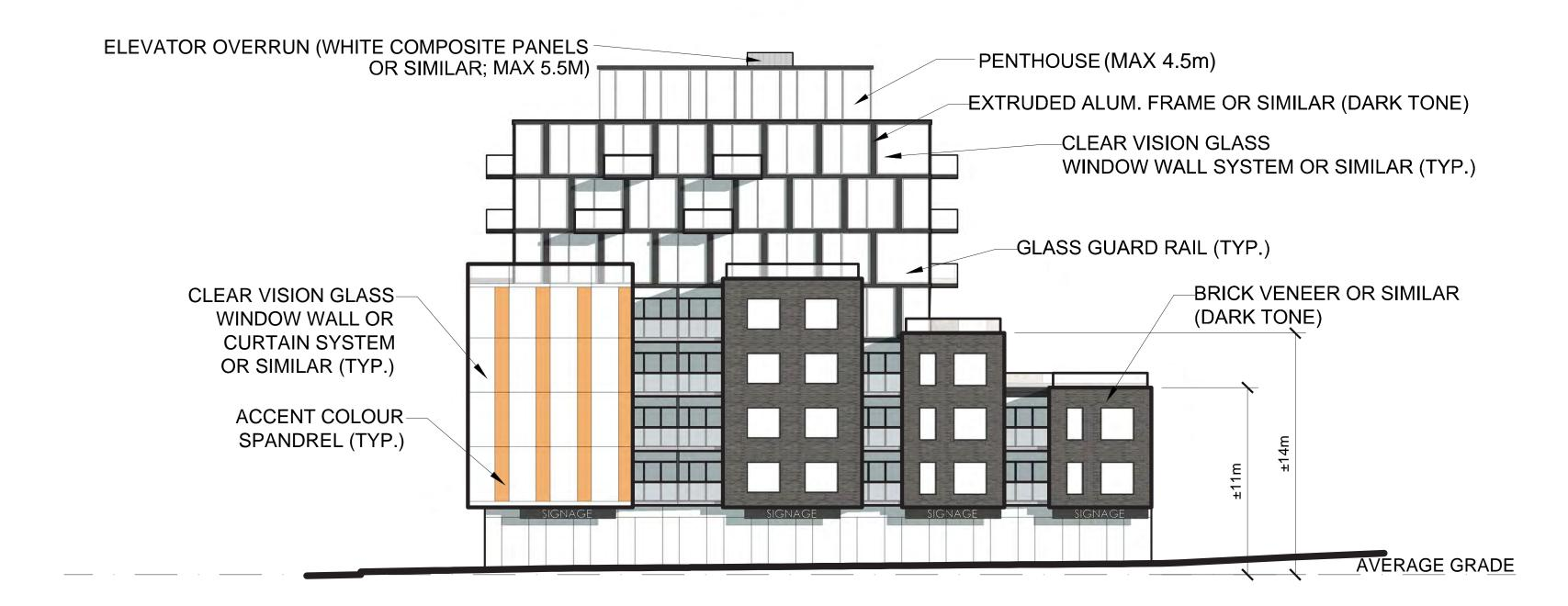
SITE DATA

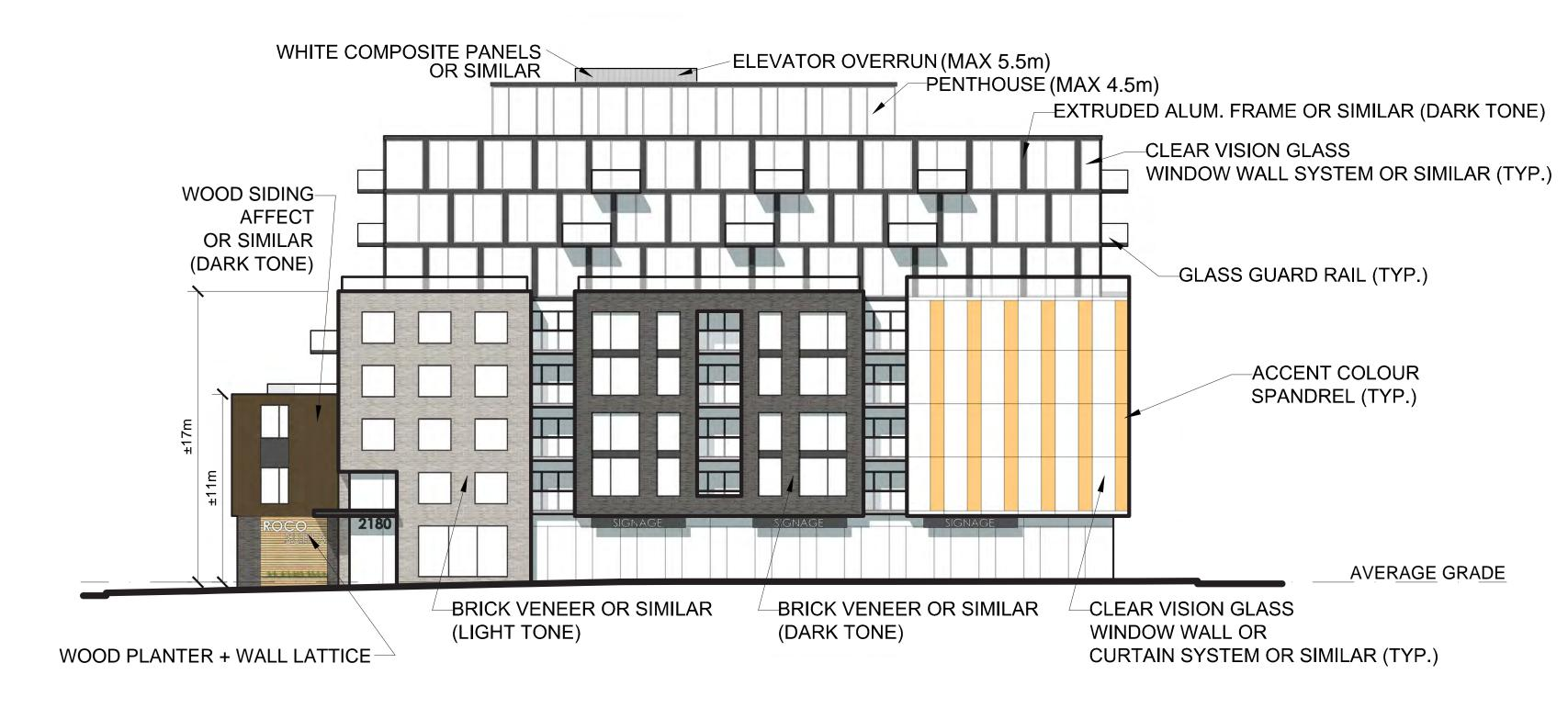
LOT AREA 23,046 SF FLOORS 3/4/5/8 + penthouse

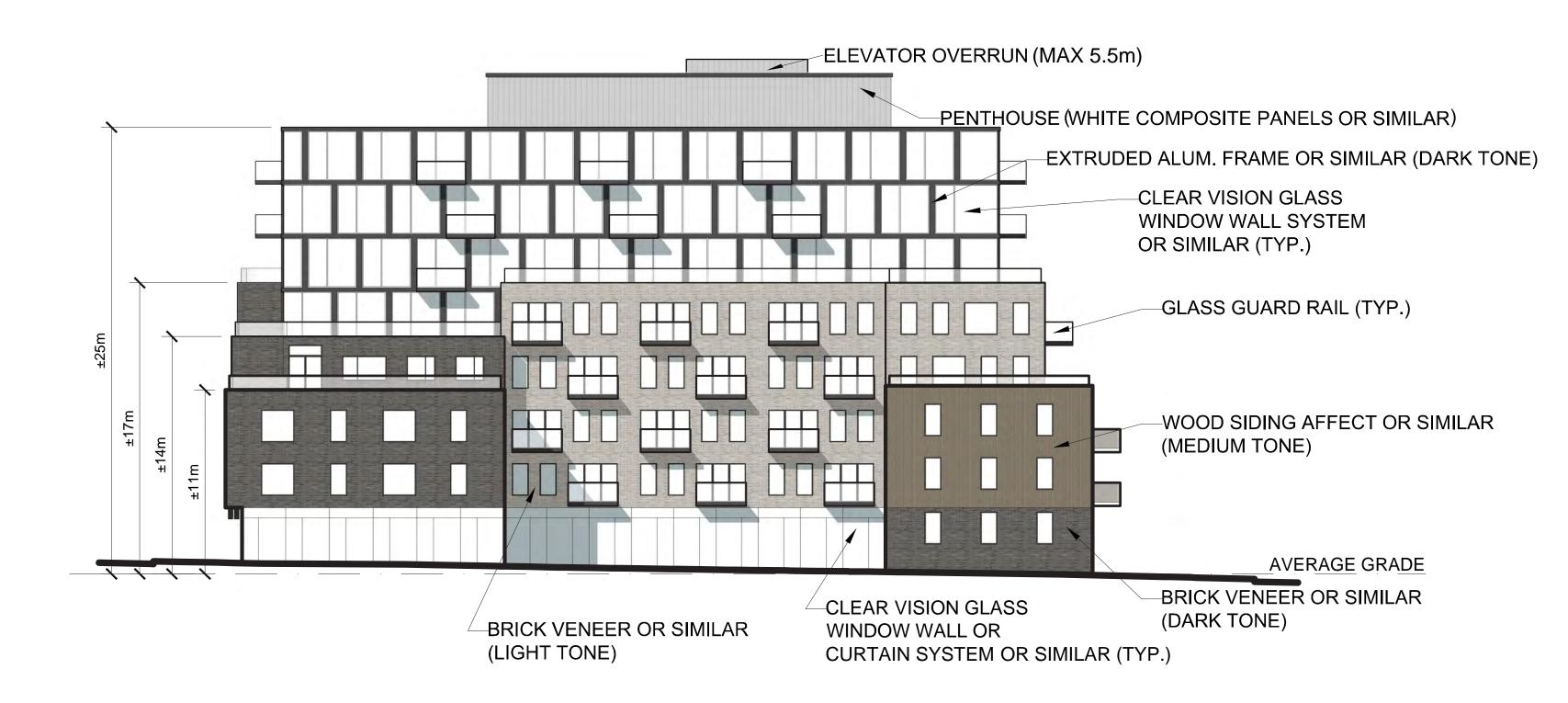
LOT COVERAGE 75% TOTAL UNITS 90

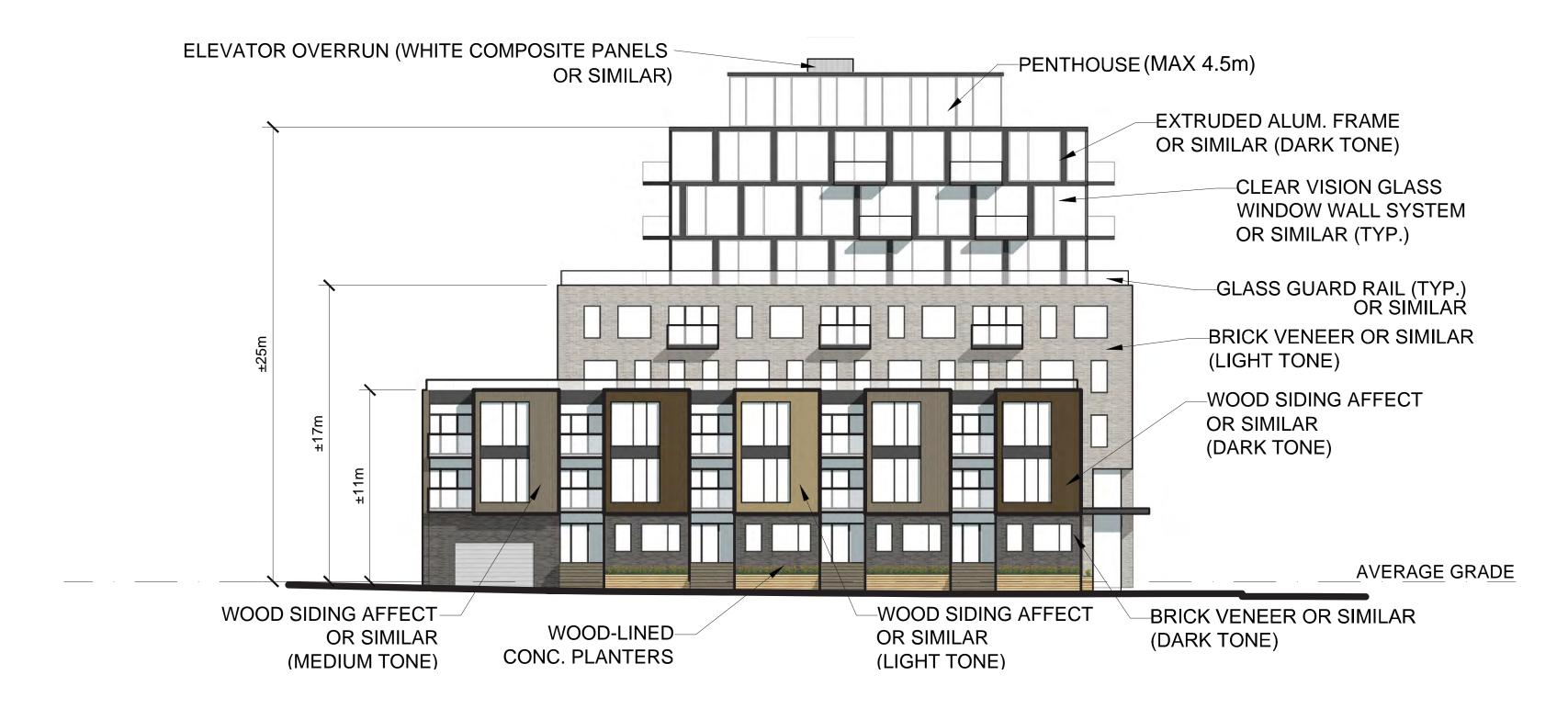
COMMERCIAL AREA 6,500 SF UNIT MIX MIN 30% family type

BELOW GR. PARKING 75 STALLS IN/OUT AMENITY SPACE: 2,200 SF











ROBIE + CUNARD

ROBIE STREET, HALIFAX, NS

PERSPECTIVE VIEWS
ROBIE / CUNARD CORNER

Project No.: Scale:

Date:

2015.01 NTS 19 Apr 2016







