LEVEL	1BR			2BR			TOTAL
	BASE	TOWER A	TOWER B	BASE	TOWER A	TOWER B	
200-400	15	-	_	41	_	-	56
500-1800		56	42		42	42	182
1900-2100		-	9		-	9	18
TOTALS:	15 (6%)	56 (22%)	51 (20%)	41 (16%)	42 (16%)	51 (20%)	256
DENSITY							
1 BR UNITS	122 x 2 ppl			148	244		
2 BR UNITS	93 x 2.25 ppl		333	209			
TOTAL			481	481 453			
PROPERTY AREA				±42,850 SF			
LOT COVERAGE				±31,586 SF (74%)			
GROSS FLOOR AREA			±326,712 SF				
					7.	62	
INDOOR AMENITY SPACE AR	EA (LEVEI	_ 200):			±2,93	32 SF	
OUTDOOR AMENITY SPACE AREA (LEVEL 200):				±4,059 SF			
GROUND FLOOR COMMERCIAL RETAIL AREA:			±15,857 SF				

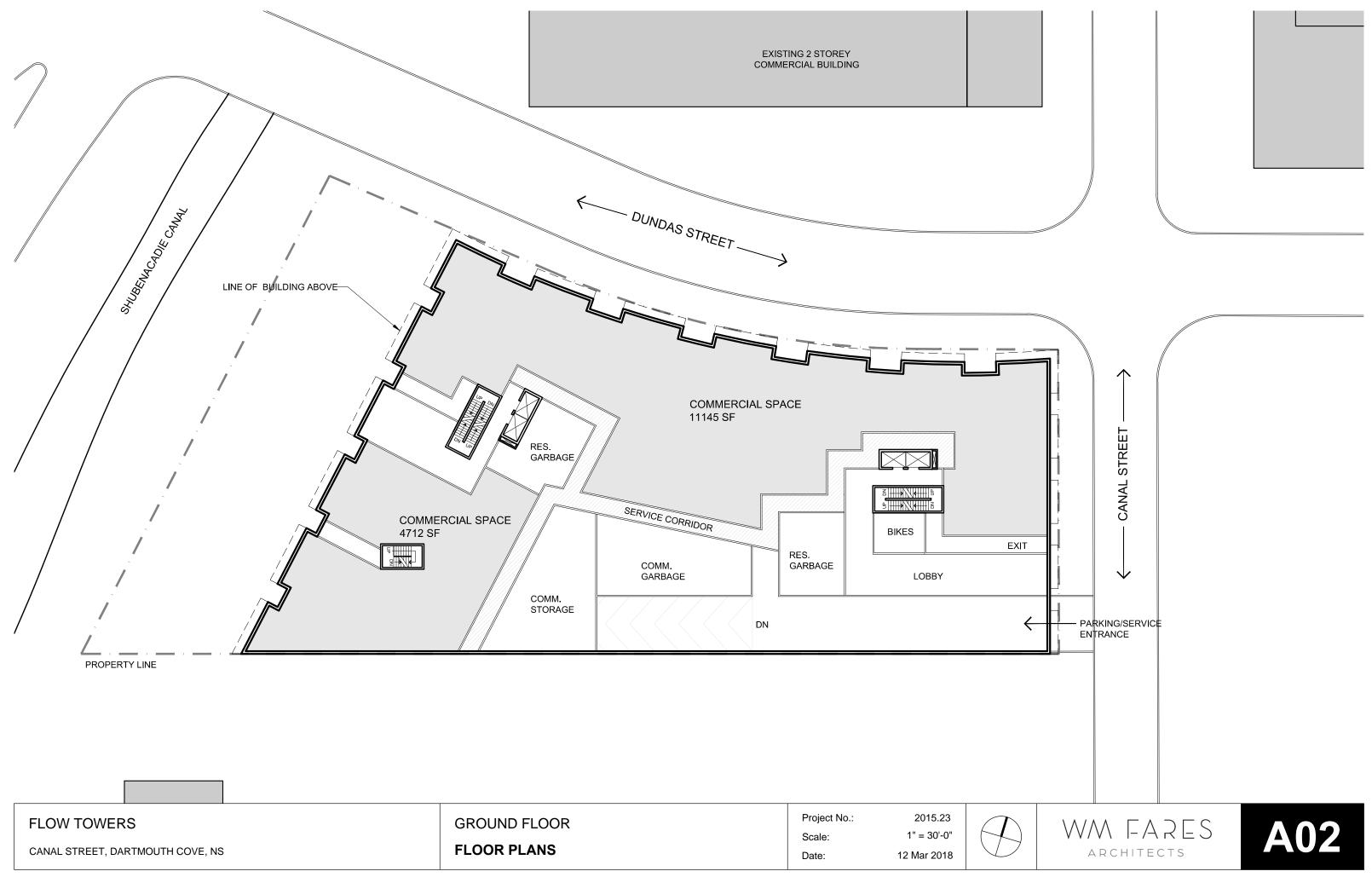
FLOW TOWERS		Project No.:	2015.23	
CANAL STREET, DARTMOUTH COVE, NS	DATA TABLE	Scale:		
		Date:	12 Mar 2018	



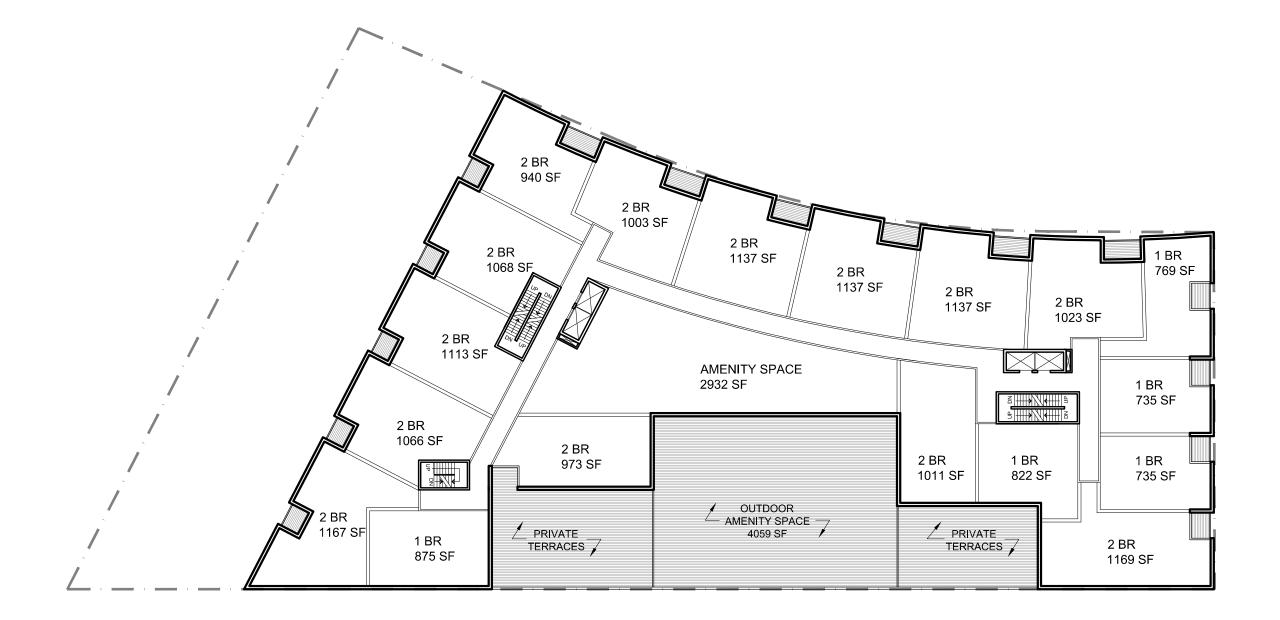




FLOW TOWERS		Project No.:	2015.23	\Box
		Scale:	1" = 30'-0"	
CANAL STREET, DARTMOUTH COVE, NS	SITE/SETBACK PLAN	Date:	12 Mar 2018	



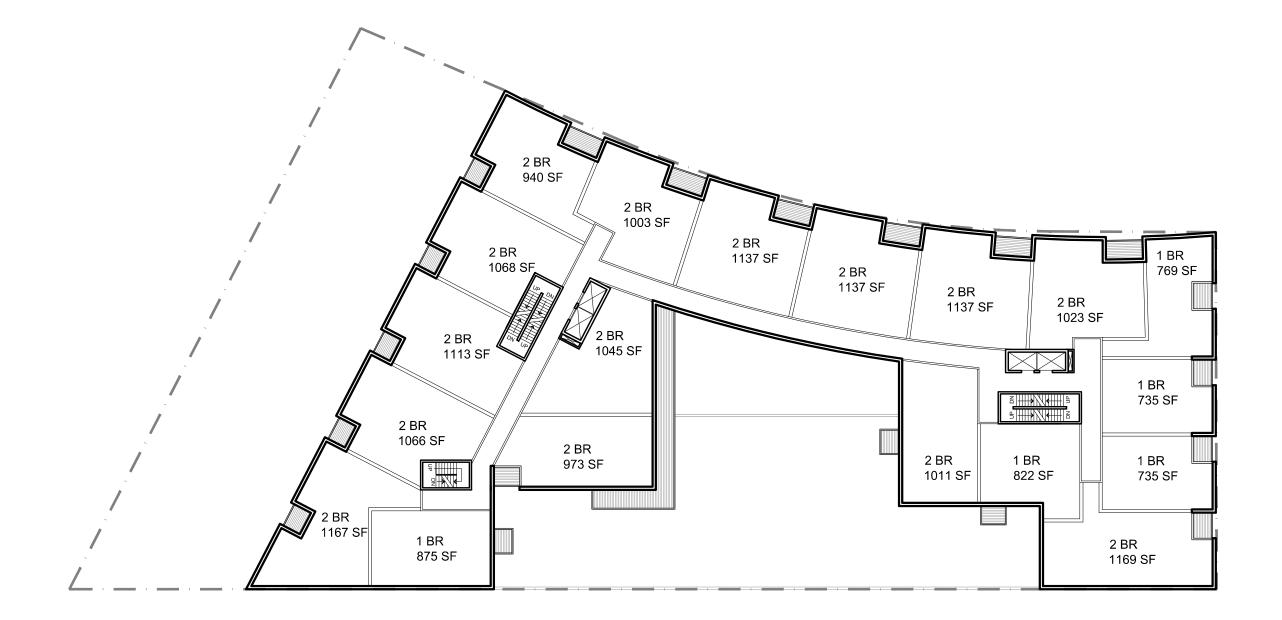
FLOW TOWERS	GROUND FLOOR	Project No.: Scale:	2015.23 1" = 30'-0"	
CANAL STREET, DARTMOUTH COVE, NS	FLOOR PLANS	Date:	12 Mar 2018	



FLOW TOWERS	LEVEL 200	Project No.:	2015.23 1" = 30'-0"	
CANAL STREET, DARTMOUTH COVE, NS	FLOOR PLANS	Scale: Date:	12 Mar 2018	



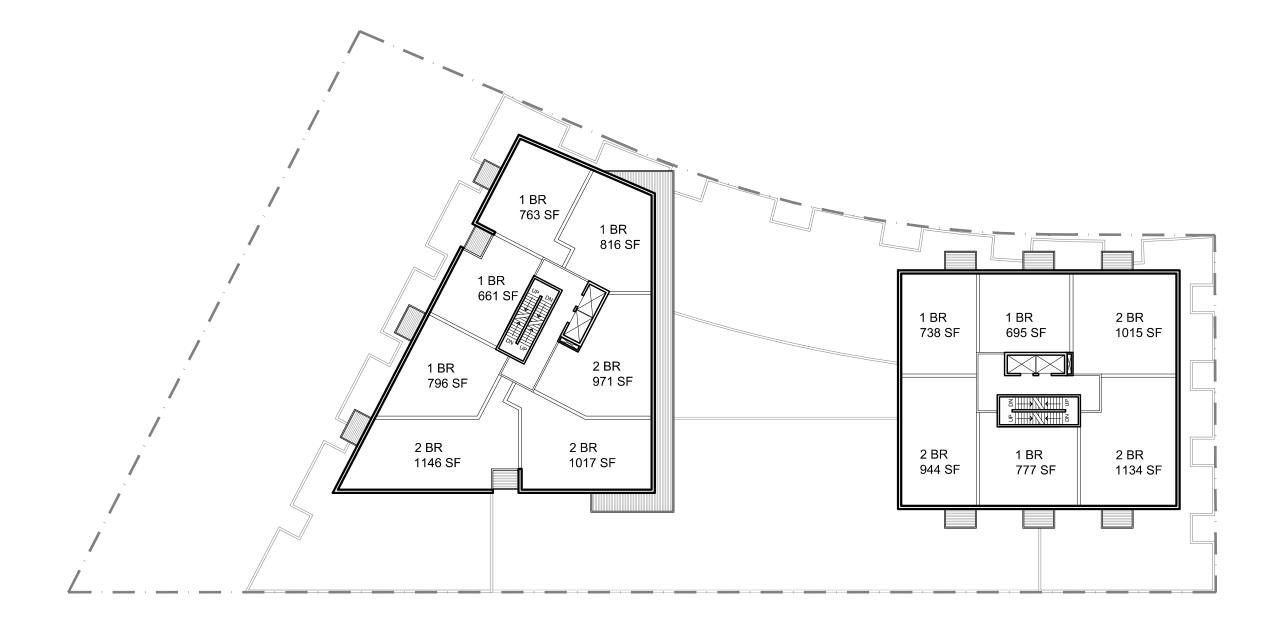




FLOW TOWERS CANAL STREET, DARTMOUTH COVE, NS	LEVEL 300-400 FLOOR PLANS	Project No.: Scale: Date:	2015.23 1" = 30'-0" 12 Mar 2018	







FLOW TOWERS CANAL STREET, DARTMOUTH COVE, NS	TYPICAL TOWERS FLOOR PLANS	Project No.: Scale: Date:	2015.23 1" = 30'-0" 12 Mar 2018	
---	-------------------------------	---------------------------------	---------------------------------------	--



