




UPLAND


Peninsula South Complete Streets

Transportation Standing Committee Dec. 12, 2019





Integrated Mobility Plan (IMP)



b) Halifax will help to enable year-round bicycling in the "all ages and abilities" bicycle network. This would require additional resources and would be subject to the budgeting process and Council approval.

Action 72: Deliver the Regional Centre all ages and abilities bicycle network by 2022 (see **Figure 17**).

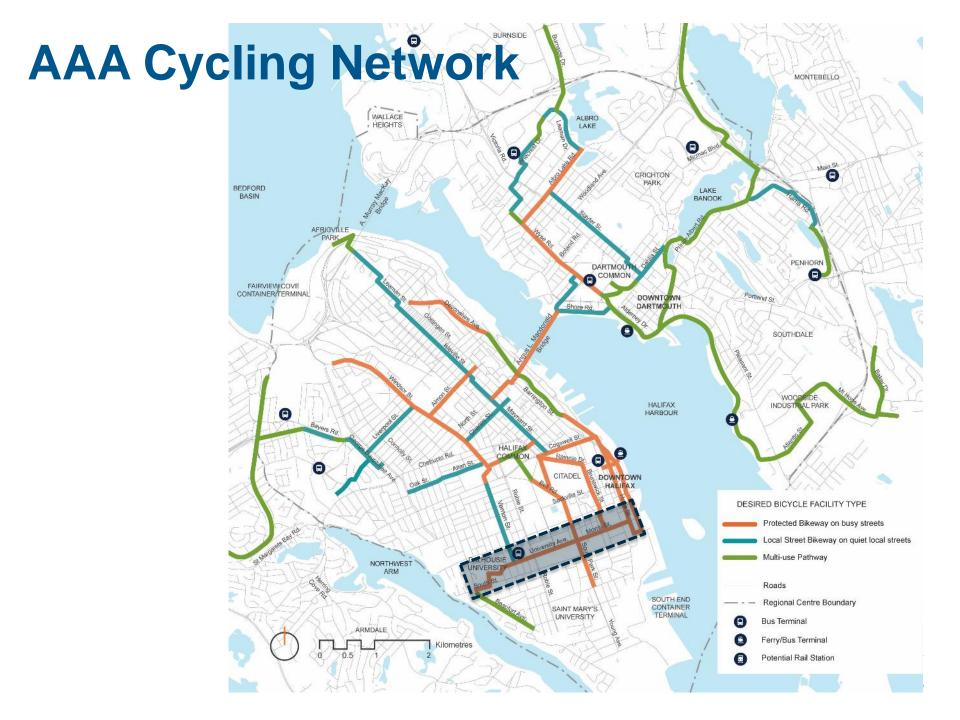


Integrated Mobility Plan (IMP)

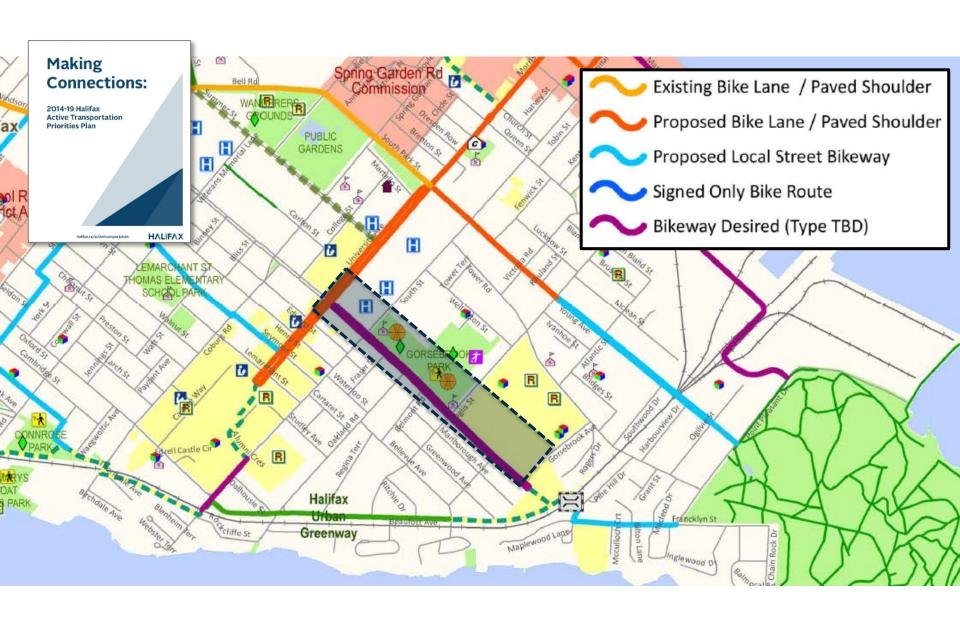




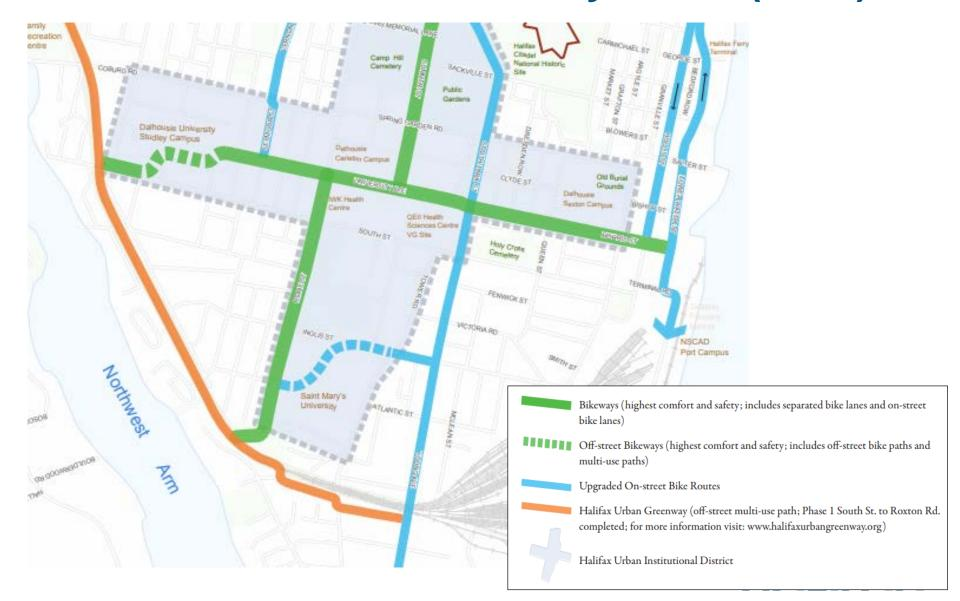




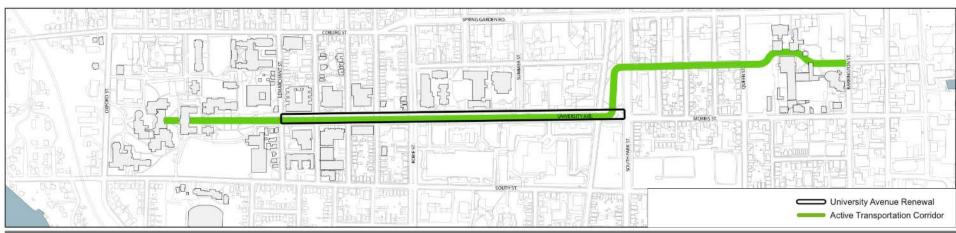
Active Transportation Priorities Plan (2014)



Institutional District Bikeways Plan (2012)



Dalhousie University: University Avenue Renewal Plan (2010)



KEY PLAN COMPONENTS



University Ave Protected Bike Lanes Pilot Project

- Dalhousie-led 2-year pilot project
- Implemented Sept. 2016
- HRM assumed responsibility in Dec. 2018
- Monitoring Committee



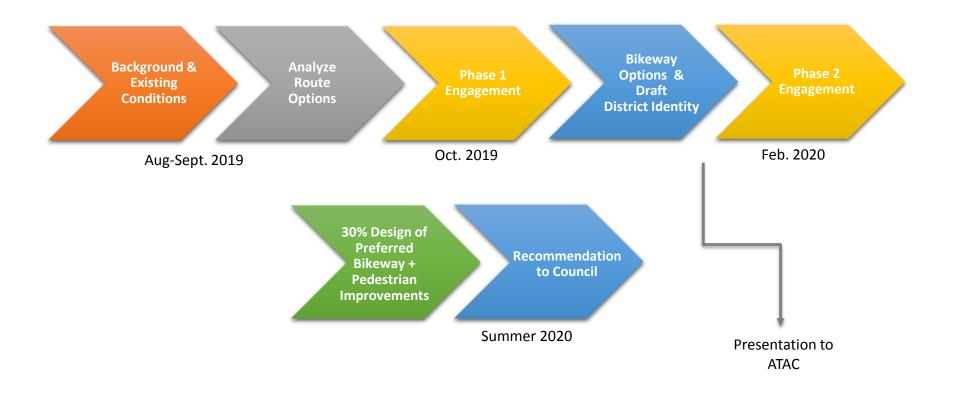


Project Objectives

- Engage the public and stakeholders
- Apply Complete Streets approach as per IMP
 - Improve conditions for people walking, cycling and taking transit
- Complete a functional plan for AAA bikeway connections;
 - Halifax Urban Greenway to approved AAA bikeways on Hollis Street & Lower Water Street
 - University Avenue to Saint Mary's campus
 - Connect to institutions along the corridors
- Develop a District Identity for University Avenue



Project Process





Study Area



University Avenue



Key Considerations:

- Sidewalk Improvements
- Dedicated Bikeway
- Improved Transit Stops
- Loading/Parking Accommodation
- Hospital Access
- Intersection Treatments
- District Identity



University Avenue







Morris Street



Key Considerations:

- Sidewalk Improvements
- Dedicated Bikeway
- Improved Transit Stops
- Loading/Parking Accommodation
- Intersection Treatments



Robie Street

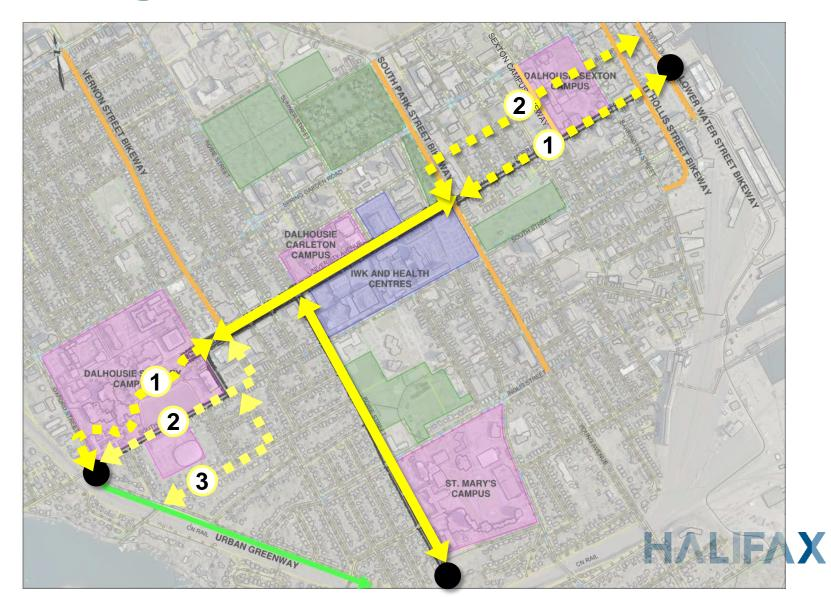


Key Considerations:

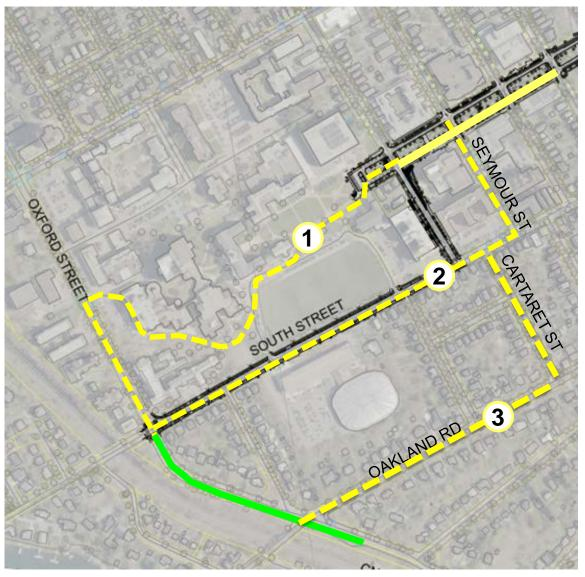
- Sidewalk Improvements
- Dedicated Bikeway
- Future Transit Priority
- Hospital Access
- Parking Accommodation
- Intersection Treatments



Making Connections

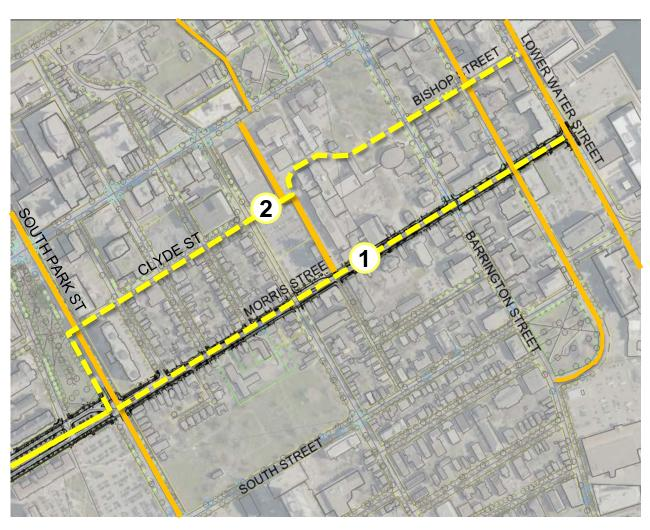


West Connection



- On-Campus Pathway
 Oxford St
 Greenway Extension
- Seymour Bikeway
 South Street
 Multi-use Pathway
- Cartaret St and
 Oakland Rd
 Local Street Bikeways

East Connection



- Morris Street
 Bikeway Type TBD
- Clyde Street and
 Bishop Street
 Local Street Bikeways
 Connection to
 South Park Protected
 Bike Lanes

Phase 1 Engagement Highlights

- October November 2019
- 2 public workshops
- 5 pop-up events
- Shape Your City survey & interactive map
- Advisory Committee
- Stakeholder meetings
- What We Heard Report will be posted to SYC

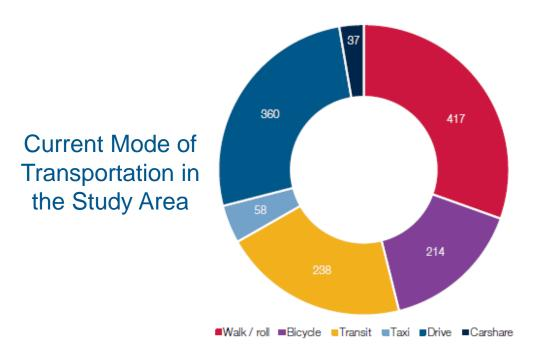




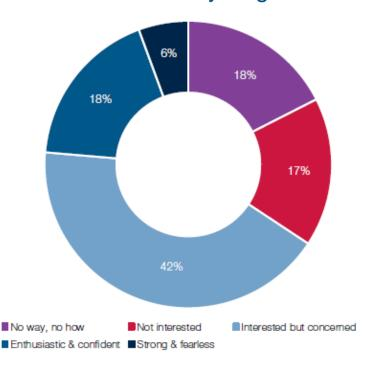
Phase 1 Engagement Highlights

Shape Your City survey & map

- 502 survey responses
- 206 comments on the map



Current Level of Comfort Cycling



Phase 1 Engagement Highlights

2 x Public Workshops

- Future Experience Themes
 - Conflicts among users
 - Impacts to on-street parking
 - Safety and accessibility
 - Parks, Trees & Placemaking
 - Neighbourhood Integrity
 - Maintenance
 - Creative Streets
 - East & West cycling connections



Thank You