HALIFAX

Dutch Village Road Complete Streets











December 16, 2019

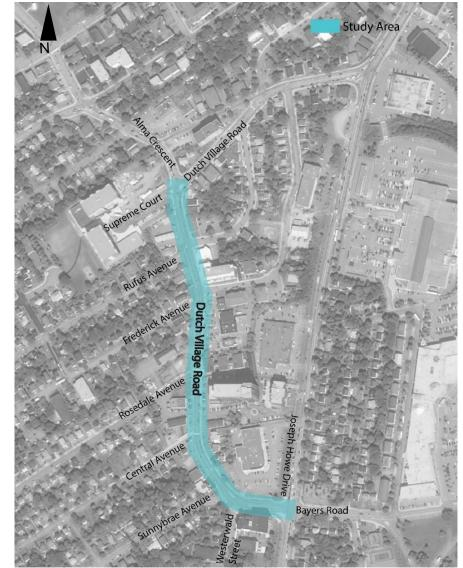


Dutch Village Road: Background

~700m section connecting Joseph Howe
Drive & Alma Crescent

 Includes the Bayers Road / Joseph Howe Drive & Alma Crescent / Supreme Court intersections







Functional Planning











- Confirms vision of the corridor's function as a street and a place
- Understand and justify potential trade-offs
- Engagement with stakeholders early on in the process



Dutch Village Road: Policy Direction












- IMP action A69 identifies DVR as a Priority Sidewalk Connection
- Active Transportation Priorities Plan identifies Dutch Village Road as a Candidate Bicycle Route
- Increased residential intensification enabled by recent MPS and LUB amendments



Existing Conditions

- Daily traffic > 16,000 vpd
- West side:
 - No sidewalk
 - Uncontrolled access
- Bus stops are inaccessible









- Street parking
 - o Perpendicular
 - Encroaches on ROW
- 56 collisions over 3 years





Proposed Changes











- Sidewalk & curb on both sides
- Raised protected bicycle lane on both sides of the street
- Tactile separation between bike lane and sidewalk
- Potential space for amenities
- Improved access management by eliminating nose-in parking
- 30 on-street parallel parking spaces





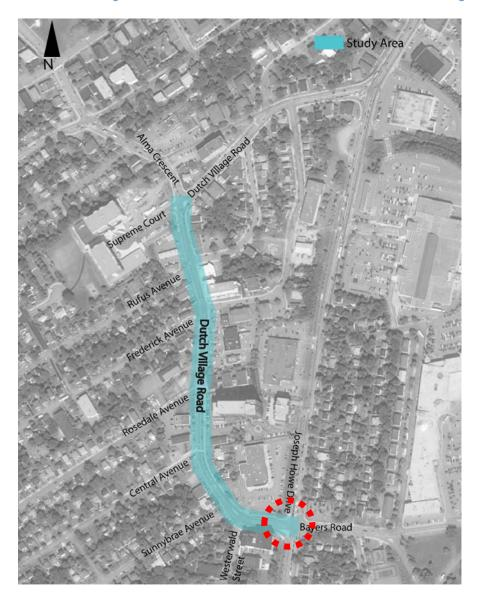


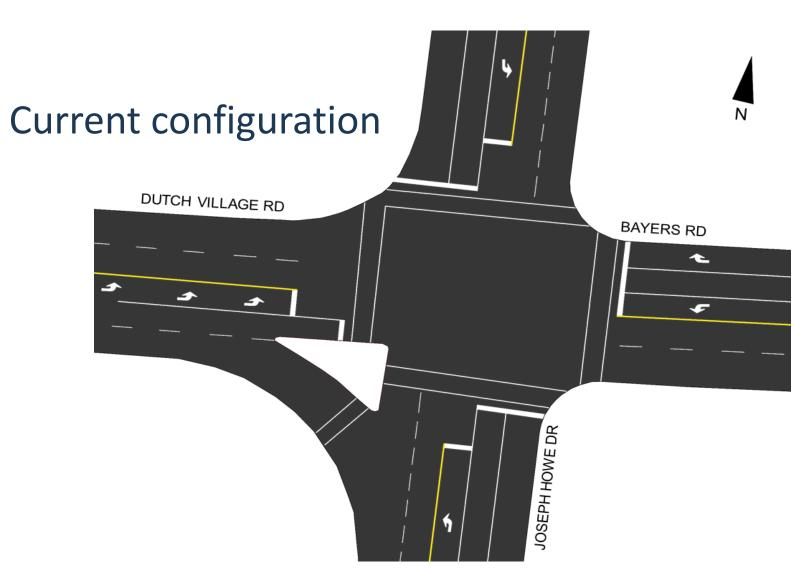














Alma Cres / Supreme Court Intersection 🖨 🖨 🏂 🚳 🚨

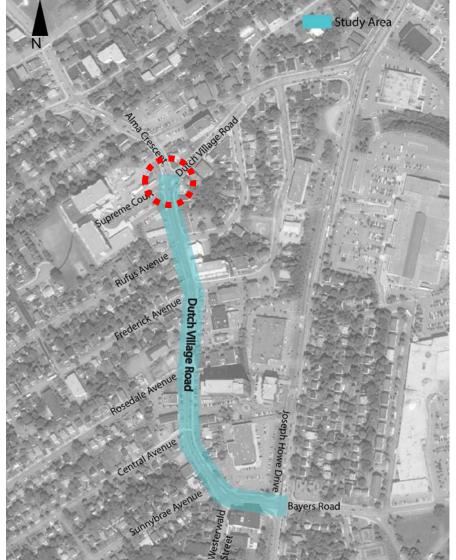




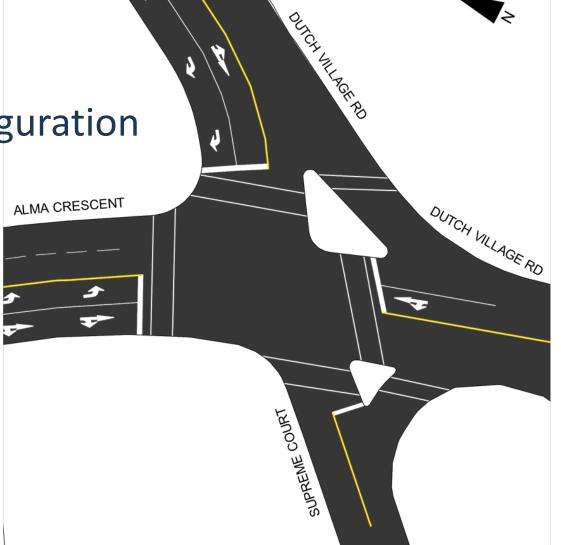
























- Recommendation Report to TSC/ Council
- Property acquisition processes underway
- Detailed design in 2020/2021
- Construction in 2021/2022 (tentative)