

P.O. Box 1749 Halifax, Nova Scotia B3J 3A5 Canada

> Item No. 9.1.2 Halifax Regional Council May 26, 2020

TO: Mayor Savage and Members of Halifax Regional Council

SUBMITTED BY: Original Signed by

Jacques Dubé, Chief Administrative Officer

**DATE:** April 20, 2020

SUBJECT: Case CA0129: Proposed Amendments to Administrative Order 29,

Respecting HRM Civic Addressing Policies – Street Naming and Renaming

from January 1, 2020 - March 31, 2020

#### **ORIGIN**

Street naming and renaming requests submitted through new subdivision applications and development permits from January 1, 2020– March 31, 2020.

#### **LEGISLATIVE AUTHORITY**

Halifax Regional Municipality Charter, s.323 "The Council may... (c): by policy, name or rename any street or private road;"

By-law C-300, Respecting Civic Addressing

Administrative Order #29, Respecting HRM Civic Addressing Policies

#### **RECOMMENDATION**

It is recommended that Halifax Regional Council adopt the proposed amendments to Administrative Order 29 Respecting Civic Addressing Policies as set out in Attachment A of this report in order to approve:

- 1. the naming of six new private lanes as identified in Attachment A and Maps 1, 2, 3, 4, 5 and 6;
- 2. the retiring of the private lane name, Dogwood Dr, Cow Bay, as identified in Attachment A and Map 7; and
- the renaming of a portion of Symonds Road, Bedford to Science Park Drive, Bedford, as identified in Attachment A and Map 9.

#### **BACKGROUND**

The Halifax Regional Municipality Charter allows Regional Council to name and rename any street or private lane by policy. In accordance with the HRM Charter, Council has adopted Administrative Order 29, Respecting HRM Civic Addressing Policies and By-law C-300, Respecting Civic Addressing. Regional Council officially approves all new street names for public streets and private lanes.

#### Civic Addressing Policy and By-Law

The Civic Addressing By-Law (C-300) requires that all names must be approved in accordance with the Civic Addressing Policy. Schedule A of the Policy contains the guidelines that must be followed for all new street or lane names (see Attachment B). Names are required for those streets or lanes which are submitted through:

- a) the subdivision process for new public street and new private lane and;
- b) the application process for existing un-named private lanes.

The Civic Addressing By-law defines a private lane as any street, road or travel way which serves three or more structures or facilities and is not owned by Halifax Regional Municipality or the Province of Nova Scotia. Therefore, all private lanes providing access to three or more structures or facilities must be named.

#### **DISCUSSION**

The following list of street names have been reviewed in keeping with HRM's Civic Addressing Policies and By-law and staff advises that all the proposed names are consistent with the Policies and By-law. Attachment C provides a more detailed discussion on each recommendation, including an evaluation of the names in relation to the Policies and By-law. Therefore, it is recommended that Regional Council approve all names, as contained in Attachment A.

#### **Proposed Street Namings/Retiring**

#### 1. Private Lane Naming

Proposed Name	Community	Origin	Мар	Rationale For Naming
Bloom Lane	Bedford	Development Permit	1	Lane services at least 3 structures or facilities
Coral Heights	Queensland	Development Permit	2	Lane services at least 3 structures or facilities
Friendship Lane	Porters Lake	Development Permit	3	Lane services at least 3 structures or facilities
Mineswood Lane	East Chezzetcook	Subdivision #22844	4	Lane services at least 3 structures or facilities
Mitch Lane	Fall River	Subdivision #22461	5	Lane services at least 3 structures or facilities
Ramona Court	Dartmouth	Development Permit	6	Lane services at least 3 structures or facilities

#### 2.Private Lane Retiring

<b>Proposed Name</b>	Community	Origin	Мар	Admin Order Criteria
Dogwood Drive	Cow Bay	Currently no addresses assigned to the lane name	7	Lanes must service at least 3 structures or facilities

#### 3, Public Street Renaming

Proposed Name	Community	Current Name	Мар	Admin Order Criteria
Science Park Drive	Bedford	Symonds Road (portion of)	8&9	No street name shall be continued through a right angle turn.

#### **FINANCIAL IMPLICATIONS**

The costs associated with the Administration of the HRM's Civic Addressing By-law and Administrative Order can be accommodated within the 2020-2021 operating budget for C420 Land Development and Subdivision.

#### **RISK CONSIDERATION**

There are no significant risks associated with the recommendations contained within this report.

#### **COMMUNITY ENGAGEMENT**

The community engagement process is consistent with the intent of the HRM Community Engagement Strategy. The level of community engagement was notification and/or consultation with affected property owners in accordance with the HRM Civic Addressing By-law [Section 4(2)]. As per the standard consultation process all relevant property owners were notified and/or consulted.

#### **ENVIRONMENTAL IMPLICATIONS**

No environmental implications were identified.

#### **ALTERNATIVES**

Regional Council may choose not to approve some or all the street namings and retiring as contained in Attachment A. This alternative is not recommended as these street names meet the street naming criteria set out in HRM's Civic Addressing Policies (Administrative Order 29).

#### **ATTACHMENTS**

Map 1:

iviap i.	Bloom Eane, Boarda
Map 2:	Coral Heights, Queensland
Map 3:	Friendship Lane, Porters Lake
Map 4:	Mineswood Lane, East Chezzetcook
Map 5:	Mitch Lane, Fall River
Map 6:	Ramona Court, Dartmouth
Map 7:	Dogwood Drive, Cow Bay
Map 8:	Symonds Road/Science Park Drive, Bedford Current Alignment
Map 9:	Symonds Road/Science Park Drive, Bedford Proposed Alignment

Attachment A: Amending Administrative Order #29

Bloom Lane, Bedford

Attachment B: Administrative Order #29 Schedule A - Street Naming Guidelines

Attachment C: Project Details of Proposed Naming

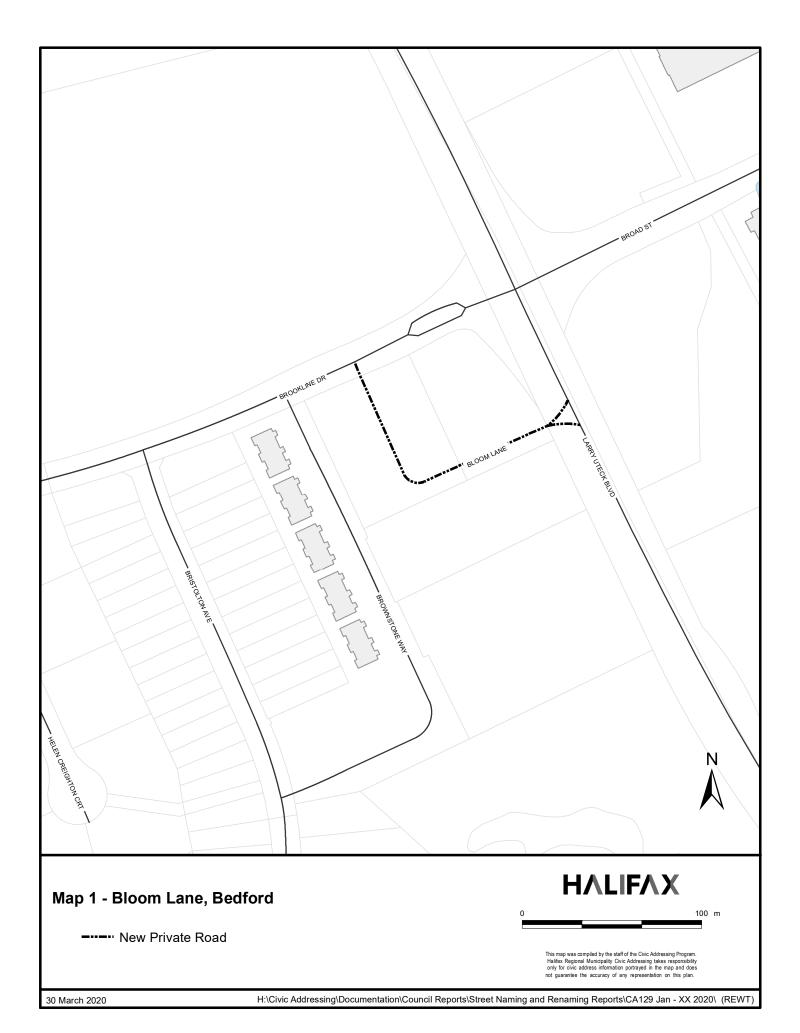
A copy of this report can be obtained online at <a href="halifax.ca">halifax.ca</a> or by contacting the Office of the Municipal Clerk at 902.490.4210.

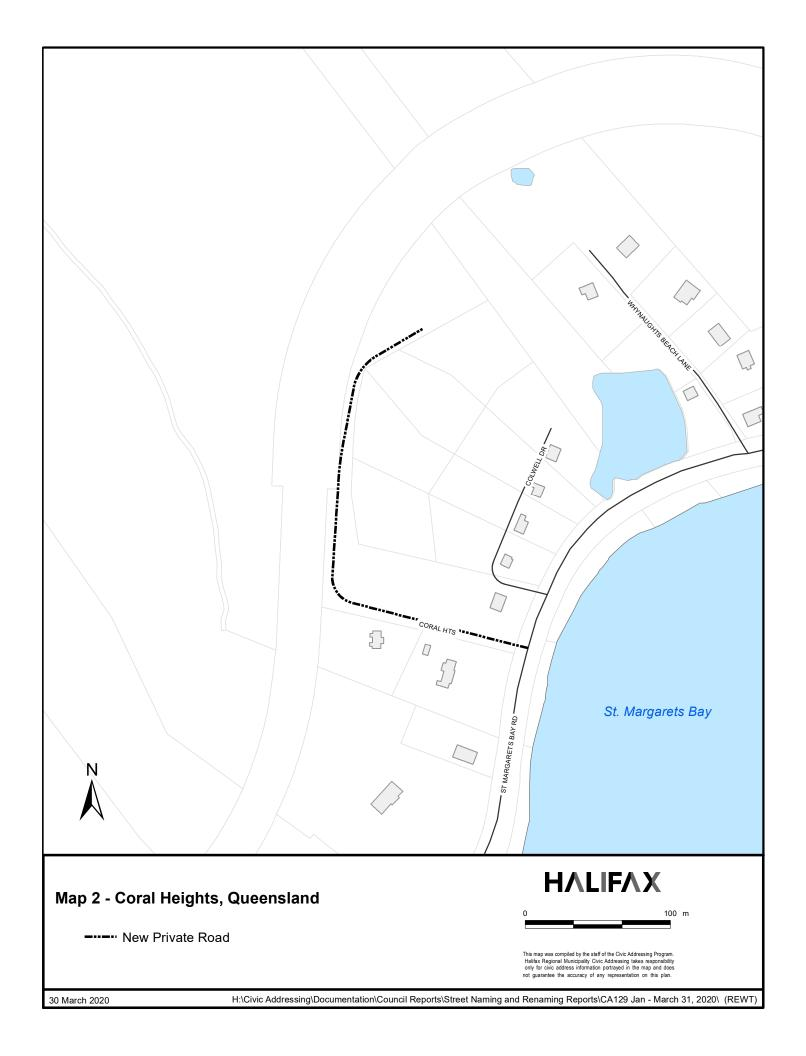
Report Prepared by: Gayle MacLean, Civic Addressing Coordinator 902.490.4105

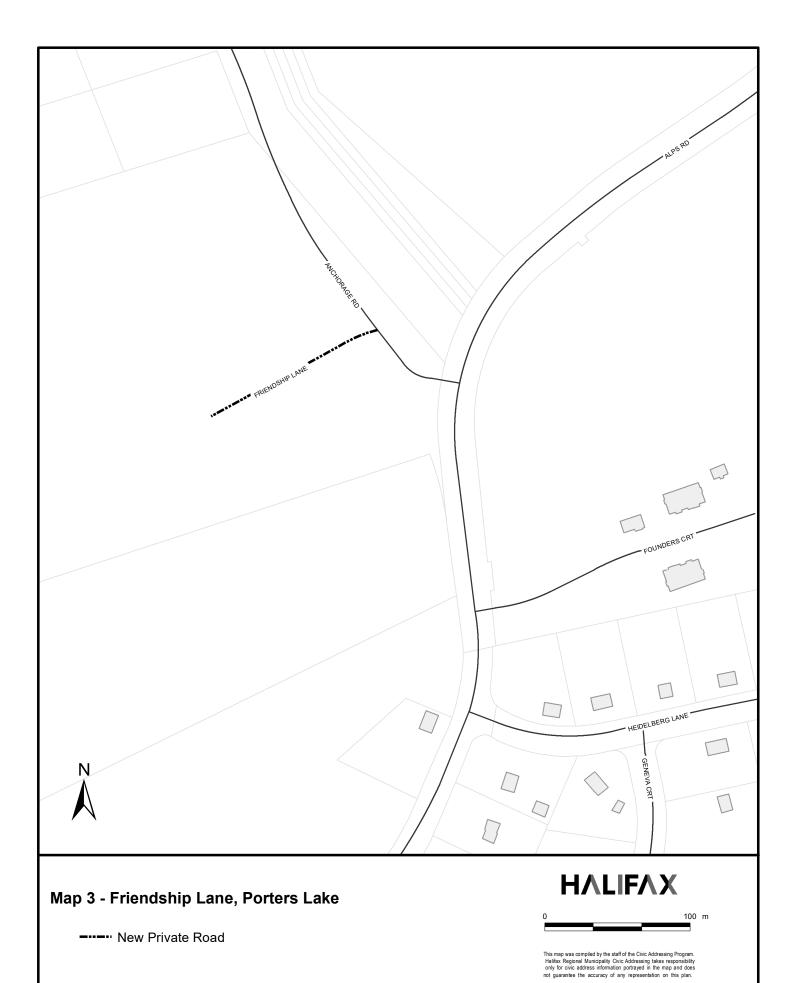
Report Approved by: Steven Higgins, Manager Current Planning 902.490.4382

Financial Approval: Jane Fraser, Director of Finance, Asset Management and ICT 902.490.4630

Report Approved by: Kelly Denty, Director Planning and Development 902.490.4800





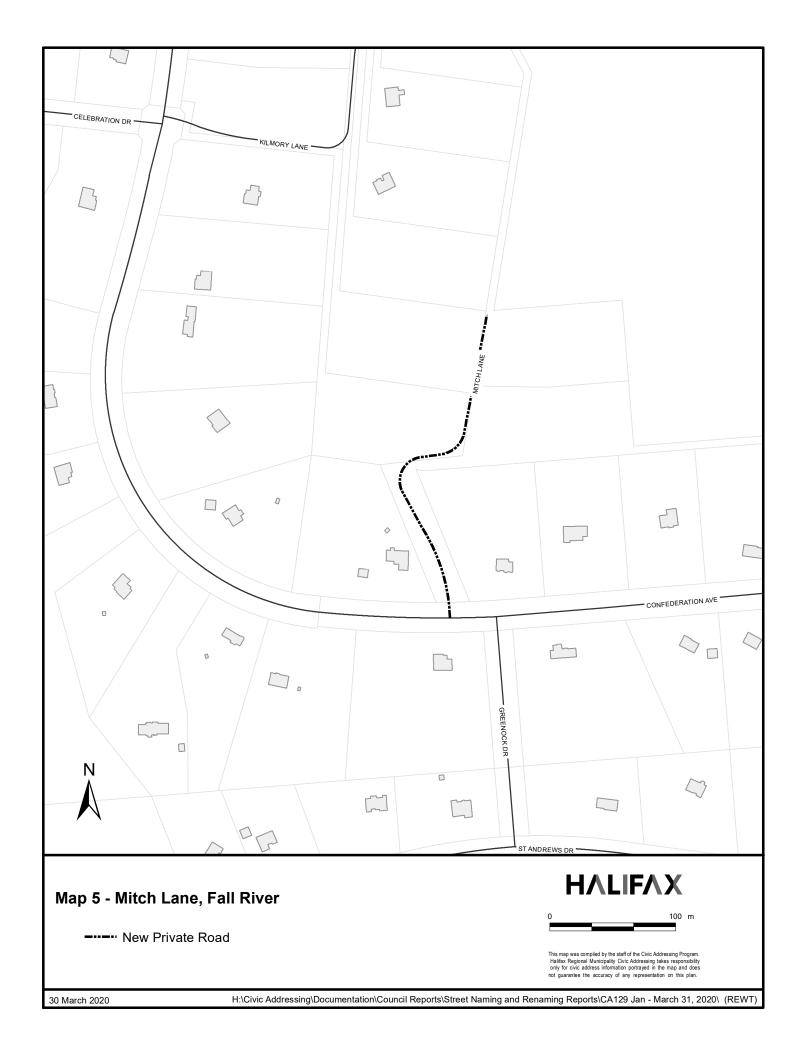


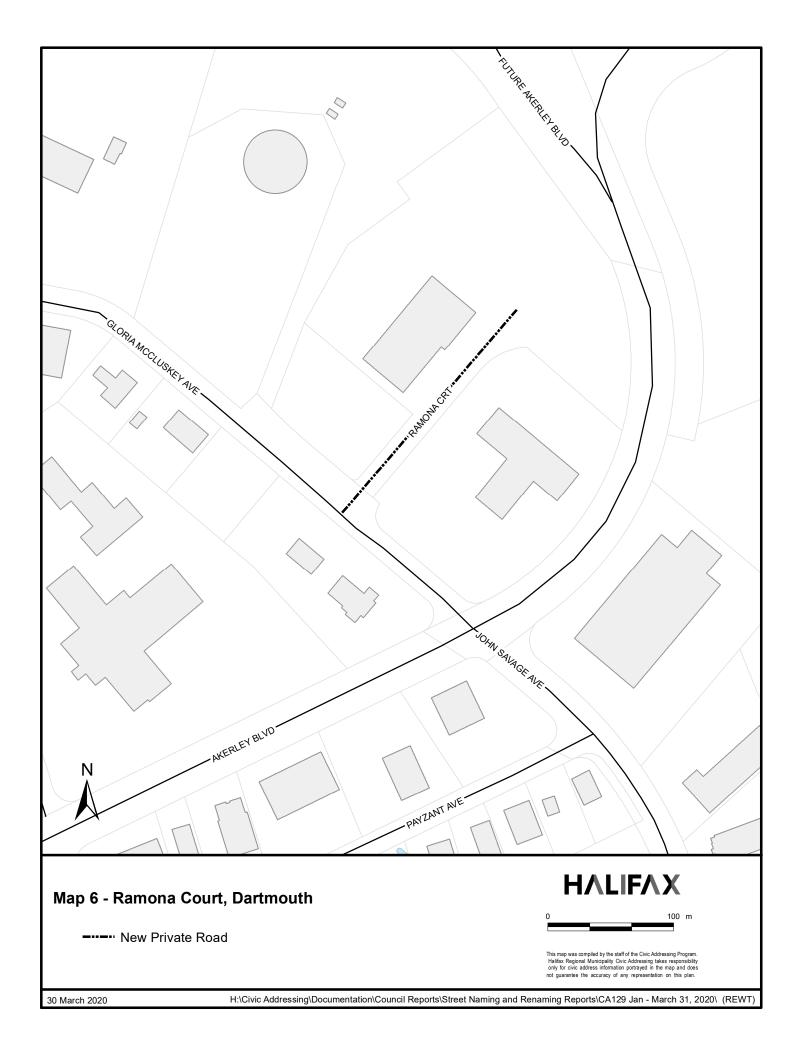


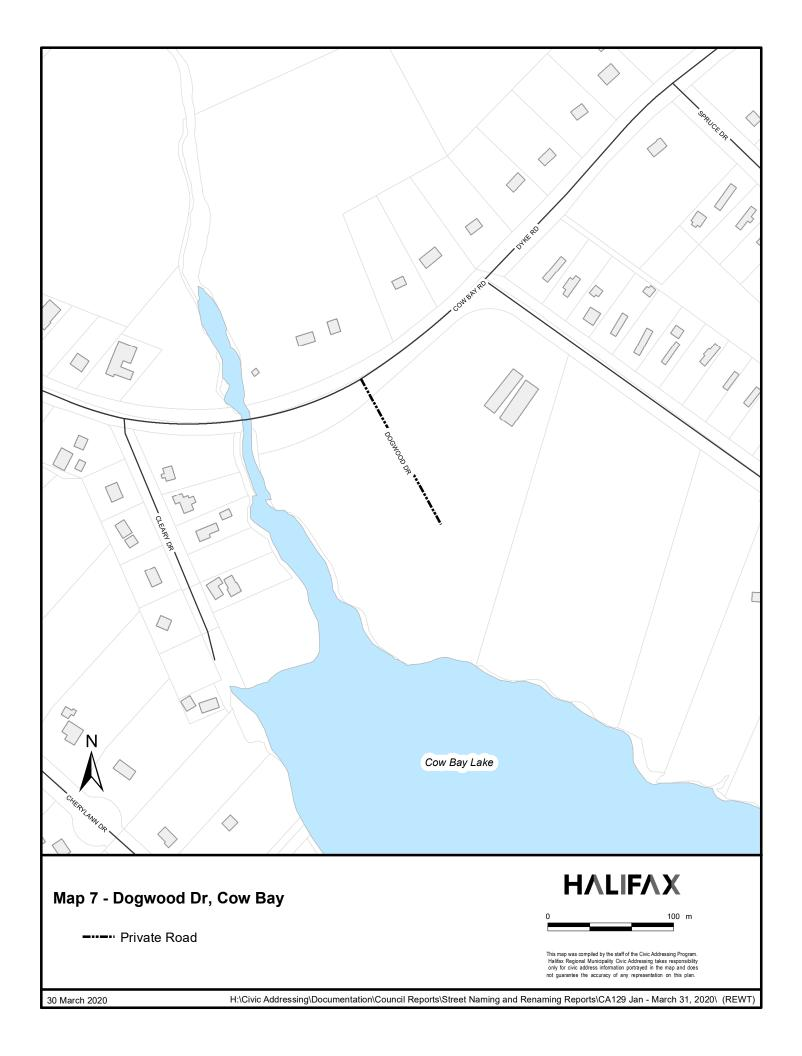
Map 4 - Mineswood Lane, East Chezzetcook

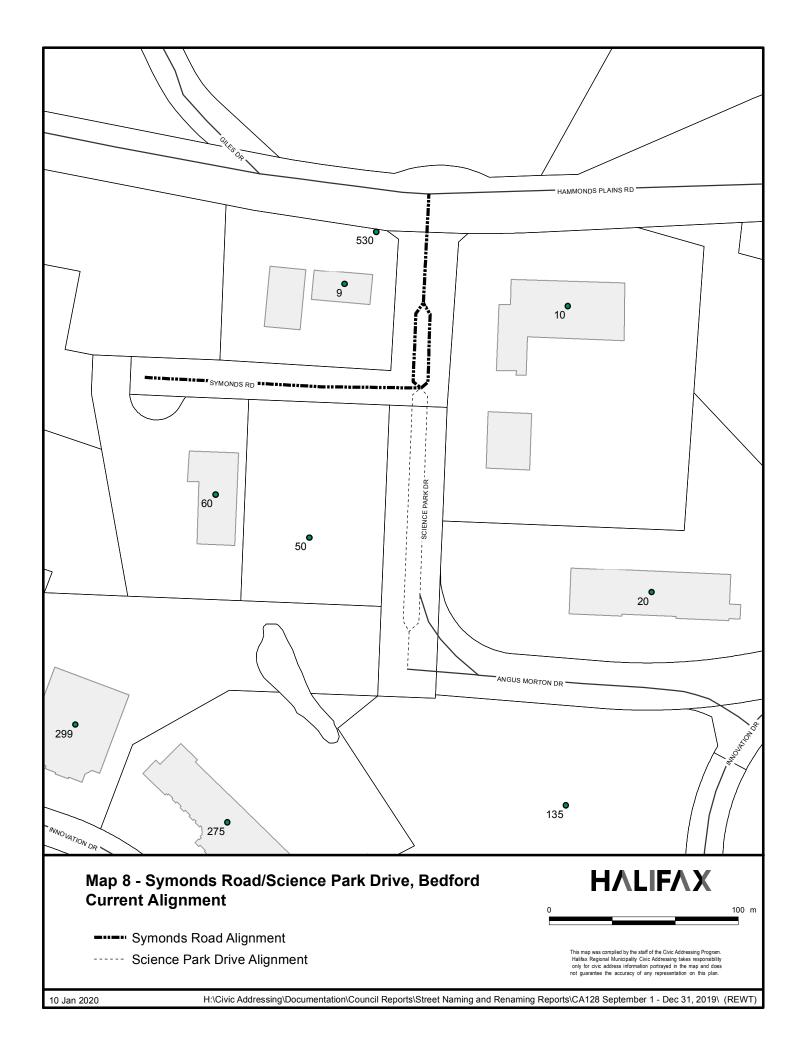


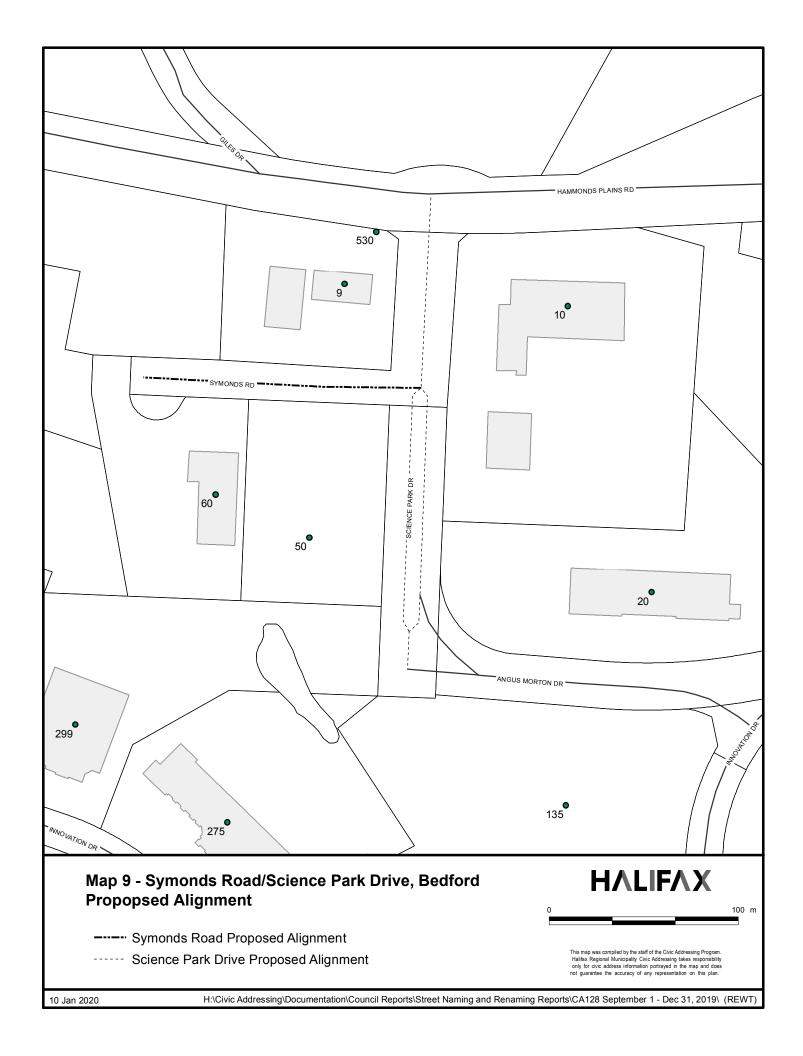
This map was compiled by the staff of the Civic Addressing Program. Halifax Regional Municipality Chic Addressing takes responsibility only for civic address information portrayed in the map and does not guarantee the accuracy of any representation on this plan.











#### Attachment A:

(Amending Administrative Order #29)

# HALIFAX REGIONAL MUNICIPALITY ADMINISTRATIVE ORDER 29 RESPECTING HRM CIVIC ADDRESSING POLICIES

**BE IT RESOLVED** that Administrative Order 29, Respecting HRM Civic Addressing Policies, is further amended as follows:

BLOOM	LANE	BEDFORD	Date of Council Approval
<ol><li>Schedule C is furt and before the row starti</li></ol>		dding the following row afte	er the row starting "Coppermoon"
CORAL	HEIGHTS	QUEENSLAND	Date of Council Approval
3. Schedule C is furt before the row starting "l		dding the following row afte	er the row starting "Fresnel" and
FRIENDSHIP	LANE	PORTERS LAKE	Date of Council Approval
4. Schedule C is furt the row starting "Mistywa		dding the following row afte	er the row starting "Milts" and before
MINESWOOD	LANE	EAST CHEZZETCOOK	Date of Council Approval
5. Schedule C is furt before the row starting "l		dding the following row afte	er the row starting "Mistywater" and
MITCH	LANE	FALL RIVER	Date of Council Approval
6. Schedule C is furt perfore the row starting "l		dding the following row afte	er the row starting "Rambling" and
RAMONA	COURT	DARTMOUTH	Date of Council Approval
7. Schedule D is am perfore the row starting "s		ne following row after the ro	ow starting "Scanlan Point Rd" and
SCIENCE PARK DR	BEDFORD	(PORTION OF) SYMONDS ROAD	Date of Council Approval
		ne following row after the ro	w starting "Bright Place" and before
DOGWOOD DRIVE	COW BA	<b>/ /</b>	Date of Council Approval

## Schedule A Street Naming Guidelines

## **General Principles**

<u>Uniqueness</u> - there should be no duplication of names.

<u>Distinctiveness</u> - names that sound very similar should be avoided in order to avoid diction problems when people are making emergency calls under stress <u>Continuity</u> - a road running in one direction should have one name only and should have

the same name throughout its entire length.

#### **Guidelines**

#### **Street Name Characteristics**

- A1. No name shall be duplicated including similar names that are differentiated by street type.
- A2. No name shall sound like an existing name.
- A3. No name shall contain numbers, special characters, decimals, hyphens, apostrophes, periods, or punctuation of any kind.
- A4. No double barreled names shall be permitted except for HRM place names listed in the Nova Scotia Gazetteer or approved heritage names.
- A5. No streets names shall incorporate product, trademark or copyright names.
- A6. No name of more than 10 characters in length shall be permitted where the street type is more than 2 characters in length and no name of more than 11 characters in length shall be permitted where the street type is 2 characters in length except for HRM place names listed in the Nova Scotia Gazetteer or approved heritage names.

# **Street Type Definitions (new streets only)**

## A7. An appropriate street type shall be used as follows:

Street Type	Use Guideline currently under review	Primary Abbreviation (Database Application)	Secondary Abbreviation (Signage Application)	Notes
Avenue		AVE	AVE	
Boulevard		BLVD	BLVD	
Brae		BRAE	BR	No longer accepted
Circle		CIRC	CIR	
Close		CLOSE	CL	
Connector		CONN	CN	No longer accepted
Court		CRT	СТ	
Crescent		CRES	CR	
Crest		CREST	CRST	No longer accepted
Cross		CROSS	CRS	No longer accepted
Diversion		DIVRSN	DIV	No longer accepted
Drive		DR	DR	
East		EAST		No longer accepted
Extension		EXTN	EXT	No longer accepted
Gate		GATE	GT	
Gateway		GTWY	GWY	No longer accepted
Green		GREEN	GRN	
Grove		GROVE	GRV	
Hall		HALL	HL	No longer accepted
Heights		HTS	HTS	
Highway		HWY	HWY	
Hill		HILL	HL	
Street Type	Use Guideline currently under review	Primary Abbreviation (Database Application)	Secondary Abbreviation (Signage Application)	Notes

Landing	LNDG	LDG	
Lane	LANE	LN	
Loop	LOOP	LP	
Park	PARK	PK	
Parkway	PKY	PKY	
Path	РАТН	РТН	
Place	PLACE	PL	
Ramp	RAMP	RMP	
Ridge	RIDGE	RG	
Road	RD	RD	
Route	RTE	RTE	
Row	ROW	ROW	
Run	RUN	RUN	
Siding	SI	SI	No longer accepted
Square	SQR	SQ	No longer accepted
Street	ST	ST	
Terrace	TERR	TR	
Trail	TRL	TL	
Turn	TURN	TRN	No longer accepted
Walk	WALK	WK	
Water Access	WA		
Way	WAY	WAY	
West	WEST		No longer accepted
Woods	WOODS	WDS	No longer accepted

Italics indicates legacy street types that are no longer acceptable in HRM.

### **Street Network Considerations**

- A8. Continuous streets shall have one name throughout their entire length.
- A9. No street name shall be continued through a right angle turn.
- A10. A continuous street intersecting the same collector road more than twice shall be given a different name.

- A11. The same name shall not be used at both ends of a loop road if the middle portion of the road has not been taken over by the Municipality.
- A12. A cul-de-sac shall have a different street name from its cross road.

#### Water Access

A13. Where access to a property is by water only, the street name shall be deemed to be the name of the island or waterbody as listed in the Nova Scotia Gazetteer.

#### **Heritage Names**

- A14. The use of heritage names shall be encouraged.
- A15. All street names for the community of Bedford (Municipal District 21) shall conform with the former Town of Bedford Street Naming Policy (1987)<sup>1</sup>.

#### **Theme Names**

A16. Where street names in a neighbourhood are based on a specific theme, the name of all new street within the neighbourhood shall be consistent with the theme.

<sup>&</sup>lt;sup>1</sup> This policy is currently administered by the Development Officer for the Central Region

#### Attachment C: Project Details of Proposed Street Renaming and Naming

#### 1. Private Lane Namings:

#### a) Bloom Lane, Bedford, Private Lane Naming

Reason for This private lane was created through multiple Development Permits.

the naming: A map of the proposed Bloom Lane is included as Map 1.

<u>Civic Addressing</u> As per section 3(h) of the Civic Addressing By-law a private road means any street, road or travel way which serves three or more structures or facilities and

is not owned by HRM or the Province of Nova Scotia. There will now be more than three (3) structures accessed by this lane and in accordance with Policies, any lane providing access to three or more structures shall be named and the

structures addressed accordingly.

HRM Civic Addressing 
The Committee does not provide recommendations on private lane

ıblic Safety namings.

Public Safety Committee:

<u>Proposed Name:</u> Bloom Lane - This name was suggested by the property owner. This name

meets the street naming criteria laid out in the Policies.

Recommendation: In accordance with the By-law and Policies, Civic Addressing staff

recommends that the new lane way, as shown in Map 1, be named Bloom

Lane.

#### b) Coral Heights, Queensland, Private Lane Naming

Reason for This private lane was created through Development Permits. A map of

The naming: the proposed Coral Heights is included as Map 2.

<u>Civic Addressing</u> As per section 3(h) of the Civic Addressing By-law a private road means any By-law/Policy:

As per section 3(h) of the Civic Addressing By-law a private road means any street, road or travel way which serves three or more structures or facilities and

is not owned by HRM or the Province of Nova Scotia. There will be at least three (3) addresses assigned to this lane and in accordance with Policies, any lane providing access to three or more structures or facilities shall be named and the

structures addressed accordingly.

HRM Civic Addressing The Committee does not provide recommendations on private lane

Public Safety namings.

Committee:

<u>Proposed Name:</u> Coral Heights – This name was suggested by the property owner. This name

meets the street naming criteria laid out in the Policies.

Recommendation: In accordance with the By-law and Policies, Civic Addressing staff

recommends that the un-named laneway, as shown in Map 2, be named Coral

Heights.

#### c) Friendship Lane, Porters Lake, Private Lane Naming

Reason for This private lane was created through a development permit. A map of

the naming: the proposed Friendship Lane is included as Map 3.

<u>Civic Addressing</u> As per section 3(h) of the Civic Addressing By-law a private road means any street, road or travel way which serves three or more structures or facilities and

is not owned by HRM or the Province of Nova Scotia. There will be at least three (3) addresses assigned to this lane and in accordance with Policies, any lane providing access to three or more structures shall be named and the structures

addressed accordingly.

HRM Civic Addressing The Committee does not provide recommendations on private lane

<u>Public Safety</u> namings.

Committee:

Proposed Name: Friendship Lane - This name was suggested by the developer. This name meets

the street naming criteria laid out in the Policies.

Recommendation: In accordance with the By-law and Policies, Civic Addressing staff

recommends that the un-named laneway, as shown in Map 3, be named

Friendship Lane.

#### d) Mineswood Lane, East Chezzetcook, Private Lane Naming

Reason for the proposed Mitch Lane is included as Map 4.

Civic Addressing
By-law/Policy:

As per section 3(h) of the Civic Addressing By-law a private road means any street, road or travel way which serves three or more structures or facilities and is not owned by HRM or the Province of Nova Scotia. There will now be more than three (3) structures accessed by this lane and in accordance with Policies, any lane providing access to three or more structures shall be named and the

structures addressed accordingly.

HRM Civic Addressing

Public Safety Committee: The Committee does not provide recommendations on private lane

namings.

Proposed Name: Mineswood Lane - This name was suggested by the property owner. This name

meets the street naming criteria laid out in the Policies.

Recommendation: In accordance with the By-law and Policies, Civic Addressing staff

recommends that the new lane way, as shown in Map 4, be named

Mineswood Lane.

#### e) Mitch Lane, Fall River, Private Lane Naming

Reason for This private lane was created through Subdivision #22461. the naming: A map of the proposed Mitch Lane is included as Map 5.

Civic Addressing By-law/Policy:

As per section 3(h) of the Civic Addressing By-law a private road means any street, road or travel way which serves three or more structures or facilities and is not owned by HRM or the Province of Nova Scotia. There will now be more than three (3) structures accessed by this lane and in accordance with Policies, any lane providing access to three or more structures shall be named and the

structures addressed accordingly.

HRM Civic Addressing

Public Safety Committee:

The Committee does not provide recommendations on private lane

naminas.

Proposed Name: Mitch Lane - This name was suggested by the property owner. This name meets

the street naming criteria laid out in the Policies.

Recommendation: In accordance with the By-law and Policies, Civic Addressing staff

recommends that the new lane way, as shown in Map 5, be named Mitch

Lane.

#### f) Ramona Court, Dartmouth, Private Lane Naming

This private lane was created through a development permit. Reason for the naming: A map of the proposed Ramona Court is included as Map 6.

Civic Addressing By-law/Policy:

As per section 3(h) of the Civic Addressing By-law a private road means any street, road or travel way which serves three or more structures or facilities and is not owned by HRM or the Province of Nova Scotia. There will now be three (3) structures accessed by this lane and in accordance with Policies, any lane providing access to three or more structures shall be named and the structures

addressed accordingly.

HRM Civic Addressing

Public Safety Committee:

The Committee does not provide recommendations on private lane

namings.

Proposed Name: Ramona Court - This name was suggested by the property owner. This name

meets the street naming criteria laid out in the Policies.

Recommendation: In accordance with the By-law and Policies, Civic Addressing staff recommends

that the new lane way, as shown in Map 6, be named Ramona Court.

#### 2. Private Street Retiring:

#### a) Dogwood Court, Cow Bay

Reason for This private lane has no associated addresses and has not been maintained.

the retiring: A map of the current Dogwood Court is included as Map 7.

<u>Civic Addressing</u> As per section 3(h) of the Civic Addressing By-law a private road means any street, road or travel way which serves three or more structures or facilities and

is not owned by HRM or the Province of Nova Scotia. There are no structures

or facilities that are being served by this lane.

HRM Civic Addressing

Public Safety Committee: The Committee does not provide recommendations on private lane

retiring.

Recommendation: Retire Dogwood Court, as shown in Map 7, including remove from the mapping

and the official HRM Street List.

#### D. Public Street Re-Naming:

#### a) Science Park Drive, Bedford

Reason for the northern portion of Symonds Road currently continues through a right angle turn and is continuous with Science Park Drive. There is only one building

turn and is continuous with Science Park Drive. There is only one building addressed to this section of Symonds Road and it has recently been sold to Halifax Fire Services. It is an opportune time to change the name as no

businesses will be affected by an address change.

Civic Addressing By-law/Policy:

Policy A8 of the Civic Addressing Policies states that continuous streets shall have one name throughout their entire length. Policy A9 of the policies states

that no street name shall be continue through a right angle turn.

HRM Civic Addressing

Public Safety
Committee:

The Committee confirmed, via email on January 8, 2020, that they are in

agreement that the portion of Symonds Road, as shown on Map 8, be renamed

to Science Park Drive.

Recommendation: In accordance with the By-law, Policies and Standard Procedures, Civic

Addressing staff recommends that the portion of Symonds Road as shown on

Map 9 be renamed Science Park Drive.