

P.O. Box 1749 Halifax, Nova Scotia B3J 3A5 Canada

Item No. 11.3.3

Halifax Regional Council

August 18, 2020

TO: Mayor Savage and Members of Halifax Regional Council

Original Signed

SUBMITTED BY:

For Lois Yorke, Chair, Heritage Advisory Committee

DATE: July 24, 2020

SUBJECT: Case H00478: Request to Include 40 & 82 Tall Trees Lane, Halifax in the

Registry of Heritage Property for the Halifax Regional Municipality

ORIGIN

July 22, 2020 special meeting of the Heritage Advisory Committee, Item 9.1.4.

LEGISLATIVE AUTHORITY

Heritage Property Act

s. 14(1) A heritage advisory committee may recommend to the municipality that a building, public building interior, streetscape, cultural landscape or area be registered as a municipal heritage property in the municipal registry of heritage property.

HRM By-law No. H-200 - Heritage Property By-law

- 4. The [Heritage Advisory] Committee shall, within the time limits prescribed by Council or the [Heritage Property] Act, advise the Region respecting:
 - (a) the inclusion of buildings, public building interiors, streetscapes, cultural landscapes or areas in the Registry.

RECOMMENDATION

It is recommended that Halifax Regional Council:

- 1. Set a date for a heritage hearing to consider the inclusion of 40 & 82 Tall Trees Lane, Halifax, as shown on Map 1 of the staff report dated July 10, 2020, in the Registry of Heritage Property for the Halifax Regional Municipality; and
- 2. Approve the request to include 40 & 82 Tall Trees Lane, Halifax, as shown on Map 1, in the Registry of Heritage Property for the Halifax Regional Municipality as a municipal heritage property.

BACKGROUND

At the July 22, 2020 special meeting of the Heritage Advisory Committee, the Committee received a staff recommendation report dated July 10, 2020, and received a staff presentation on Case H00478. Staff noted that should the Committee award the property a total score of fifty (50) points or more for the

identified properties, out of a possible one-hundred (100), than the staff recommendation is that the Committee recommend the property for registration by Halifax Regional Council.

For additional background information on this item, refer to the staff report dated July 10, 2020 (Attachment 1).

DISCUSSION

At the July 22, 2020 special meeting, following the presentation from staff, the Committee evaluated the proposed heritage property using the Evaluation Criteria for Registration of Heritage Buildings in HRM. The Committee applied the following scores:

| Criterion | Score Awarded |
|--|---------------|
| 1. Age | 9 |
| 2B. Historical Importance- Architectural Style | 15 |
| 3. Significance of Architect/Builder | 7 |
| 4A. Architectural Merit: Construction Type | 5 |
| 4B. Architectural Merit: Style | 9 |
| 5. Architectural Integrity | 7 |
| 6. Relationship to Surrounding Area | 10 |
| Total | 62 |

Based on this evaluation, the Committee approved a motion recommending that Halifax Regional Council schedule a heritage hearing for the matter, and to approve the registration to Registry of Heritage Property for the Halifax Regional Municipality.

For further discussion on the heritage registration evaluation criteria as it relates to this application, refer to the staff report dated July 10, 2020 (Attachment 1) and the Scoring Summary for Heritage Buildings (Attachment 2).

FINANCIAL IMPLICATIONS

Refer to the staff report dated July 10, 2020.

RISK CONSIDERATION

Refer to the staff report dated July 10, 2020.

COMMUNITY ENGAGEMENT

Meetings of the Heritage Advisory Committee are open to public attendance and members of the public are permitted to submit correspondence and petitions to be circulated to the Committee. The agenda, reports, and minutes of the Heritage Advisory Committee are posted on Halifax.ca.

For further information on Community Engagement as it relates to this item, refer to the staff report dated July 10, 2020.

ENVIRONMENTAL IMPLICATIONS

Refer to the staff report dated July 10, 2020.

ALTERNATIVES

The Committee did not discuss alternatives. Refer to the staff report dated July 10, 2020.

ATTACHMENTS

Attachment 1 - Staff Recommendation Report dated July 10, 2020

Attachment 2 – Scoring Summary for Heritage Buildings

If the report is released to the public, a copy can be obtained by contacting the Office of the Municipal Clerk at 902.490.4210, or Fax 902.490.4208.

Report Prepared by: Simon Ross-Siegel, Legislative Assistant, Office of the Municipal Clerk, 902.490.6519



P.O. Box 1749 Halifax, Nova Scotia B3J 3A5 Canada

Attachment 1 Heritage Advisory Committee July 22, 2020

| TO: | Chair and | Members of | the Heritage | Advisory (| Committee |
|-----|-----------|------------|--------------|------------|-----------|
|-----|-----------|------------|--------------|------------|-----------|

-Original Signed-

SUBMITTED BY:

Kelly Denty, Director of Planning and Development

-Original Signed-

Jacques Dubé, Chief Administrative Officer

DATE: July 10, 2020

SUBJECT: Case H00478: Request to Include 40 & 82 Tall Trees Lane, Halifax in the

Registry of Heritage Property for the Halifax Regional Municipality

ORIGIN

Application by the owner, Janet Morris.

LEGISLATIVE AUTHORITY

The Heritage Property Act

RECOMMENDATION

It is recommended that the Heritage Advisory Committee recommend that Regional Council:

- 1. Set a date for a heritage hearing to consider the inclusion of 40 & 82 Tall Trees Lane, Halifax, as shown on Map 1, in the Registry of Heritage Property for the Halifax Regional Municipality; and
- 2. Approve the request to include 40 & 82 Tall Trees Lane, Halifax, as shown on Map 1, in the Registry of Heritage Property for the Halifax Regional Municipality as a municipal heritage property.

BACKGROUND

In November 2019 the property owner, Janet Morris, applied to include her property at 40 & 82 Tall Trees Lane, Halifax in the Registry of Heritage Property for the Halifax Regional Municipality. The subject property is located on Tall Trees Lane, a small street situated between the Bedford Highway and Hemlock Ravine Park (See Map 1), and contains two distinct dwellings:

- The principal dwelling at 40 Tall Trees Lane is a hybrid example of the Gothic Revival, Queen Anne, and Shingle architectural styles, and was constructed in 1901 (see Figure 1).
- The dwelling at 82 Tall Trees Lane is designed in the Classic Revival style and is believed to have been constructed in 1895 (see Figure 2)



Figure 1. 40 Tall Trees (2020)

This application is being considered in accordance with Sections 14 (Recommendation as municipal heritage property) and 15 (Registration as municipal heritage property) of the *Heritage Property Act*.

HRM's Heritage Property Program

The purpose of the HRM Heritage Property Program is to help protect and conserve significant heritage resources including buildings, streetscapes, sites, areas, and conservation districts that reflect the rich heritage found in local communities throughout HRM. One of the principal aims of the Heritage Property Program is to recognize significant heritage resources through the inclusion of properties into the Municipal Registry of Heritage Properties.

Under the Heritage Property Program, all registration applications for heritage buildings are evaluated by the Heritage Advisory Committee (HAC) using "The Evaluation Criteria for Registration of Heritage Buildings in Halifax Regional Municipality" (Attachment A).

The Evaluation Criteria for scoring a property and building are broken down into six categories as follows:

| Criterion | Highest Possible Score |
|---|------------------------|
| 1. Age | 25 |
| Historical or Architectural Importance | 20 |
| 3. Significance of Architect/Builder | 10 |
| 4. Architectural Merit: Construction type and Style | 20 |
| 5. Architectural Integrity | 15 |
| Relationship to Surrounding Area | 10 |
| Total | 100 |

Should the HAC score a property with more than 50 points, a positive recommendation will be forwarded to Regional Council. If the property does not score more than 50 points, then the report will not be forwarded to Regional Council.

Nova Scotia Heritage Property Act

HRM's Heritage Property Program receives its authority from the *Heritage Property Act* which seeks:

"...to provide for the identification, designation, preservation, conservation, protection and rehabilitation of buildings, public-building interiors, structures, streetscapes, cultural landscapes,

areas and districts of historic, architectural or cultural value, in both urban and rural areas, and to encourage their continued use".

Sections 14(2) and 15(1) under the *Heritage Property Act* require that notice of recommendation is given to the property owner at least thirty (30) days prior to any Council decision to include the property in the Registry of Heritage Property for the Halifax Regional Municipality. The property owner is also given an opportunity to address Council before they make a decision on the registration request. Should a positive recommendation be forwarded to Council, heritage staff will ensure the required notices are sent to the owners and deposited at the Registry of Deeds.

DISCUSSION

Heritage registration applications are evaluated by the HAC relative to six evaluation criteria as outlined previously, and described in greater detail in Attachment A. To assist the HAC in their evaluation and scoring, staff offer the following comments based on a historical research report (Attachment B). The historical research in support of this application has been undertaken by an independent research consultant.

1. Age:

The subject property, as we know it today, was created in 1870 when the larger estate was subdivided and sold to individual owners. The principal dwelling (40 Tall Trees Lane) was constructed in 1901. Research indicates that this dwelling was designed by renowned architect William Critchlow Harris.

The second dwelling (82 Tall Trees Lane) was constructed on the subject property in a remote location on the rear portion of the property. During interior renovations, the applicant found newspaper in the floor boards that were dated 1895, which suggests the dwelling was likely constructed in that year.

Due to the age of both buildings, staff recommend a score Figure 2. 82 Tall Trees (2019) of 9 points for age.



2. Historical OR Architectural Importance:

Important / Unique Architectural Style or Highly Representative of an Era

The dwelling at 40 Tall Trees Lane is a noteworthy, variant example of Shingle style architecture (prominent between 1880 and 1920), which in north-eastern North America is often noted as a manifestation of the British Arts and Crafts Movement. The Shingle style is clearly conveyed via several features; most notably, the application of wood shingles that wrap the building's exterior and unify its complex shape. Other Shingle features include the enclosed porch / veranda, muted exterior detailing, corner tower, and a complex or steeply-pitched roof. Staff note that there is a shortage of municipally registered Shingle style buildings, and a limited supply of these buildings remain in the municipality.

The dwelling also incorporates several Queen Anne elements (i.e., asymmetry, polygonal tower, hipped dormer, etc.) and Gothic Revival elements (i.e., buttresses, variations of a Tudor-arch along the veranda. etc.), which contribute to the property's uniqueness and architectural significance. This blending of styles is a unique trademark of the dwelling's architect.

The dwelling at 82 Tall Trees Lane was constructed in accordance with the Classic Revival style (prominent between 1820 and 1860) and places great emphasis on straight lines, symmetry, a central door, corner

pilasters, gable roof, and return eaves. There are numerous Classic Revival buildings throughout the municipality.

Due to the unique architectural style of the dwelling at 40 Tall Trees Lane, staff recommend a score between 11 and 15 points.

3. Significance of Architect or Builder:

The dwelling at 40 Tall Trees Lane was designed by William Critchlow Harris, who was one of the principal architects in the Maritimes at the turn of the twentieth century. According to the Dictionary of Canadian Biography, aside from two years working in Winnipeg, Harris' work was centralized in the Maritime provinces, and as such he helped define the region's built heritage.

William Critchlow Harris was born in Liverpool, England but moved to Charlottetown, PEI at the age of two. After graduating from Prince of Wales College in 1870, Harris completed a five-year apprenticeship under architect David Stirling. Stirling and Harris formally partnered in 1877 and four years later were appointed Dominion Architects for federal work in PEI. That same year, Harris was appointed Associate of the Royal Canadian Academy. Near the turn of the twentieth century, Harris relocated from Charlottetown to Halifax and established a partnership with W. T. Horton based out of Keith Hall. Their partnership continued until Harris' death in 1913.

Churches were Harris' early specialty. Harris utilized Gothic Revival forms, blended elements from various Gothic traditions (and oftentimes other architectural styles), highlighted functionality and spirituality, and garnered acclaim for his mastery of church acoustics. Because Harris blended styles, constantly evolved and focused on pragmatic design (i.e., form follows function), his individual projects are considered quite unique. Harris also designed many residential and commercial buildings, many of which also included Gothic Revival Elements.

Both the architect and builder of 82 Tall Trees Lane are unknown.

Due to William Critchlow Harris' prominence throughout the Maritime Provinces, staff recommend a score between 4 and 6 points for the architect's significance.

4. Architectural Merit:

Construction type or building technology

The dwelling at 40 Tall Trees Lane has a concrete foundation that contains outward facing stones, which add to the dwelling's exterior appearance. The applicant confirmed that the dwelling does not have a balloon frame. With this consideration in mind, and due to the building's construction date, the dwelling could be an early example of wood platform framing, which originated in the late-1800s.



Figure 3. 1328 Robie Street (Another Harris-designed Dwelling)

Based on the applicant's submission, 82 Tall Trees Lane may be a timber framed house that is constructed on footings. Unfortunately, staff were unable to undertake a visual inspection to confirm the construction method of either building due to current health restrictions.

Both dwellings display construction methods that were common near the turn of the twentieth century, staff recommend a score between 1 and 6 points.

Style

The dwelling at 40 Tall Trees Lane is a prime variant example of the Shingle style as the exterior is covered with shingles from the foundation to the roof, which conveys the style's emphasis on functional simplicity, surface uniformity, and irregular building shape. Other Shingle features include the steeply pitched roof, enclosed front veranda, and shortage of ornate detailing.

The dwelling also has architectural features that illustrate the Queen Anne style (including the dwelling's asymmetry, dynamic roof (including dormers and dominating hipped gables), polygonal tower, bay windows, and mixed window shapes) and the Gothic Revival style (such as buttresses, towers, and derivatives of the four-centred Tudor arch along the veranda).

The dwelling at 82 Tall Trees was constructed in accordance with the Classic Revival style and it displays many of the style's trademark features, including its symmetrical appearance, 1.5 storey height, wooden shingles, central door, and gable roof with return eaves.

The property's character-defining elements include:

40 Tall Trees Lane

- The dwelling's overall asymmetry;
- Wood shingles from the foundation to the roof with decorative shingle patterning above arches and below roofline;
- Dynamic (partially hipped) roof with hipped dormers and a conical-roof dormer;
- · Polygonal corner tower with pitched roof;
- Partially-enclosed front veranda with decorative wooden railing and Gothic-inspired arches;
- Large double chimney with decorative brickwork;
- Buttresses at the dwelling's corners; and
- An oriel window, dormer windows, and lunette windows.

82 Tall Trees Lane

- wood-shingled façade;
- central entryway;
- wooden two-over-two hung windows;
- gable roof with return eaves; and
- cornerboards.

Landscape

• Remnants of pathways and trails that once traversed Prince Edward's English Landscape Garden.

Due to the rare Shingle style dwelling located at 40 Tall Trees Lane which also displays a unique architectural character that blends elements from various styles, staff recommend a score between 7 and 10 points for style.

5. Architectural Integrity:

The exterior of 40 Tall Trees Lane is largely in its original condition. No documentation regarding exterior alteration work appears to exist prior to its present ownership, though there were two notable changes: first; the original 'sleeping porch' in the master bedroom was closed in, likely during the Moir family's ownership, which created an alcove (on the veranda); and the second chimney was removed from the rear potion of the roof. Aside from this modification, the original roofline is intact. The most significant modification occurred in 1997, when the current owner constructed an eight-foot addition at the building's rear (see below).

The exterior of 82 Tall Trees Lane was modified, likely in the 1930s, to include a rear addition. The original central chimney has been replaced and minor interior renovations were completed, as well.

While the dwellings on the subject property have undergone modifications during the past century, their architectural integrity is largely intact. Therefore, staff recommend a score between 6 and 10 points.





Figure 4. Original Rear (Likely Pre-1950)

Figure 5. Modified Rear (Post 1998)

6. Relationship to Surrounding Area:

The dwelling at 40 Tall Trees Lane is situated on a portion of Sir John Wentworth's former Rockingham Lodge (more commonly known as Prince's Lodge) estate. The temporary use of the estate was granted to Prince Edward, Duke of Kent and father of Queen Victoria, between 1794 and 1800, while he served as commander-in-chief for the British Army in Halifax. The Duke made improvements to Wentworth's estate by erecting several buildings and commissioning English landscape architects to design the 185-acre English Landscape Garden (which was known as the "pleasure garden" and included the present-day Hemlock Ravine Park). Part of this latter work included a network of serpentine paths and trails that led to a variety of natural scenes and views; these paths and trails extended through the Tall Trees properties (see Figure 6). The sole remaining structure from this era is the Duke's rotunda / reading room, which is located opposite of the Bedford Highway; the rotunda was constructed in 1796 and became a provincial heritage property in 1959.

While the existing dwellings were constructed after the Duke's departure, 40 Tall Trees Lane reflects the elegance and affluence that the Prince's Lodge estate exhibited. This dwelling was elaborately constructed, both inside and out, and would have complemented the estate's original buildings; its placement within the original estate lands, between the Duke's rotunda and heart-shaped-pond (now the

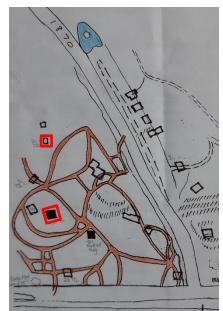


Figure 6. Copy of an 1870 map of the former Prince's Lodge Estate grounds and trails by M. Murphy

focal point of Hemlock Ravine Park) and amongst the Prince's trail network is also a reminder of the estate's historical presence in the Rockingham community. Further, staff note that Tall Trees Lane itself was constructed on top of several winding trails and reinforce their longstanding presence.

Due to its intimate relationship with the surrounding area, staff recommend a score between 6 and 10 points.

FINANCIAL IMPLICATIONS

The HRM costs associated with advertising and processing this application can be accommodated within the proposed 2020/21 operating budget for C340 - Social and Heritage Policy.

RISK CONSIDERATION

There are no significant risks associated with the recommendations in this Report.

COMMUNITY ENGAGEMENT

The community engagement process for a heritage registration is consistent with the intent of the HRM Community Engagement Strategy. The level of community engagement was information sharing achieved through public access to the required Heritage Advisory Committee meeting. As a provision of the *Heritage Property Act*, no registration of a municipal heritage property shall take place until Regional Council has given the owner of the property an opportunity to be heard.

ENVIRONMENTAL IMPLICATIONS

There are no significant environmental implications associated with the recommendations in this Report.

ALTERNATIVE

- 1. The Heritage Advisory Committee may choose to reject the application to include 40 & 82 Tall Trees Lane, Halifax in the Registry of Heritage Property for the Halifax Regional Municipality. In doing so, the application will not proceed to Regional Council for evaluation.
- 2. The Heritage Advisory Committee may choose to recommend for the approval of the request to register 40 Tall Trees Lane and to amend the list of character defining elements to exclude 82 Tall Trees Lane.

ATTACHMENTS

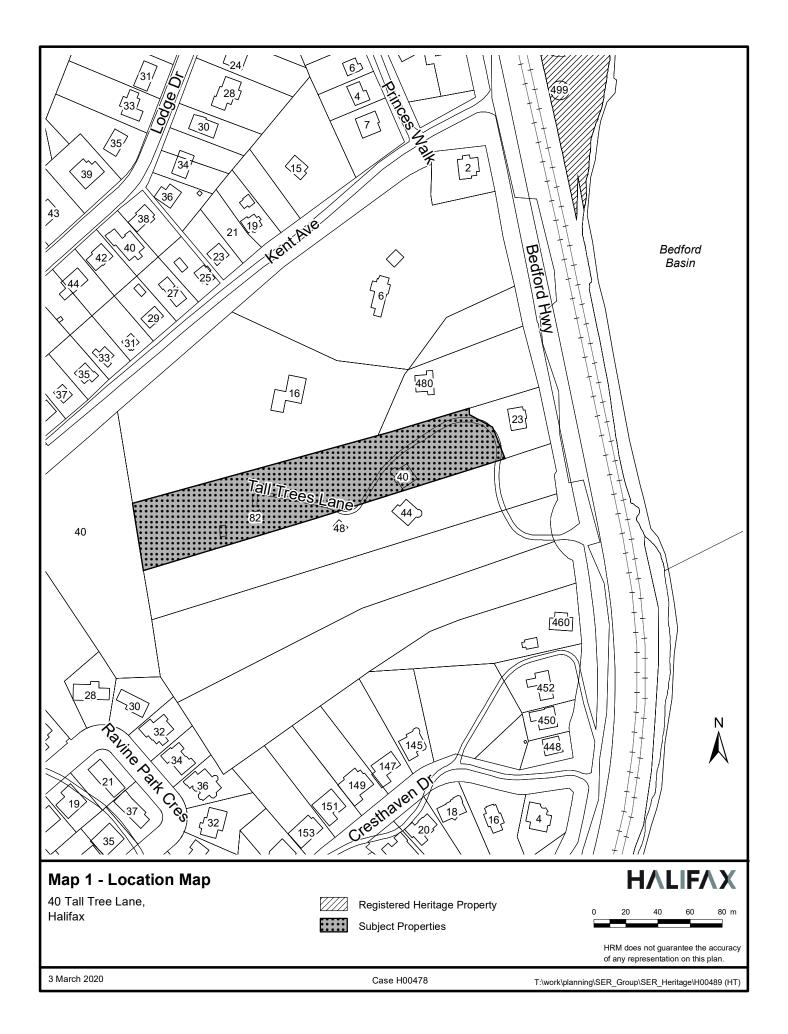
Map 1: Location Map

Attachment A: Evaluation Criteria

Attachment B: Historical Research Report

A copy of this report can be obtained online at halifax.ca or by contacting the Office of the Municipal Clerk at 902.490.4210.

Report Prepared by: Jesse Morton, Planner II, 902.490.4844





HERITAGE PROPERTY PROGRAM

EVALUATION CRITERIA

Heritage Property Program Community & Recreation Services

EVALUATION CRITERIA FOR REGISTRATION OF <u>HERITAGE BUILDINGS</u> (Revised 2004)

1. AGE

Age is probably the single most important factor in the popular understanding of the heritage value of buildings. The following age categories are based on local, national and international occasions that may be considered to have defined the character of what is how the Halifax Regional Municipality and its architecture.

| Date of Construction | Points | Timeline |
|-----------------------------|--------|--|
| 1749 - 1785 | 25 | Halifax Garrison Town to the Loyalist migration |
| 1786 - 1830 | 20 | Boom period following construction of Shubenacadie Canal |
| 1831 - 1867 | 16 | From Boom to Confederation |
| 1868 – 1899 | 13 | Confederation to the end of the 19 th century |
| 1900 - 1917 | 9 | Turn of the Century to Halifax Harbour Explosion |
| 1918 - 1945 | 5 | The War Years |
| 1945 - Present | 3 | Post-War |

^{*} Maximum score of 25 points in this category

2. HISTORICAL OR ARCHITECTURAL IMPORTANCE

A building can receive points for:

A) Having specific associations with important occasions, institutions, personages and groups, **OR**

B) For being architecturally important unique/representative of a particular period.

2A) Relationship to Important Occasions, Institutions, Personages or Groups

| Nationally | Points | Comments |
|--|-------------------|----------|
| Intimately Related | 16 - 20 | |
| Moderately Related | 11 - 15 | |
| Loosely Related | 1 - 10 | |
| Provincially | Points | Comments |
| | | |
| Intimately Related | 11 - 15 | |
| Intimately Related Moderately Related | 11 - 15 6 - 10 | |

| Locally | Points | Comments |
|---|--------|----------|
| Intimately Related | 11- 15 | |
| Moderately Related | 6 - 10 | |
| Loosely Related | 1 - 5 | |
| No relationship to important occasions, institutions, personages or groups. | 0 | |

^{*} Maximum score of 20 points in this category, scoring from one of the three categories only

2B) Important/Unique Architectural Style or Highly Representative of an Era

| Importance | Points | Comments |
|---|---------|----------|
| Highly important, Unique, or representative of an era | 16 - 20 | |
| Moderately important, Unique, or representative of an era | 11 - 15 | |
| Somewhat important, or representative of an era | 10 - 1 | |
| Not important, Unique, or representative of an era | 0 | |

^{*} Maximum score of 20 points in this category.

3. SIGNIFICANCE OF ARCHITECT/BUILDER

Is the structure representative of the work of an architect or builder of local, provincial or national importance?

| Status | Points | Comments |
|-----------------------------|--------|----------|
| Nationally | 7 - 10 | |
| Provincially Significant | 4 - 6 | |
| Locally Significant | 1 - 3 | |
| Not Significant | 0 | |

^{*} Maximum score of 10 points in this category.

4. ARCHITECTURAL MERIT

The assessment of architectural merit is based on two factors:

A) Construction type/building technology: which refers to the method by which the structure was built (early or rare uses of materials), and building techniques;

AND

B) Style: which refers to the form or appearance of the architecture.

| Construction Type/Building Technology | | | |
|---------------------------------------|--------|----------|--|
| A) Construction type | Points | Comments | |
| Very rare/ early example | 7 - 10 | | |
| Moderately rare/ early | 4 - 6 | | |
| Somewhat rare/ early example | 1 - 3 | | |
| Not rare/ common example | 0 | | |
| B) Style | Points | Comments | |
| Very rare/ early example | 7 - 10 | | |
| Moderately rare/ early | 4 - 6 | | |
| Somewhat rare/ early example | 1 - 3 | | |
| Not rare/ common example | 0 | | |

^{*} Maximum score of 10 points for Construction Type, and a maximum score of 10 for Style - a total maximum of 20 points in this category.

5. ARCHITECTURAL INTEGRITY

Architectural Integrity refers to the extent to which the building retains original features/structures/styles, not the state of the building's condition.

| Architecture | Consider any additions/ removal/ alterations to windows, doors, porches, dormers, roof lines, foundations, chimneys, and cladding. | | |
|-----------------------|--|----------|--|
| Exterior | Points | Comments | |
| Largely unchanged | 11 - 15 | | |
| Modest changes | 6 - 10 | | |
| Major changes | 1 - 5 | | |
| Seriously compromised | 0 | | |

^{*} Maximum score of 15 points in this category.

6. RELATIONSHIP TO SURROUNDING AREA

| Points | Comments |
|--------|--|
| 6 - 10 | The building is an important architectural asset contributing to the heritage character of the surrounding area. |
| 1 - 5 | The Architecture is compatible with the surrounding area and maintains its heritage character. |
| 0 | Does not contribute to the character of the surrounding area. |

^{*} Maximum score of 10 points in this category.

SCORING SUMMARY

| Property | Date Reviewed | Reviewer |
|----------|---------------|----------|
| | | |

| Criterion | Highest Possible Score | Score Awarded |
|--|---------------------------|------------------|
| 1. Age | 25 | |
| 2. a) Relationship to Important Occasions, Institutions, Personages or Groups 2. b) Important, Unique Architectural Style, or Highly Representative of an Era | 20 | |
| Significance of Architect or Builder | 10 | |
| 4. a) Architectural Merit: Construction type/building technology | 10 | |
| 4. b) Architectural Merit: Style | 10 | |
| 5. Architectural Integrity | 15 | |
| 6. Relationship to Surrounding Area | 10 | |
| Total | 100 | |

| Designation Recommended? | YES | NO |
|--------------------------|-----|----|
| | | |

SCORE NECESSARY FOR DESIGNATION

| COMMENTS: | |
|-----------|--|
| | |
| | |

50

Attachment B

Research Report

40 Tall Trees Lane, Halifax

Prepared by:

Kajsa Louise Swaffer, Researcher March 2020



Table of Contents

| Age | 3 |
|--|----|
| Historical or Architectural Importance | 3 |
| Significance of Architect / Builder | 9 |
| Architectural Integrity | 10 |
| Relationship to Surrounding Area | 11 |
| References | 13 |
| Attachments | 15 |

Age



Sir John Wentworth (Notman, 1792)

Within a stone's throw of the famous rotunda overlooking the Bedford Basin, 40 Tall Trees Lane stands on what was originally Sir John Wentworth's Rockingham Lodge (more commonly known as Prince's Lodge) estate. In 1772 this land had been granted to Captain William Foy who had served under Governor Edward Cornwallis. Captain Foy's land passed through the hands of John Willis and John Lawrence until it was purchased by Sir John Wentworth (who was the Lieutenant Governor of Nova Scotia between 1792 and 1808) in 1783, becoming part of his estate (Withrow, 1999, 31).

When the estate was subdivided in 1870, lots 170 and 171 (now 40 and 44 Tall Trees Lane) were purchased by Alexander Forsyth, son of William Forsyth (1749-1814) who had been a close friend of Sir John Wentworth.

Near the base of the rotunda, just off the Bedford Highway, lies 40 Tall Trees Lane. In 1872 Forsyth's lots were conveyed to barrister and Senator Lawrence Power, son of politician Patrick Power (Allison, 1916, 225-6), and then again in 1901 to Mr Leonard McGhee, an insurance broker of Scotch heritage (Department of Municipal Affairs). A single shingle on the front porch inscribed with 1901 confirms the construction year of the property, formerly 464 Bedford Highway.



The Music Room at Prince's Lodge (Corfu, 2017)

Historical or Architectural Importance

Relationship to Important Occasions, Institutions, Personages or Groups

Wentworth often referred to his estate, Rockingham Lodge, as 'Friar Lawrence's Cell' in romantic reference to Shakespeare's Romeo and Juliet, and granted use of the estate to Prince Edward, Duke of Kent and father of Queen Victoria, while he served as commander-in-chief the British Army at Halifax from 1794 until 1800. The Duke made further improvements to Wentworth's already spectacular country home by commissioning English landscape architects to design the surrounding 185-acre Hemlock Ravine Park and erecting a number of additional structures on the estate. The Wentworth family resumed occupation of the estate upon the Duke's departure, but costly maintenance resulted in the estate falling into a state of decay and disrepair after Sir



40 Tall Trees Lane in 1986 (Wilson, 1986)

John's passing in 1820. The only surviving structure is Prince Edward's iconic circular reading room, which was constructed in 1796 and received status as provincial historic building in 1959 (see page one). The surrounding land was auctioned off and subdivided into lots in 1870, by then associated with its previous royal resident and known as Prince's Lodge.

Though the Duke of Kent's dwelling and surrounding structures at Prince's Lodge have regrettably not survived the test of time, his legacy in Halifax can be appreciated through other architectural landmarks of the Palladian style and highly reminiscent of the round music room at Prince's Lodge, such as the Town Clock on Citadel Hill, St George's Round Church, and the Prince of Wales Martello tower in Point Pleasant Park (Ingalls, 2010).



The Duke of Kent's estate, likely early 19th Century. The round music room can be seen in the distance, overlooking the Bedford Basin. The artist's viewpoint is roughly where 40 Tall Trees Lane stands today (Kent, 2017)



Other features in the landscape surrounding the music room allude to the grandeur of the estate while reconfirming the relationship between Prince's Lodge and 40 Tall Trees Lane. The Rockingham Heritage Society is currently spearheading an effort to have what was the Duke of Kent's 'pleasure' garden recognised as a unique example of eighteenth-century English landscape gardening in Canada. Historian of the society, Sharon Ingalls, describes the landscaped circuit in the woods surrounding the estate as 'an aesthetic and inspirational experience':

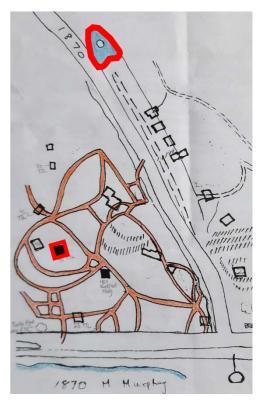


Madame Julie's pond in Hemlock Ravine Park (Discover Halifax)

After admiring the pond and the pavilion, a visitor entered the woods to the southwest. Here a network of interconnecting pathways led to a variety of scenes and views, all designed to delight. Serpentine paths wound around steep hills, climbed to the top of ridges, then led down into gullies. The paths led the walker from one delightful opening to another, each embellished with an object of interest, perhaps a garden seat, stone urn, or bust set on a pedestal. At the crest of the highest ridge a small temple offered visitors a commanding view of the Bedford Basin (Ingalls, 2010, 91).

It is likely that the Duke of Kent's park was constructed by the Royal Fusiliers, the 7th Regiment of Foot, who were stationed at the estate in barracks constructed by the Duke of Kent. A copy of a map dated from the 1870s, courtesy of the property owner, illustrates these 'serpentine' paths mentioned by Sharon Ingalls. It is likely that they were used as bridle paths as the landscaped gardens of the former royal estate had decayed.

During the nineteenth century the former estate appealed to hundreds of visitors annually who, in true Victorian fashion, were attracted to the melancholic romanticism of the ruined mansion and its royal connection. A picnic hosted 1 August 1869 in honour of the visiting Prince Arthur, the Duke of Kent's grandson and Queen Victoria's third son, attracted eight thousand people to the Lodge (Ingalls, 2010,103-05). Annotations on the map by Sharon Ingalls shows the property at 40 Tall Trees Lane comfortably situated among these interlacing paths. Reaffirming Victorian visitors' obsession with the romantic. Behind 40 Tall Trees lane is also located the heart-shaped pond which the Duke of Kent had constructed for his French mistress, Madame Julie Saint Laurent, who accompanied the Duke during his stay in Halifax (Withrow, 1999, 31-2).



Copy of map dated 1870 showing the Duke of Kent's garden paths, courtesy of property owner.

40 Tall Trees Lane and Madame Julie's pond are marked in red.



After the construction of 40 Tall Trees Lane in 1901, the property was conveyed from Leonard and Laleah McGhee to George C. Cook and Lily Cook, of Bridgetown, Barbados and Halifax respectively (Halifax Register of Deeds, 1913) in 1913. It is difficult to trace a man with such a common name in the historical sources available to us, though the 1901 Census of Canada lists George's profession as 'merchant', and his income at \$3,000 per annum; a significant salary at the time (Census of Canada). The couple owned the property until 1922 when it was conveyed to Waldo C. Moir (Halifax Register of Deeds, 1922), who remained in ownership until 1971 when it was conveyed to Thomas and Alice Webster (Department of Municipal Affairs). The present owner, Janet Morris, purchased the property with her late husband James Wiltshire in 1997.

While connection to Governors Cornwallis and Wentworth and the Duke of Kent convey the historical significance of the lot of land upon which 40 Tall Trees Lane stands, it is the long-time residence of Waldo C. Moir which invests historical significance in the property itself. Waldo was the great-grandson of Benjamin Moir, a Scotsman who in 1830 established Moir & Co. Steam Bakery & Flour Mill on Brunswick Street in Halifax. Benjamin Moir's business was inherited by his son, William Church Moir, in 1845. By 1862 William Church Moir had moved his father's business into a major, five-storey plant between Argyle, Grafton, and Duke streets in Halifax. Business benefitted from large baking contracts for the military, tax concessions from the city and perishable product market, as well as the addition, in 1873, of confectionery production. James W. Moir succeeded his father as manager of William C. Moir & Son in 1896, joined by his brother William C. Moir Jr. as associate. At this point Moir, Son & Co. (the business had again changed its name in 1891) employed 265 workers, produced 11,280 loaves of bread daily and more than 500 types of confectionery. William C. Moir Jr. was the father of Waldo C. Moir of 40 Tall Trees Lane (Nova Scotia Archives, 1895; Dictionary of Canadian Biography).




Photo of Waldo C. Moir, courtesy of property owner

Though Waldo C. Moir was employed by the Canadian National Railway as district passenger agent, he held stock interest in Moir, Son & Co. as received dividends accordingly (Nova Scotia Archives, 1895). His marriage to Mildred LeVaugh Foster in 1922, the year he took ownership of 40 Tall Trees Lane, suggests that the property may have been a wedding gift (Historical Vital Statistics, 1922).



Though historically a Halifax-based enterprise, the Moirs had longstanding connections with the Bedford area pre-dating Waldo C. Moir's ownership of 40 Tall Trees Lane. In 1903 the firm was incorporated under the name Moirs Ltd. In 1866 William C. Moir purchased the old milling site at Millview in Bedford. The Moirs constructed a saw mill, wooden box manufacturing plant, chocolate refining plant, and, eventually, hydro station on this property. The hydro station is the only surviving building of the Moirs Mill and was the first designated provincial heritage property in Bedford (Withrow, 1999,



Postcard of the Moirs factory in Halifax, ca.1910

35; Edwards, 2007). The Moirs also held significant property closer to 40 Tall Trees Lane: lots 186-91 and 500 were purchased by the Moirs in the original subdivision of the Prince's Lodge estate in 1870, and were located on the other side of the aforementioned heart-shaped pond (Nova Scotia Archives, 1895).

Moirs Ltd. was reorganised in 1926, resulting in Canada-wide warehouses and sales offices as well as in the West Indies, Central and South America, South Africa and New Zealand. In 1956 it left family hands, and by 1967 the company was acquired by Standard Brands Canada and, transferred to Dartmouth, it continued as part of Hershey Food Corporation (Nova Scotia Archives, 1895).

Important / Unique Architectural Style or Highly Representative of an Era

Even today it is obvious that the two spectacular properties at 40 and 44 Tall Trees Lane were designed as a pair. What is less clear is whether the dwellings were commissioned jointly. In 1901, Leonard and Laleah McGhee both purchased and constructed 40 Tall Trees Lane. However, that same year, the McGhees re-conveyed the adjacent lots of land, 171 and 169, to Mrs Mary DeGraw Moore (Halifax Register of Deeds, 1901). Little is known of Mr McGhee other than that he was an insurance broker, was of Scottish heritage (Census of Canada), and that he and Laleah were married in 1881 (Historical Vital Statistics, 1881). Mr. McGhee had purchased lot 169 from Jeremiah Kenny, owner of the nearby Sherwood Estate (Ingalls, 2010, 98), presumably around the time of his purchase of 170 and 171 in 1901. Though research has yielded no detail on her late husband, Mrs Mary DeGraw Moore was in fact Laleah McGhee's sister, maiden name Fitch, whose father, Simon Fitch, was a Halifax-based physician (Census of Canada). The striking similarity between the two properties suggests that Leonard and Laleah McGhee had both dwellings (at what is now 40 and 44 Tall Trees Lane) commissioned, though familial ties makes it equally plausible that they were commissioned jointly by both owners. Regardless of the ownership technicality, this design process is highly unusual considering that William Critchlow Harris's detached homes were always designed as individual projects (Tuck, 1995).

Writings by Sharon Ingalls of the Rockingham Heritage Society and surviving architectural plans for 44 Tall Trees Lane confirm that renowned architect, William Critchlow Harris designed both homes (Ingalls, 2010,197; Harris & Horton, 1901). A feature in *The Suburban News* in 1904 confirms the name of the adjacent 44 Tall Trees Lane, 'Highmount' (Surburban News, 1904). While providing a reliable idea of how 40 Tall Trees Lane looked newly constructed (see Attachment A), it also demonstrates that this



home was designed for a resident of significant financial means, able to commission one of the preeminent local architects of the time to design a house that allowed comfortable living in the countryside within commuting distance to the city from Rockingham rail station (Ingalls, 2010, 203).

Architectural historian Maud Rosinski summarises Harris's unique style succinctly:

Since the 1890s he had been in full command of his individual style...[which] blended elements of the nineteenth-century revivals and expressed itself in a modern, northeastern American Shingle style (Rosinski, 1994, 204).

Rosinski accurately articulates the architectural styles represented by this impressive dwelling; it is indeed a hybrid of Gothic Revival, Queen Anne, and Shingle style. Expert commentary on strikingly similar residential properties designed by Harris, for example the Walter Lawson House in Windsor, Hants Co. completed in 1898 (Archibald & Stevenson, 2003, 98) and the Louis Kaye House on 1328 Robie Street in Halifax completed in 1902 (Tuck, 1995, 129), substantiates this assessment.

Architectural features of 40 Tall Trees Lane that typify the Queen Anne style include the property's asymmetry, dynamic roofscape including dormers, dominating hipped gables, a turret, polygonal tower, bays and mixed window shapes, all creating interesting spaces and angles on the property exterior as well as interior. Maritime architecture experts Stephen Archibald and Sheila Stevenson aptly summarise that 'The essential classical quality that every Queen Anne strives for is its sense of balance, within its picturesque composition' (Archibald & Stevenson, 2003, 98), and Harris certainly struck a compelling balance between ornate grandeur and equilibrium in his design of this property.

Perhaps more characteristic of Harris's work is Gothic Revival elements, an unmistakable theme especially among the numerous churches and religious buildings he designed throughout the Maritimes, but also in properties. residential Gothic Revival features at 40 Tall Trees Lane, or invocations of Medieval architecture, include buttresses, bartizans, towers, and derivatives of the fourcentred Tudor arch, an especially popular design features in Harris's work, which 44 Tall Trees Lane featured in Suburban Magazine characterise the umbrages enclosing the (Suburban News, 1904) front veranda (Tuck, 1995, 9-10, 22).



Finally, 40 Tall Trees Lane is a beautiful and rare, albeit hybrid, example of a Nova Scotian variant of the Shingle style, often interpreted in north-eastern North America as a manifestation of the British Arts and Crafts Movement (Archibald & Stevenson, 2003, 101-2). The Shingle style differs from Queen Anne



in its lack of decorative detailing at entrances, cornices, porches or wall surfaces. Instead, the Shingle style favours functionality and simplicity: plain or limited decorative shingles, often unpainted or to match the roof shingles, to provide surface uniformity in order to emphasize the picturesque irregularity of the shape of the house and remain harmonious with its natural surroundings (Archibald & Stevenson, 2003, 101-04; Geoffrey, 2019; Wentworth Studios, 2020).

Despite its representation of local derivatives of these global architectural movements, the true architectural merit of 40 Tall Trees Lane is how it represents a pristine example of a Harris-designed dwelling from the turn of the twentieth century.

Significance of Architect / Builder



William Critchlow Harris early in his career (Tuck, 2000)

William Critchlow Harris is now beginning to be recognised as one of the principal Maritime architects of the turn of the twentieth century. In the words of his biographer Robert C. Tuck, Harris's 'legacy is uniquely distinctive within the architectural heritage of the Maritime Provinces' (Tuck, 1995, 48).

At the age of two, Harris arrived with his parents from Liverpool in England to settle in Charlottetown, Prince Edward Island. A five-year apprenticeship under architect David Stirling followed his graduation in 1870 from the Prince of Wales College. Stirling and Harris partnered in 1877 and four years later were appointed Dominion architects for federal work in Prince Edward Island. That same year, 1881, Harris was appointed Associate of the Royal Canadian Academy. His brother Robert Harris, whose commission to paint the Fathers of Confederation established his reputation as a renowned portrait artist, attended the ceremony in Halifax (Rosinski, 1994,140-43).

After two largely unsuccessful years in Winnipeg, Harris returned to Charlottetown. In his early work on the island he began developing the individualistic, Victorian eclectic style defined by and later summarised in 40 Tall Trees Lane. Commissioned work for the design of multiple new churches on the island also resulted in a maturation of Harris's renowned ecclesiastical style, influenced primarily by Gothic Revival forms. Favouring functionality and spirituality, he was acclaimed for mastery of church acoustics. Though Harris blended styles as he adapted to each individual project, elements of Gothic Revival is the common theme throughout his work, ecclesiastical as well as commercial and residential. Harris settled permanently in Halifax in 1899, where he began a partnership with W. T. Horton based out of Keith Hall. Harris's nephew James joined the firm as apprentice in 1906, and would continue the partnership with W. T. Horton until 1925 following Harris's death in 1913 (Rosinski, 1994, 203-05; Tuck, 1995)

Harris's style is arguably best captured in his design of numerous ecclesiastical buildings, effectively represented in the following examples:



- Tryon Methodist Church, Tryon, PEI (1880)
- St. James's Anglican Church, Mahone Bay, NS (1884)
- All Saints Anglican Church, Springhill, NS (1892)
- St. John's Roman Catholic Church, Windsor, NS (1898)
- St. Mary's Roman Catholic Church, Indian River, PEI (1902)

Harris's legacy includes a number of buildings commissioned by prominent figures in Maritime society. Examples of his approach to residential projects include:

- W. A. Weeks House, Charlottetown, PEI (1880)
- 'Briardene' House, Antigonish, NS (1901)
- Sir Frederick Borden House, Canning, NS (1902)
- Dr R. F. O'Brien House, Robie St, Halifax, NS (1910)

Examples of commercial, educational, and governmental buildings, some quite spectacular, include:

- Cabot Building, Charlottetown, PEI (1885)
- Bank of Nova Scotia, Digby, NS (1899)
- College Ste-Anne, Church Point, NS (1899)
- Maritime Business College, Halifax, NS (1906)
- Clyde Davison Building, AKA 'The Birks Building', Barrington St, Halifax, NS (1912)

See (Tuck, 1995) for images of all aforementioned examples and copies of Harris's original plans.



St. Mary's Church, Indian River (Canada's Historic Places)



Briardene House, Antigonish (Moore, 1998)

Architectural Integrity

The exterior of the house is overall in fantastic and largely original condition. No documentation regarding exterior alteration work for 40 Tall Trees Lane appears to exist prior to its present ownership.

The only alteration to the façade occurred at some point prior to the property's current ownership, most likely by the Moirs, where a 'sleeping porch' in the master bedroom was closed in, creating what is now an alcove. The original roofline of the house is thus intact, though at some point prior to current



ownership the second chimney, which had served as the original kitchen woodstove and protruded through the roof at the rear of the property, was removed.

In 1997 an 8-foot extension was added to the rear of the property, four feet to expand the kitchen, provide an additional entryway and a two-piece bathroom, the other four feet to accommodate a basement staircase (see Attachment C). The extension included minor modifications on the second storey: the former nursery was expanded and converted into an ensuite for the master bedroom, and one wall in the main upstairs bathroom was moved to accommodate a washer and dryer. The back deck was also expanded with this extension. Much care has been taken with this extension to ensure continuity with Harris's original design.

The interior is largely intact and effectively conveys the character of the original design. Beautiful wood carvings and panelling adorn the interior walls, and the Harris-designed inglenook and its fireplace testify to the spectacular home this was when constructed, and indeed remains today. The lack of original heating solutions on the second storey suggests that the house was designed as a summer home.

In 1999 the basement was converted from storage space into an in-law suite. This work included repositioning windows at the rear to add additional light. The previous owners, Alice and Thomas Webster, had a concrete foundation poured. It is believed that the original basement floor was earthen, which is the case at 44 Tall Trees Lane.

The lead-paned windows are original, though some were lost in the 1945 Bedford Magazine Explosion. Efforts have been taken by subsequent owners to retain uniformity in window style, including the windows following basement renovations.



Relationship to **Surrounding Area**

Due to the unique situation of 40 Tall Trees in the former Wentworth and Duke of Kent estate, its relationship with the surrounding area is most effectively conveyed in section 'Relationship to Important Occasions, Institutions, Personages or Groups' of this report.

The affluence of the historic Rockingham community since the Duke of Kent's occupancy of Rockingham Lodge is certainly reflected in its architecture. The property adjacent to 40 and 44 Tall Trees Lane, also constructed in 1901, was the home of renowned Nova Scotia architect James C. Dumaresq, and was deliberately constructed intersection of two of the aforementioned pathways in the Duke of Kent's landscaped grounds. This home was then occupied by Dumaresq's son, architect Sydney Dumaresq, who eventually sold the property to William H. C. Schwartz, of the Schwartz spice company. In 1923 the Schwartz family commissioned architect Andrew Cobb for a handsome property overlooking the basin (Ingalls, 2010, 198).



40 Tall Trees Lane in February 2020

Today, 40 Tall Trees Lane is a mere 15-minute drive from downtown Halifax, yet it does not quite seem so. Just off the Bedford Highway, its beautiful situation in ancient woods overlooking the Bedford Basin, just a stone's throw from the Duke of Kent's music room and Madame Julie's heart-shaped pond, makes it an almost magical place.

References

Primary

The Suburban News. (1904, 17 December). A Beautiful Suburban Home...at Prince's Lodge near Rockingham. Nova Scotia Archives (mfm 3990), Halifax, Nova Scotia.

Department of Municipal Affairs. (n.d.) 44 Tall Trees Lane Inventory Site Form (extract provided by property owner)

(ca.1865). Deed for 8 lots of land at Prince's Lodge near 'old post road'. Nova Scotia Archives (Moirs Limited Fonds, MG3 vol.1865 no.67 document 13), Halifax, Nova Scotia.

(1901, 28 January). [Deed, McGhee to Moore]. Halifax Register of Deeds (vol. 343 no. 631).

(1913, 14 July). [Deed, McGhee to Cook]. Halifax Register of Deeds (vol. 434 no. 101).

(1922, 14 September). [Deed, Cook to Moir]. Halifax Register of Deeds (vol. 561 no. 631).

(1881). [Certificate of marriage, Laleah Fitch and Leonard I. McGhee]. Historical Vital Statistics (Book 1817, p 94, no.276).

(1889). [Certificate of marriage, Lily Lee and George Cook]. Historical Vital Statistics (Book: 1818, p.155, no.545).

(1922, 7 June). [Certificate of marriage, Mildred Levaugh Foster and Waldo Clarence Moir]. Historical Vital Statistics (Book: 034, p.244).

Census of Canada (1901). [1316560, Gladys McGee]. Library and Archives Canada.

Census of Canada (1901). [1126019, Lily Cook]. Library and Archives Canada.

Census of Canada (1891). [731366, Lalia McGee]. Library and Archives Canada.

Harris & Horton. (1901). 'Highmount' – Country House for Mrs. DeGraw Moore. Nova Scotia Archives (3.3.19.36 / N-249(1) to N-249(2)), Halifax, Nova Scotia.

Notman Studio (1792). Governor Sir John Wentworth, Province of Nova Scotia. Nova Scotia Archives, Haliax (accession no. 1983-310 number 8753).

Secondary

Allison, David & Tuck, Clyde Edwin. (1916). *History of Nova Scotia*, Vol. 3. Halifax, Nova Scotia: A. W. Bowen.

Archibald, S. & Stevenson, S. (2003). *Heritage Houses of Nova Scotia*. Halifax, Nova Scotia: Formac Publishing Company Limited.

Canada's Historic Places. (2009). St. Mary's Church, Indian River (Image: 2/3, showing southwest elevation). *Canada's Historic Places*, Retrieved from: https://www.historicplaces.ca/en/rep-reg/image-image.aspx?id=15781#i1

Corfu, Nina. (2017, 21 April). Last person to live in Bedford Highway's round building wants it accessible to all. *CBC News*. Retrieved from: https://www.cbc.ca/news/canada/nova-scotia/prince-s-lodge-rotunda-bedford-highway-circular-building-music-room-halifax-1.4076226

Discover Halifax. (2018, 7 April). 5 Local Secrets from Halifax. Retrieved from: https://discoverhalifaxns.com/local-secrets-halifax-1/

Edwards, Tony. (2007). Historic Bedford (Images of our past). Halifax, N.S.: Nimbus.

Ingalls, Sharon & Wayne. (2010). *Sweet Suburb: A History of Prince's Lodge, Birch Cove & Rockingham.* Tantallon, Nova Scotia: Glen Margaret.

Kent, Suzanne. (2017, 3 March). Living in Halifax's Iconic Rotunda National Art Gallery of Canada (image from National Art Gallery of Canada). Retrieved from: https://halifaxmag.com/features/living-in-halifaxs-iconic-rotunda/

Moore, Cindy. (1998). 149 Main Street, c.1904. Retrieved from: https://people.stfx.ca/lstanley/history/01229699.htm

Penney, A. (1989). Houses of Nova Scotia: An illustrated guide to Architectural Style Recognition. Halifax, Nova Scotia: Formac Publishing Company and The Nova Scotia Museum.

Rosinski, M. (1994). *Architects of Nova Scotia: A Biographical Dictionary 1605-1950*. Nova Scotia: Nova Scotia Department of Municipal Affairs Heritage Section.

Simmins, G. (2017). Arts and Crafts Movement in Canada. *The Canadian Encyclopedia*. Retrieved from https://www.thecanadianencyclopedia.ca/en/article/arts-and-crafts-movement-in-canada

Tuck, Robert C. (Prince Edward Island Institute of Island Architectural Studies and Conservation. Prince Edward Island). (2000). Architects: William Critchlow Harris, 1854-1913. University of Prince Edward Island Robertson Library (46.237862,-63.129694). 1-4.

Tuck, Robert C. (1995). *Gothic Dreams: the Architecture of / Rêves gothiques, l'architecture de William Critchlow Harris, 1854-1913.* Charlottetown, Nova Scotia: Confederation Centre Art Gallery and Museum.

Wentworth Studios (2020, March 13). *Shingle Style (1880-1900)*. Retrieved from: https://www.wentworthstudio.com/historic-styles/shingle/

Withrow, Alfreda (1999). One City: Many Communities. Halifax: Nimbus Publishing.



Attachment A

Detailed images of newly constructed 44 Tall Trees Lane, 'Highmount' (Suburban News, 1904)



THE RESIDENCE.




THE LIVING ROOM.





THE DINING ROOM.



THE VERANDAH.



Attachment B

Deed history for 40 Tall Trees Lane

McGhee to Moore (Halifax Register of Deeds, 1901)

| ز | Come of boro lotion and this truly the of day of gaman |
|---------|---|
| | Well River & merally come and appeared |
| | form the top any half in a selection have the lives of The House and |
| | dedeutere we some deen by me deles warmen |
| | the come in this resurce. Samuel and delivered |
| | of the Thom somety of Pictor. |
| | 1444 G. Wred. , This industrie made this hunty light |
| | me the et ug to. hoose day of jamany in the year of lem ford |
| | Proved 28 & Jacuary at one thousand rine builted and one |
| | 1701 at 10 achock a in. Vature found; In the afthe letter |
| | By the certified rather and less up Holifoly unwance agent |
| | one goot, and leavy by trace become |
| | of the same place, Widoway the other gant |
| | Witnesette that the ward feguard of me the and faleal |
| | Men then his engle for and in consideration of the sum of one thousand dollars of langual money of the vocation of the boundary |
| | to the and floward of the three he hand well and truly and |
| | less the said mary de from troope at or before the energine |
| | knowled god - Have and each of them North granted, Banfamed |
| | and, alcued, infeaffed, released, remind, conveyed and com |
| | formed, and by there Tresuits to and each of them hoter want |
| | bargam sell, aline, enfroff, release, remere, convey and analyse |
| | all that lot of low setute at Princes bedge in the Country of |
| | Walker and lines and late rumber one hundred and kill |
| | ame and re builted and leastly on a plan of said good |
| | getty on fire in the known hand spice at Halifa fand have grant the following the grant the fourth and a grant the fourth and a platum for the fourth land angle aplatum. |
| | Conthinantly fifteen feet from the fouth look and aplatium |
| | for one suddled and beneuty one Blook less on said below |
| | there - Louthwardly one hundred and two fut, there West wardly parallel to the fouth boundary live of lot runder one |
| | Sunded and eventy, eight hundred and eventy frien but to |
| | the rear use of said tota theme to attime of a land |
| | and two feet there eastwardly parallel to the both home |
| | dary of laterumber one hundred and enerty, eight hundred |
| | and eventy fine fut to the glace of beginning all that to the land and land colored with water / |
| | here from of and adjaning the eard lot of land, exception |
| | suchttutes from said water lot, the old Nort road and all |
| 71. 13. | Reidway relevations, Cogether with all and Engelow |



Deed history for 40 Tall Trees Lane

McGhee to Cook (Halifax Register of Deeds, 1913)

| 1 | | - |
|--|---|-----|
| | | |
| | | |
| · | | 1 |
| Signed, lealed and Deli | | - 9 |
| cirche presence of | or record late Frescolling | - 1 |
| Principal Dadreica Land | To the 1 & to for the sent manager | |
| Province of Ostracio, Governo | whents shall Gome: I bernes Growlie trackingie | |
| 1 the Bits of Boronto in the to | sounty of York in the province of Octavis Hotan Hildes, | |
| by leght authority, duly a | spointed and severe, residing and practicing him | |
| to herely certify that in I | Les 28 th day of June a. 10 1915, before one pleasnably | |
| came and Speared Many | Bombined subscribing evituels to the foregoing tolises, | |
| who, having been dy me. | duly swow, made with and said that to banado | |
| Cermanens mortglize Gorpo | ration, therein named, duly executed the same in this corporate sead, indentified by the signature of | 1 |
| un presence by affixing is | heir corporate send, indentified by the signatures of | |
| to Bier Tresidents, and fine | of General manager of the band Confunction . In Gestimony | |
| Francis of have herewater. | subscribed my have and affined my official deal | |
| 6. 6. march & la R.P. 116 | of year of our Cord One Thomand Year Neundred and theten | - 1 |
| w. w. France State R. F. (179) | | |
| 137- bleed- 1/1 B | his Indentice made this 26th day of May in the Year | |
| What we so hard of | Our Lord One Thousand Vine Ween dred and Thirteen | |
| Goved 10.2 m July 4th /913 16 | Retureen Leleah Burke the Whee wife of Leonard | |
| y Certificates annexed Ja | wis mc Bhes of believed Place, but Kensington | 1 |
| | ndon S. W. Ventleman and the said Leonald James | |
| n on | . The hereinsper called the Gendors of the one part | |
| | od George abook of Nalifax in the Ebenty of Hat. | - 1 |
| efort and province of M | on Secta to I man hereinafter called the fees - | |
| | b, Witnesseth Dhat, the said bludges for and | |
| | sum of one dollar and when good and vale | |
| uable consideration of | ! lawful money of the Dominion of Banada) | |
| a are sout (seeate 13u | upe the Shee who hand excell and truly paid | |
| Wenternto to service | es at or before the seaking and delinery of | |
| each of them hatte as | ented, baryained, sold, aliered, enforffed, re- | 7 |
| board, remised commen | ad and Antimed, and by these presents and | |
| cach of them doth ofre | ents bargain, sell, alien, enfoff release, remies | 1 |
| convey and confirm unit | to the said purchased his heile and assigns all | |
| trab los and parcel of. | land situate on the Western side of Believe | 3 |
| Basin in the County as | foresaid being the bouth to astern most portion | - 4 |
| of the Princes Lodge The | perty so called more particularly described | |
| as follows that is to. | say! Beginning at the north laster angle of | |
| land conveyed to Jan | hee a. R. Mees by the Non, James W. Sohnston | - 2 |
| | d the fifth day of June Q. 49, 1871 and recorded | |
| an malifay aforesaid | in book 1 1/2 ldh page 586 hunning thence | 1 |
| | by in the year 1803 allong the said theer's land | - 7 |
| four the time of and fine | ty fire feel, more or less to a stake thence south | 3 |
| wany was cagnes we | but by the magnet in the year last mentioned | |
| radio de la companya | four | |





Deed history for 40 Tall Trees Lane

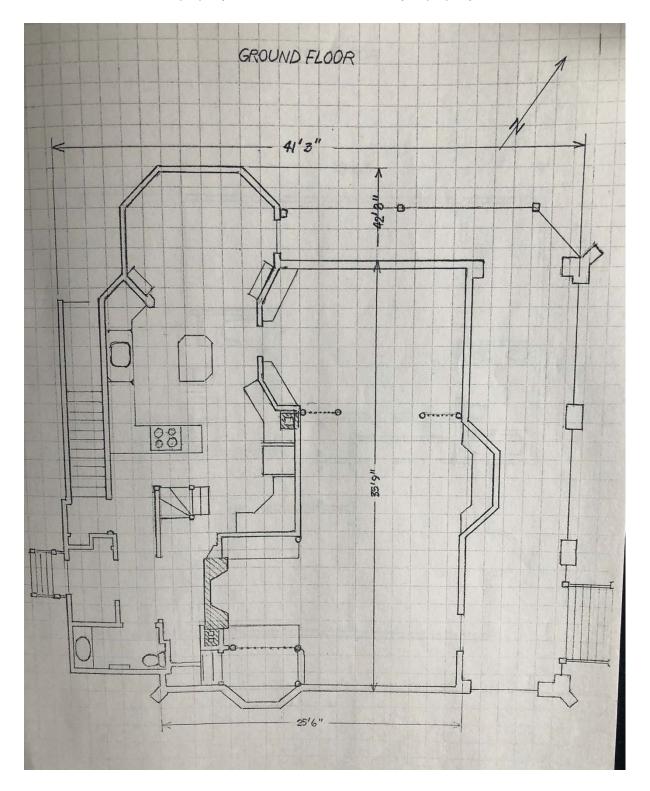
Cook to Moir (Halifax Register of Deeds, 1921)

| 6 | 1169 |
|-------|--|
| 0 | Registered at 10 200 clock Q. m. of the 21st day of Cetobers. D., 1922 on the each of miletard This Indenture day of September in the year of Our Lord One Thousand Nine Hundred and Linearity two. |
| . भार | Detween of Bridgetown in the Island of Barbados B. W. J., an employee in the Merchant Marine Limited, and Tily of look at present of Halfa in the Country of Halfage Mova Scotia, his wife, here inafter called the Grantors |
| (E) | Jiehet Agent, Canadian national Railways, hereikap Called the Grantee |
| | of the Other Part, |
| | of the Other Pert. |
| C | Witnesseth That the man frantos |
| | the and in consideration of the sun of one dollar |
| | of lawful money of the Dominion of Canada, to the said the said |
| | in hand will and truly paid by the min Grantee |
| | at or before the healing and delivery of Chest Diesents the receipt whereof is hereby school-edged, have and each of there hather grated, bagained, seld, allend, estevilled, priessed, relained, conveyed and confirmed, and by these trements do and each other of them. Ach great, bergula, sell allen, selectly, release, remise, convey and confirm unto the said frantes, his |
| | Heir and Anign All those certain warels of land and land covered |
| | with water witnest on the western Tarde of Beafard Basin in the County of Fraifax, being a partient of the Henre's today personer, and called More particularly described as follows, their so to sur, Pagenning at the north-contract andle of Loud course et to gene a No. New by the Fraifa Lanton W. Johnston and surfe by died dated the fifth day of June W. Johnston and surfe by died dated the fifth day of June 2. O. 1871, and seconded at Fraifay aforeward in borok 192 at lage 586, summer seems pure by the Imagine of the year 1823, solong said Shall came per, surfaced and shrety fine lett (1987) more on less, to a state, thenee would county two dispersences that the the majored on the year less mentioned from hundred and seventy here less mante or less to the formation of solond with a telephone to today to formation of solond sould be the princes today to formation for the formation of the formation of solond today of the formation |
| | or that to the state eastern angle of Block rumble eight of the friences todge too formerly owned by one tumence It built the parties and though the heartern burde line of and block two hundred and thirty-eight feet (2287 more to less to a state herce northwardly along said line to a rock at the |

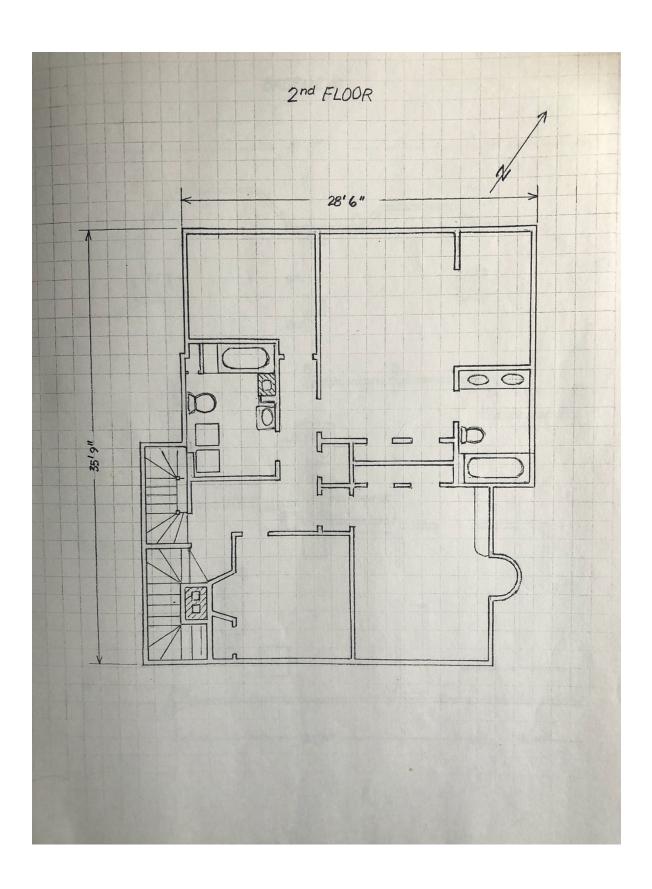


Attachment C

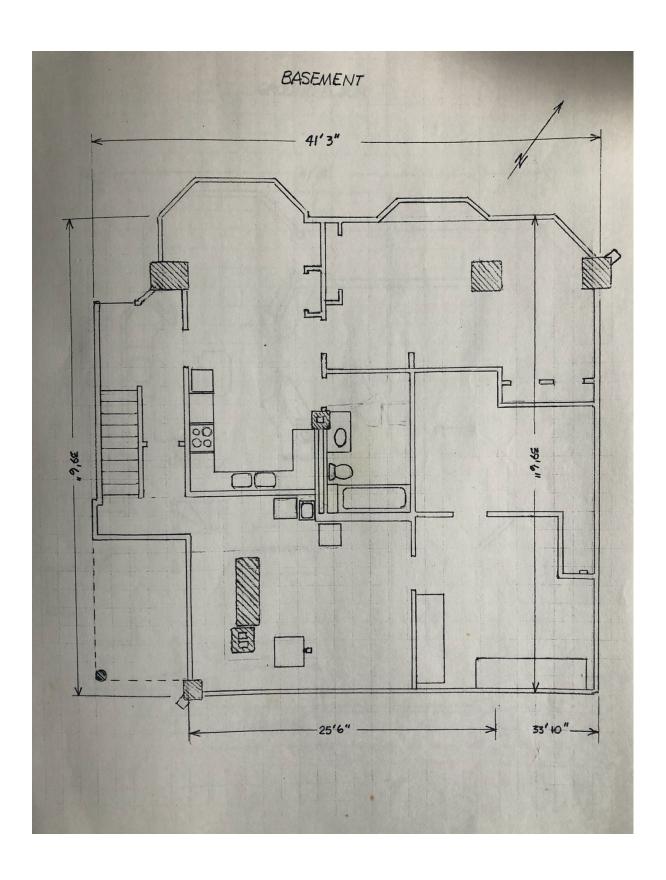
Plan of property with 1997 extension, courtesy of property owner













Attachment 2

Scoring for Case H00478: Request to Include 40 & 82 Tall Trees Lane, Halifax in the Registry of Heritage Property for the Halifax Regional Municipality

| Criterion | Score Awarded |
|---|---------------|
| 1. Age | 9 |
| 2B. Historical Importance-Architectural Style | 15 |
| 3. Significance of Architect/Builder | 7 |
| 4A. Architectural Merit: Construction Type | 5 |
| 4B. Architectural Merit: Style | 9 |
| 5. Architectural Integrity | 7 |
| 6. Relationship to Surrounding Area | 10 |
| Total | 62 |