Case 23111 Rezoning from MU-1 (Mixed Use) Zone to I-1 (Mixed **Industrial) Zone**

North West Planning Advisory Community

HALIFAX

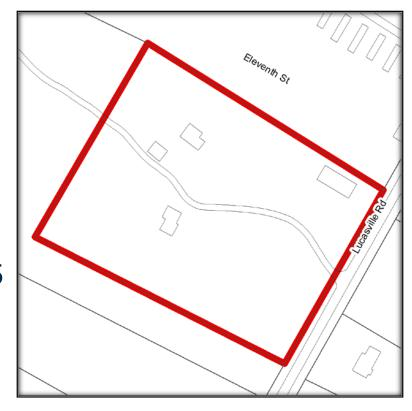
Applicant Proposal

Applicant: Brighter Community Planning & Consulting

Location: 1155 Lucasville Road,

Lucasville

Proposal: Application to rezone 1155 Lucasville Road from Mixed Use (MU-1) zone to Mixed Industrial (I-1) to legalize an existing school bus yard operation.



Applicant's initial proposal for rezoning (marked in red)



Slide 3

Site Context

1155 Lucasville Road, Lucasville



General Site location

Subject property



Policy & By-law Overview

Slide 4

Eastern Passage/Cow Bay Municipal Planning Strategy - Eastern Passage/Cow Bay LUB

- o Zone
 - ➤ Mixed Use (MU-1) zone
- Designation
 - ➤ Mixed Use B (MUB) Designation
- o Existing Use
 - School Bus Yard
 - ➤ Garages used for maintenance of the Timber Trails Mobile Home Park)
- Enabling Policies
 - ➤ MPS Policies P-7 and P-8



- Level of engagement completed was consultation achieved through a mail out notification. <u>Notification</u> <u>response period was four weeks in October 2020.</u>
- Feedback from the community generally included the following:
 - No concern with the School Bus Yard operation
 - No support for the proposed rezoning to the I-1 Zone

Notifications Emails Received Phone calls Webpage Views

464

9
6

Unique Webpage Views

101

Slide 6

Mixed Industrial (I-1) Zone

I-1 (Mixed Industrial) Zone

- Manufacturing, processing, assembly or warehouse operation
- Agriculture uses
- Forestry uses
- Composting operations
- General contracting storage yards
- Transport facilities and maintenance yards
- Heavy machinery sales and service
- Building materials outlets
- Trucking, landscaping, excavating

- Greenhouses
- Communication transmission stations
- Commercial and office uses with industrial uses
- Cannabis
- Production
- facilities
- Service industries
- General Commercial Uses
- Single unit dwellings and mobile dwellings with industrial and resource uses
- Existing asphalt plants



Additional MPS Policy Considerations

Given the community feedback and concern Planning Staff undertook the following:

- 1. Observation of the land use (the access and exit of the vehicles during normal daily operations)
- 2. The renewed analysis of the MPS policies and the land use by-laws which currently enable existing permitted uses through the MU-1 zone; and,
- 3. Existing permitted uses that currently operate in the area as permitted by the land use by-law

MPS MUB Policy Consideration

P-7 It shall be the intention of Council to ...

semi-rural mixed use environment, characterized by low density residential development, community facilities and a mixture of light industrial, resource and small scale commercial uses,....



MPS MUB Policy Consideration Slide 9

P-8 Within the Mixed Use A and B Designations, it shall be the intention of Council to establish a Mixed Use Zone

- Resource related activities
- Controls on open storage and parking will be established to address compatibility concerns with surrounding development.
- Forestry uses and larger scale agricultural operations
- subject to separation distance requirements designed to promote compatibility with surrounding land uses.

,

MU-1 Zone permitted uses Slide 10

- •Single, two unit dwellings
- Boarding and rooming houses
- Bed and Breakfast
- Senior citizens housing
- Existing mobile dwellings
- Existing multiple unit dwellings
- Day care facilities fourteen(14) children max.
- Business uses in conjunction with permitted dwellings
- Institutional uses, except fire and police stations
- Open space uses
- •Commercial uses permitted in the C-2 (General Business) Zone

- Trucking and landscaping
- Agriculture uses
- •Forestry uses and wooden furniture manufacturing
- Composting operations

Staff Conclusion - MPS

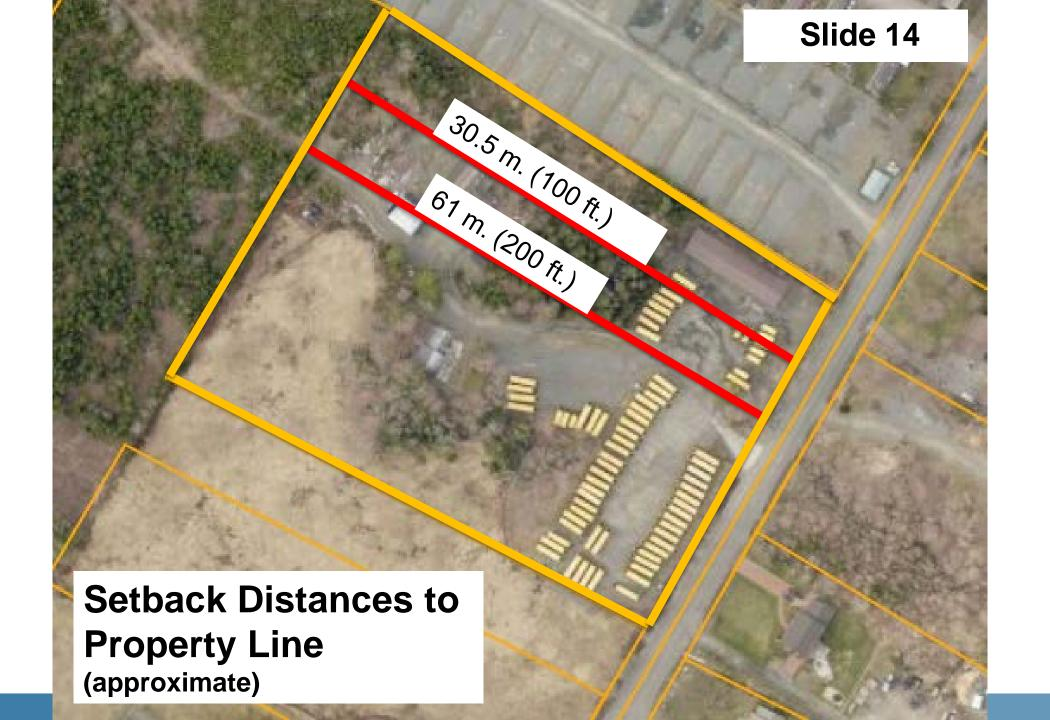
Bus yard use is <u>no more intensive</u> than trucking and landscaping operations (one of which operates directly across from the bus yard site at 1155 Lucasville Road).

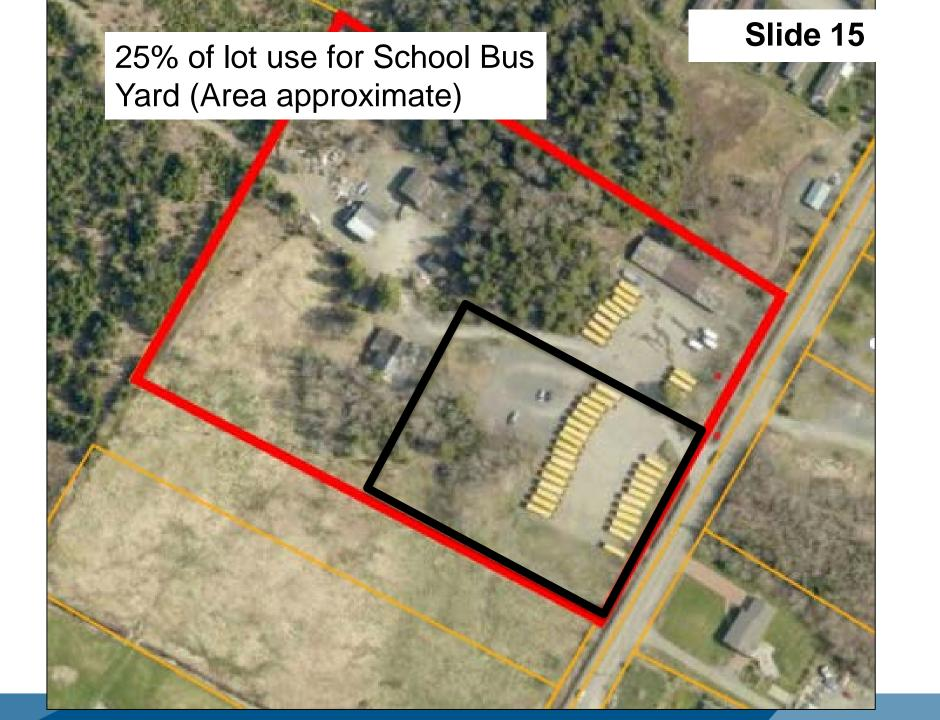
Defining the school bus yard operations and adding it to the list by Land Use By-law amendment consistent with the intent of the MUB Designation, provided adequate impact mitigation measures are also put in place.

Key Issues for NWPAC

- 1.Comprehensive application of a school bus yard use
- 2.Employment of setbacks from use to residential property boundary(*mitigation*)
- 3. The amount of space permitted for the use on a given property (*mitigation*)







Key Issues

- 1. Comprehensive application of a school bus yard use
- 2. Employment of **setbacks** from use to residential property boundary(*mitigation*)
- 3. The amount of space permitted for the use on a given property (*mitigation*)

Slide 17

Questions / Comments



Thank You

HALIFAX Planning & Development PO Box 1749

Halifax, Nova Scotia

B3J 3A5 Canada

Shayne Vipond

Planner III

viponds@halifax.ca Tel: (902) 237-5395

www.halifax.ca