ΗΛLΙΓΛΧ

Centre Plan Package B

North West Community Council

July 12, 2021

Outline

- Centre Plan Context and Planning Process
- Package A overview and key updates
- Package B overview and key updates
- Governance
- Repeal and Amendments to Existing Planning Documents
- Committee and Council review process
- Recommendations



Secondary Plan and By-law Simplification Program

- Update and consolidate 23 SMPS and 24 LUBs
- Implement Regional Plan and Priority Plan Direction
- Streamline administration & user experience
- Respond to current planning challenges
- First Phase Centre Plan

Centre Plan Process

Engage and Define

- Sept. 2015 Mar. 2016
- Background Studies & Community Engagement Strategy

Guiding Direction

- May 2016 June 2017
- Consultation on Centre Plan Framework document (Purple Document)
- Council direction

Package A (2018-2019)

- High growth areas
- Approved in Sept. 2019

Package B (2020-2021)

All remaining areas, resulting in one comprehensive plan



Package B Engagement

Pre Covid-19 State of Emergency

- 10 pop-ups (50 comment cards)
- 12 stakeholder sessions (85 attendees)
- 8 public meetings scheduled, but cancelled

Post Covid-19 State of Emergency

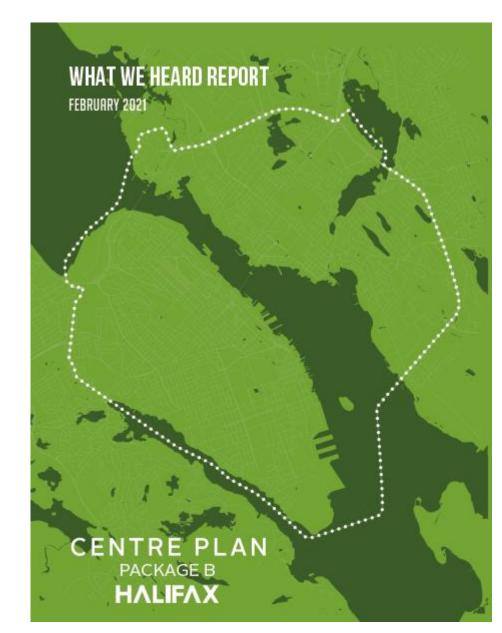
- Virtual CDAC Meetings
- Social Media and Correspondence (360+ tracked)
- 10 Online Surveys (1,615 total responses)
- Virtual stakeholder meetings
- Established Residential focused virtual meetings, AMA session, walking tours and interactive mapping
- St. Patrick's Alexandra site focused stakeholder meeting, pop-ups, survey, and virtual public meeting





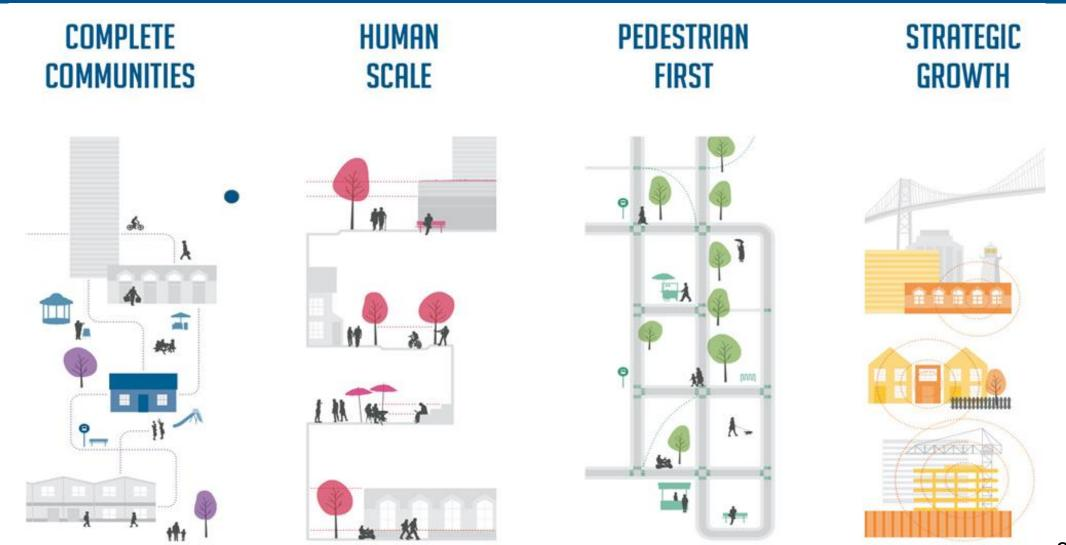
What We Heard Report

- Package B Engagement Process
- Participation and feedback from key consultation activities
- Key themes of feedback
- Detailed survey summaries
- Saint Patrick's Alexandra Consultation
- Correspondence
- Site Specific Requests



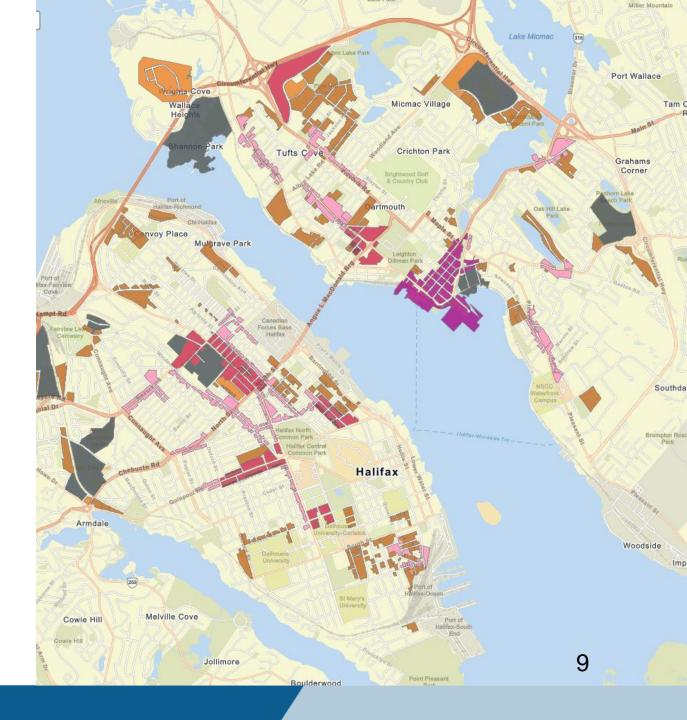
PACKAGE A OVERVIEW

Core Concepts



Package A Designations





Package A – Policy Areas

- Urban Design
- Culture & Heritage
- Housing
- Economic Development
- Mobility
- Environment
- Implementation





Package A – Key Updates

- Streamlined use of site plan approval tool
- Minor changes to built form and building design requirements
- Additional Package A Zone Lands
- Robie Street Transportation Reserve
- Front & Flankage setbacks
- Saint Patrick's Alexandra Site Development Agreement Policy
- Spring Garden Road and Robie Street Lands Development Agreement Policy
- Implementation policy updates



PACKAGE B OVERVIEW



Park and Community Facility Designation

- Parks, open spaces, public schools, community facilities and club recreation facilities.
- Intended to protect and support a connected public park and open space network.

Park and Community Facility Designation

- Establishes two zones:
 - Regional Park (RPK) Zone lands identified in the Regional Plan; and
 - Park and Community Facility (PCF) Zone - public community parks, community facilities and club recreation located within a predominantly park and open space setting
- Regional Centre Open Space Plan




Downtown Designation

- Applied to Downtown Dartmouth, and through Package (B), also applied to Downtown Halifax
- Intended to support development in the core where the largest scale and most intense mix of uses are encouraged.

15

Downtown Designation – Downtown Halifax

- Establishes the Downtown Halifax (DH) Zone and 8 Special Areas
- The 2009 Downtown Halifax Plan and LUB will continue to apply to the Barrington Street and Old South Suburb Heritage Conservation Districts
- Detailed policies for the Cogswell area to be incorporated following the completion of master infrastructure plans
- Increased flexibility for Waterfront Special Areas



Established Residential Designation

- Applied to predominantly low-rise residential areas
- Intended to retain the scale of existing low-density residential neighbourhoods while providing opportunities for more housing options

Established Residential Designation

- Permits secondary suites, backyard suites, shared housing, home occupation and daycare uses
- Local commercial and institutional uses considered by development agreement
- Establishes Four Zones:
 - Established Residential 1 (ER-1)
 - Established Residential 2 (ER-2)
 - Established Residential 3 (ER-3)
 - Cluster Housing (CH)
- 5 precincts & 10 Special Areas





Institutional Employment Designation

- Large and small scale institutions
- Intended to support the use and expansion of the many thriving institutions located in the Regional Centre

Institutional Employment Designation

- Establishes 5 zones:
 - Institutional (INS) Zone
 - University & College -1 (UC-1) Zone
 - University & College -2 (UC-2) Zone
 - Hospital (H) Zone
 - Department of National Defense (DND) Zone
- Adaptive reuse of certain landmark
 buildings
- Potential expansion and re-use through LUB amendment process(rezoning)





Industrial Employment Designation

21

- Applied to existing industrial and mixed industrial and commercial areas
- Supports industrial, limited commercial, and harbour-related industrial uses

Industrial Employment Designation

- Establishes 3 zones:
 - Light Industrial (LI) Zone
 - Harbour-Related Industrial (HRI) Zone
 - Commercial Light Industrial (CLI) Zone
- Mixed Industrial and Commercial Special Areas (Seaport Market, COVE)
- Halifax Grain Elevator Risk Assessment and development agreement policies
- Additional opportunities for research and development facility uses





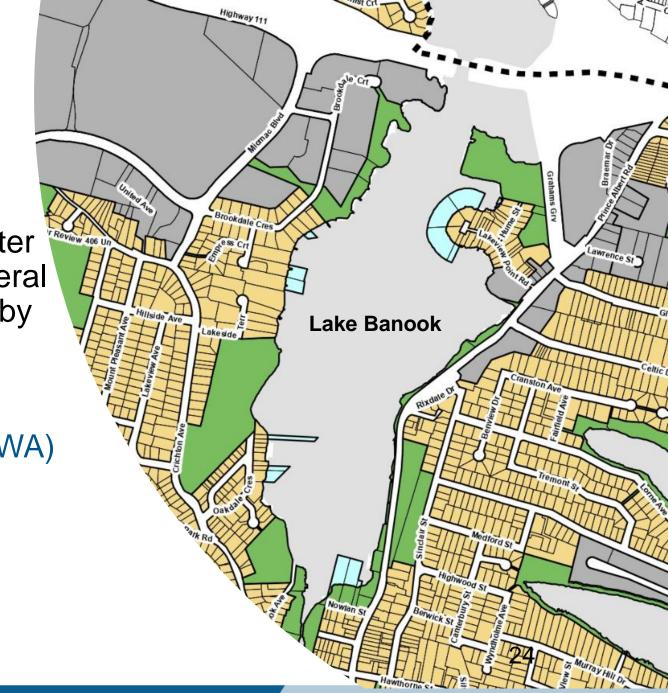
Water Access Designation

- Applied to pre-confederation water lots
- Intended to protect the unique character and environment of waterfront areas

23

Water Access Designation

- Recognizes that pre-confederation water lots may infilled if approved by the federal government on the Northwest Arm, or by the provincial government on Lake Banook and Lake Mic Mac;
- Establishes one zone: Water Access (WA) Zone, and 4 Special Areas
- Limits permitted uses to parks, water access structures, boat clubs, public infrastructure, and accessory uses.



Site Plan Approval Transition

- Previously proposed site plan approval transitions not supported by the HRM Charter
- Working with applicants to assess impacts and options



COVID-19 Considerations

- Complete communities
- Flexible land use controls
- Pedestrian Oriented Commercial (POC) Street regulations adjusted to allow office uses outside of the Downtown Designation
- Streamlined development review process
- Increased development agreement transition timeframes (additional 12 months)



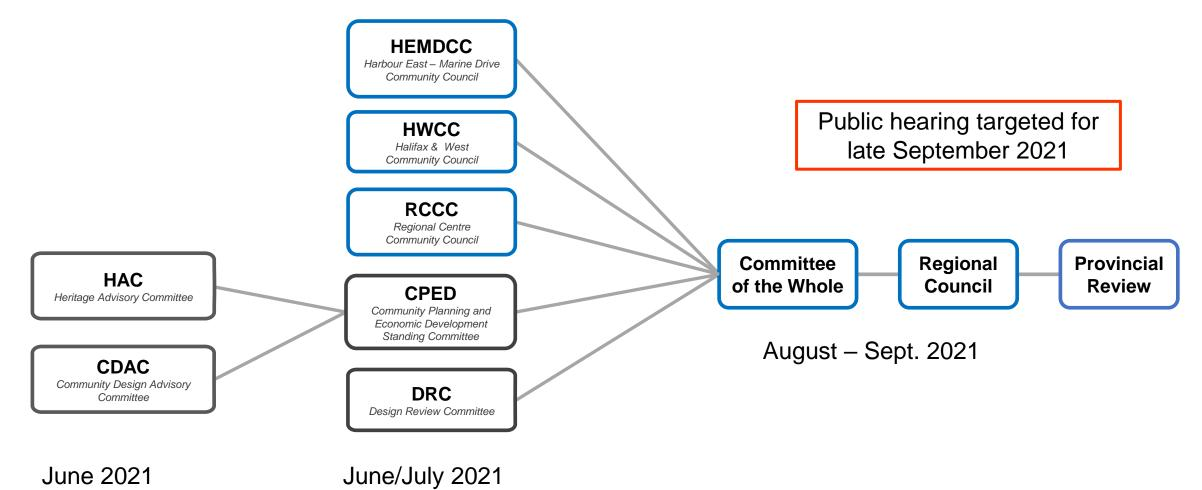
Repeal and Amendments to Existing Planning Documents

- Repeal of the Regional Centre Plan and LUB for Package A
- Repeal of the SMPS and LUB for Downtown Dartmouth
- Repeal of the Halifax Peninsula LUB
- Amendments to the Dartmouth SMPS and LUB
- Amendments to the *Downtown Halifax SMPS and LUB*

Governance

- Continuation of Community Council roles (HEMDCC, HWCC & RCCC)
- Updates to Design Advisory Committee (DAC) terms of reference
- Continuation of Design Review Committee (DRC) for remaining portion of Downtown Halifax Plan
- Updates to AO 2020-007-ADM, Respecting Incentive or Bonus Zoning Public Benefit and AO 2020-008-ADM, Respecting Grants for Affordable Housing

Package B Review & Adoption Path





Thank You www.centreplan.ca