INTEGRATED MOBILITY PROGRAM NEWSLETTER

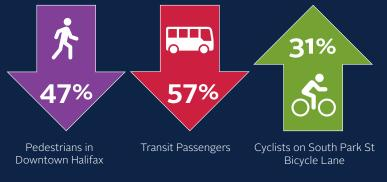
Q2 (April - June) 2021. Produced in August 2021

COVID-19 AND MOBILITY IN HRM

 \bigcirc

COVID-19 has greatly impacted just about everything we do in our daily lives, including how we get around the region. The mode share of walking, rolling, cycling, and transit have shifted each time new restrictions were introduced or lifted. Earlier this year, we began to see pedestrian volumes and transit ridership increasing toward pre-pandemic levels, but these have decreased since new restrictions were put in place by Public Health during this period. Cycling volumes are exceeding pre-pandemic levels along key corridors like South Park Street.

Here are the pedestrian, transit and bicycle statistics comparing April, May & June 2021 to the same months in 2019 (bicycle statistics are compared to 2020 conditions).



Pedestrian volumes were provided by the Downtown Halifax Business Commission and Develop NS.

Change in Traffic Volumes on the Harbour Bridges:

Bridge traffic volumes have recently dropped with the third COVID-19 wave, when we compare April, May and June 2021 to the same months in 2019. Traffic volumes during the morning and afternoon peak periods are considerably less than what they used to be pre-pandemic. Distributing traffic volume through the day and reducing trips during peak times is one way to manage congestion without investing in new infrastructure.

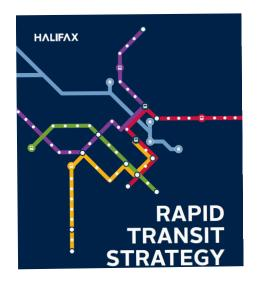


Bridge traffic data was provided by Halifax Harbour Bridges. AM and PM peak data represent weekday 6-9am and 3-6pm, respectively.

For more information on the impact of COVID-19 on mobility patterns, visit the **COVID-19 Dashboard**. This dashboard is updated monthly with new data to give fresh insights into how mobility patterns and behaviours shift over time.

OUR AWARD WINNING RAPID TRANSIT STRATEGY

Our Rapid Transit Strategy (RTS) has been selected as the winner of the Canadian Institute of Transportation Engineers (CITE) Stan Teply Outstanding Technical Project Award. The award, "recognizes an outstanding project that showcases excellent technical achievement in transportation planning and/or engineering. This award recognizes the high quality of projects within the transportation industry in Canada."



Rapid Transit Strategy Background

Ċ

- This plan was unanimously endorsed by Halifax Regional Council in May 2020. It represents one of the most comprehensive, ambitious, strategic and well-integrated transportation and land use plans produced in Atlantic Canada.
- It is Halifax's comprehensive plan to build a rapid transit system by 2030 which consists of a Bus Rapid Transit (BRT) network, new ferry service, and a direction for land use policy to align with rapid transit.
- This RTS responds to some of the most pressing issues facing Canadian municipalities by outlining a significant investment in highquality transit service that will improve residents' mobility and build more sustainable, affordable, and equitable communities.
- It reflects a "Made in Halifax" solution, building on the strongest assets in our transportation network, and the opportunity provided by our unique geography.





IMP ACTION ITEMS

The <u>Integrated Mobility Plan (IMP)</u>, adopted by HRM Regional Council in December 2017, is a priorities plan that informs the municipality's approach to mobility and land use planning. HRM is in the midst of implementing the IMP's 137 actions.



IMP PROJECTS

Planned IMP projects continued during COVID-19. Here's a sample of some of the work:



- Released <u>bus lane video</u>
- Student Transit Pass Pilot for students at Dartmouth High, Prince Andrew High, Ecole Mosaique & Ecole du Sommet



Completed construction of Dunbrack Greenway from Walter Havill Dr. to Chain of Lakes Trail



- Created a temporary walkway between Main St. & Lakecrest Dr. at Hartlen St.
- Installed advanced crossing signals for pedestrians (Leading Pedestrian Intervals - LPI's) at 3 more intersections
- Tendered new sidewalk for Oak St. and Victoria Rd. Dartmouth

What IMP Projects are up next?

- Conduct stakeholder & public engagement for the Rainnie Drive/Brunswick Street complete streets project. (Action 72)
- Undertake Accessible Bus Stop Inventory & Assessment (Action 94)
- Install placemaking/art component at Artillery Place (Action 48)
- Install various tactical urbanism projects (Action 48)
- Launch free RideShark/hfxridematch.ca app/online ride matching system. (Action 56)
- Progress on additional road safety action items planned for 2021/22. (Action 4)
- Initiate photo enforcement feasibility study. (Action 4)
- Install equipment to incorporate the remaining signalized intersections into the iNet system (*see Round Up section below for iNet system description*) (Action 125)

- Continue assessments at signalized intersections for implementation of additional advanced crossing signals for pedestrians (Leading Pedestrian Intervals-LPI's) (Action 6)
- Update general operation of pedestrian signals at 145 signalized intersections to automatically bring up the pedestrian walk signal without requiring push-button activation between 6 a.m. and midnight. Pushing the button will continue to activate audible pedestrian signals (APS). (Action 6)
- Install rectangular rapid flashing beacons (RRFB) at 18 crosswalk locations as outlined in the 2021/2022 capital plan. (Action 6)
- Review the current locations where dynamic speed display signs have been deployed to determine potential for relocation/redeployment at other locations. (Action 6)
- Review MicroTraffic project recommendations which examined near-miss conflicts at 10 intersections. Identify and initiate upgrades that can be completed in 2021/22. Plan for longer term countermeasure implementation in future budgets. (Action 4)
- Construction of new local street bikeway on Dahlia St. (Action 72)

KOUND UP FOR APRIL - JUNE 2021

- <u>Reviewed Regional Plan</u> with multiple themed public engagement sessions (Actions 14, 15, 16, 17, 20, 27, 28, 29)
- <u>Windsor Street Exchange Redevelopment</u> Held stakeholder and public engagement in April 2021 (Action 121, 122)
- Tendered Active Transportation Connector between Wyse Road, Macdonald Bridgehead and the crosswalk to the Bridge Terminal transit hub. (Action 79)
- Engaged public on Portland Street/ Cole Harbour Road Functional Plan (Action 83)
- Started the construction of the Spring Garden Road streetscaping project (Action 32, 37, 41 & 43)
- Changed all 99 signalized intersections with Accessible Pedestrian Signals (APS) to allow activation by a single press of the button. Previously, users needed to press and hold the button for 3 seconds to activate the audible tone. (Action 6)
- Constructed Drummond Court/ Leaman St. Local Street Bikeway (Action 72)

- Changed on-street parking rates. Drivers will no longer be limited to four hours per zone per day, and hourly rates will be determined based on time-of-day demand within the parking zone (Action 132 & 133)
- Ordered equipment to complete the incorporation of the remaining intersections with traffic signals into the iNet system. iNet is a centralized "traffic responsive" system that uses detection equipment to monitor intersection traffic and determine if adjustments are needed. The iNet system allows for more responsive and efficient operations of the traffic signal network. (Action 125)
- Initiated the <u>Centre Plan</u> adoption process. Centre Plan & Land Use By-law documents were released on May 28 and are under review by a number of committees and Councils. (Actions 21, 22, 26, 27, 28, 29)
- Received MicroTraffic project safety reviews. (Action 4)

REGIONAL PLAN REVIEW

The Regional Plan is a long-term strategy that sets out a framework for growth and change in the Halifax Regional Municipality. We are currently reviewing the Regional Plan and seeking public input to help guide our work.


What does the review entail? We are evaluating our land use policies and making sure they represent the direction Council would like to set. We are contemplating how the municipality is physically organized and growing. We're asking a few key questions during the review:

- The first is: How are we growing? How do we locate housing and employment in smart (strategic) locations, so that growth can happen easily, and in a way that furthers the municipality's most important goals?
- The second is: Where should we grow? Where are the best places to locate residential and employment growth?

Incorporating Regional Council's aspirations for a sustainable future, such as the Integrated Mobility Plan's mode share targets and the emissions reduction targets in HalifACT, allow us to update our modelling and assess how different land use growth scenarios might interact with these long-term objectives. Part of the Regional Plan Review will look at ways to make it easier for people to move around the region. The Regional Plan links land use and our mobility system by focusing on the movement of people, not just vehicles, be it by walking, rolling, cycling, transit or in a vehicle.

<u>Visit the webpage</u> to see how you can get involved with the Regional Plan Review.





ROUND UP FOR APRIL - JUNE 2021 CONTINUED

- Received safety decals from Operation Livesaver, an organization dedicated to preventing collisions at railway crossings and incidents related to railway trespassing. To be unveiled during Rail Safety Week in September (Action 5)
- Reviewed parking supply adjacent to Dalhousie University (Action 136)
- Tendered multiple traffic calming projects for the 2021/22 construction season. (Action 4)
- Initiated revisions to the Traffic Calming Administrative Order. (Action 4)
- Released mobile ticketing solution request for proposals (RFP) for Halifax Transit. (Actions 54 & 104)
- Regional Council approved the Herring Cove Road Functional Plan. (Action 121)
- Released the <u>IMP implementation report</u> which includes statistics & stories about the changes that have been made to our walking, rolling, cycling, & transit facilities and the road network since 2017. (Action 8)

Spring Garden Road Construction



GET THERE BY BIKE CAMPAIGN

The Get There By Bike campaign was launched in late May 2021. The goal of this campaign was to highlight real people who cycle in the region and encourage residents to cycle more often as part of their daily trips. The campaign website provides resources for people to plan their cycling trips and status updates on the planning and construction of municipal Active Transportation (AT) facilities. (Action 60)

AAA (ALL AGES & ABILITIES) BICYCLE NETWORK UPDATE

As of spring 2021, over one third of the network is in place with eight kms built since the IMP was approved in 2017. The completion of the network is expected to take longer than the 2022 completion target set in the Integrated Mobility Plan. While there are a number of factors that influence the delivery of the AAA program, it is anticipated a significant portion of the network will be constructed by 2024. <u>Check out the website</u> <u>updates and interactive map.</u> (Action 72)







