

## SUBJECT OF PRESENTATION



Prepared by
UPLAND
September 23, 2022



HTTP://ONEHUBBARDS.ORG

#### HUBBARDS





# POPULATION (2021) 1,187







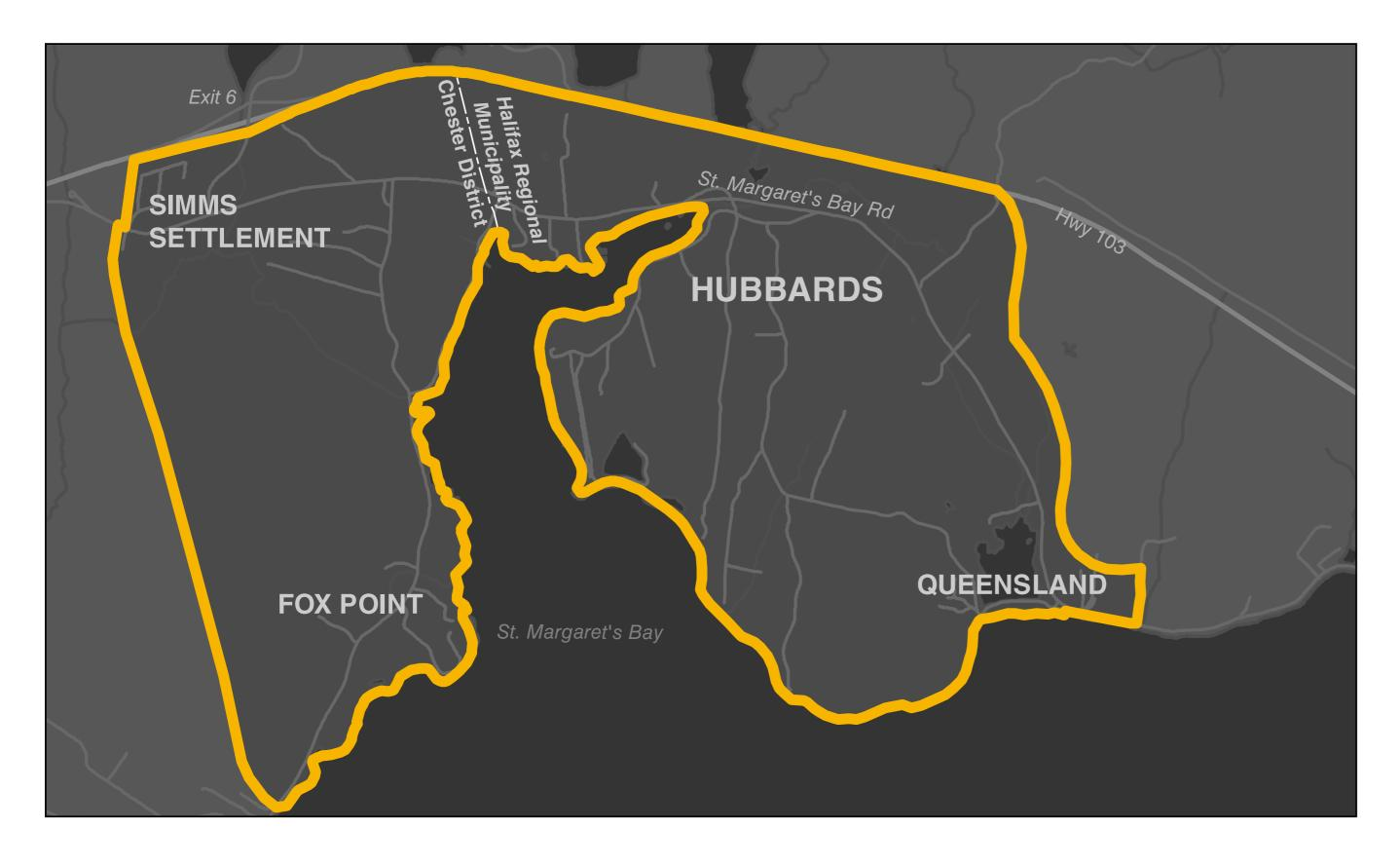








#### **PROJECT AREA**



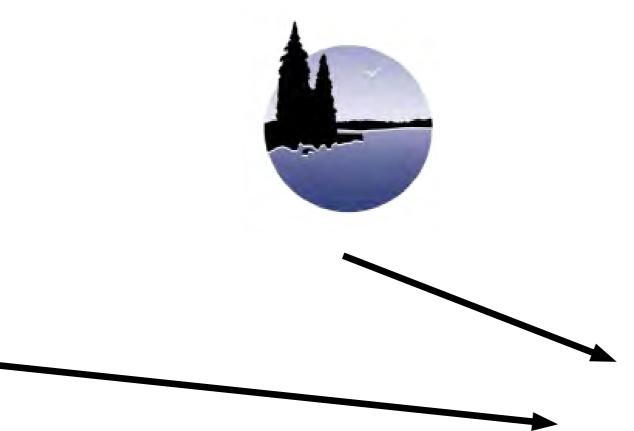
- +Communities included in project boundary:
- + Hubbards
- + Fox Point
- + Queensland
- + Simms Settlement
- +Municipalities involved:
- + Halifax Regional Municipality
- + District of Chester

#### **HUBBARDS COMMUNITY PLAN**

#### **HSP** Committee




in partnership with: Aspotgan Heritage Trust



Planning Consultant







Prepared by **UPLAND** 

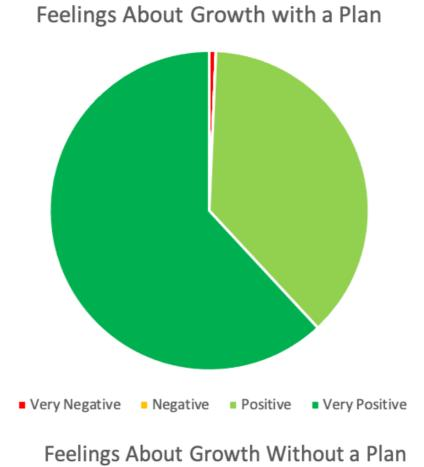


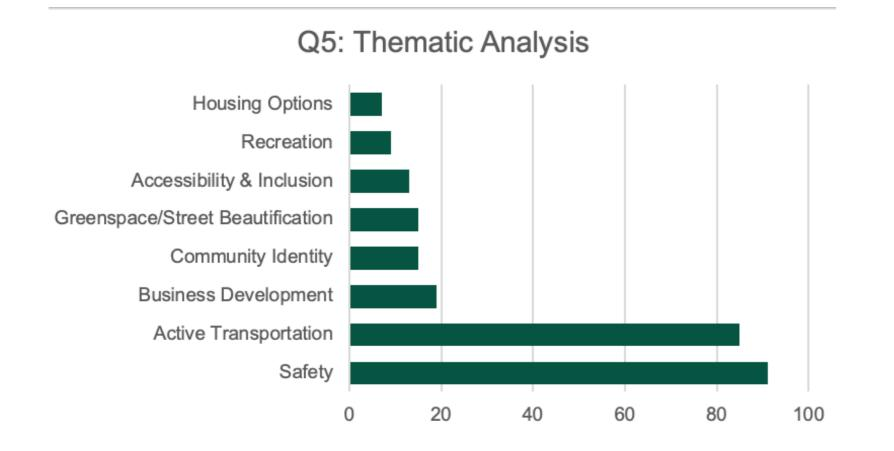
#### **HUBBARDS STREETSCAPE PROJECT CONSULTATION**

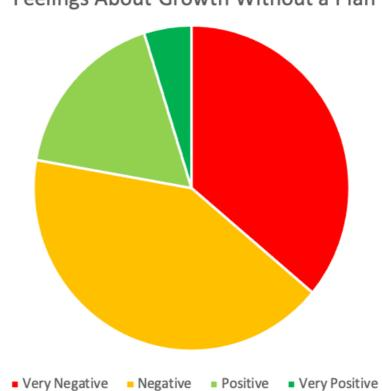


#### Canvassing:










#### **HUBBARDS COMMUNITY PLAN GOALS**

Pedestrian Safety and Active Transportation Improvements

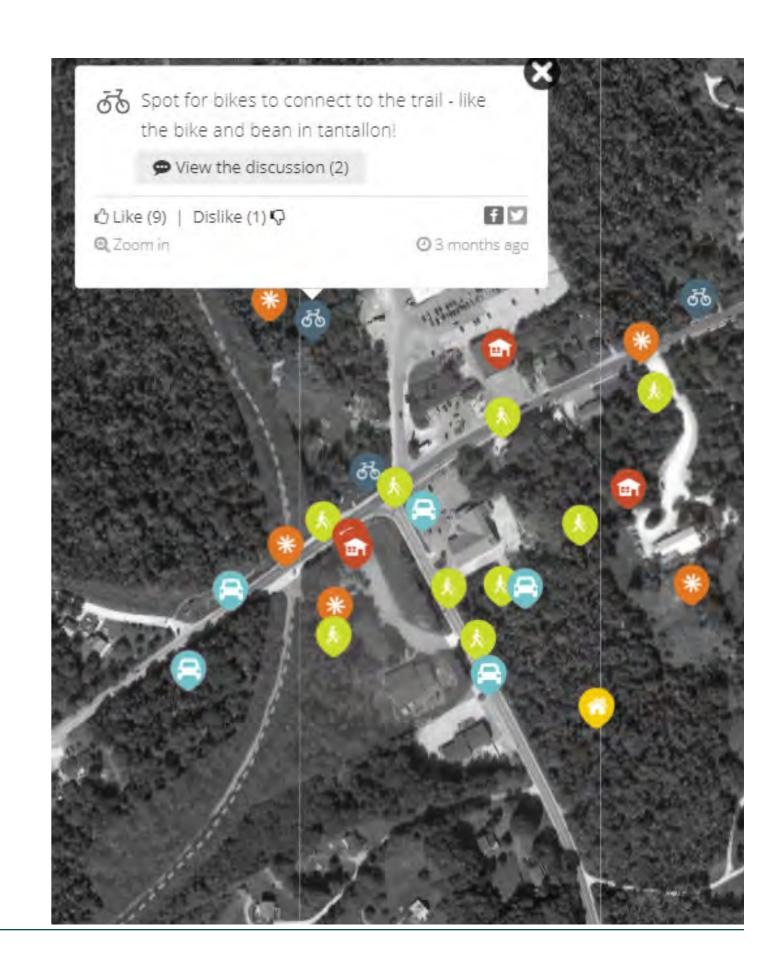


Plan for Overall Community Development



#### ENGAGEMENT METHODS

- + Launch Week
- + Social Pinpoint
- + Online Group Discussions
- + Stakeholder Interviews and Workshop
- + Inclusion Interviews
- + Youth Focus Group
- + Collaboration Committee



#### SUMMARY OF ENGAGEMENT THEMES

Road Safety

Public Placemaking

Trail Connections Character of Development

Pedestrian Safety

Cyclist Safety

Community gathering places

+ St. Margaret's Bay Road

+ New crosswalks

+ Intersection sightlines / visibility

+ Shore Club Road

+ Fox Point Front Road

+ Route 329

+ Placemaking (e.g. post office, Pharmasave)

Support for small businesses

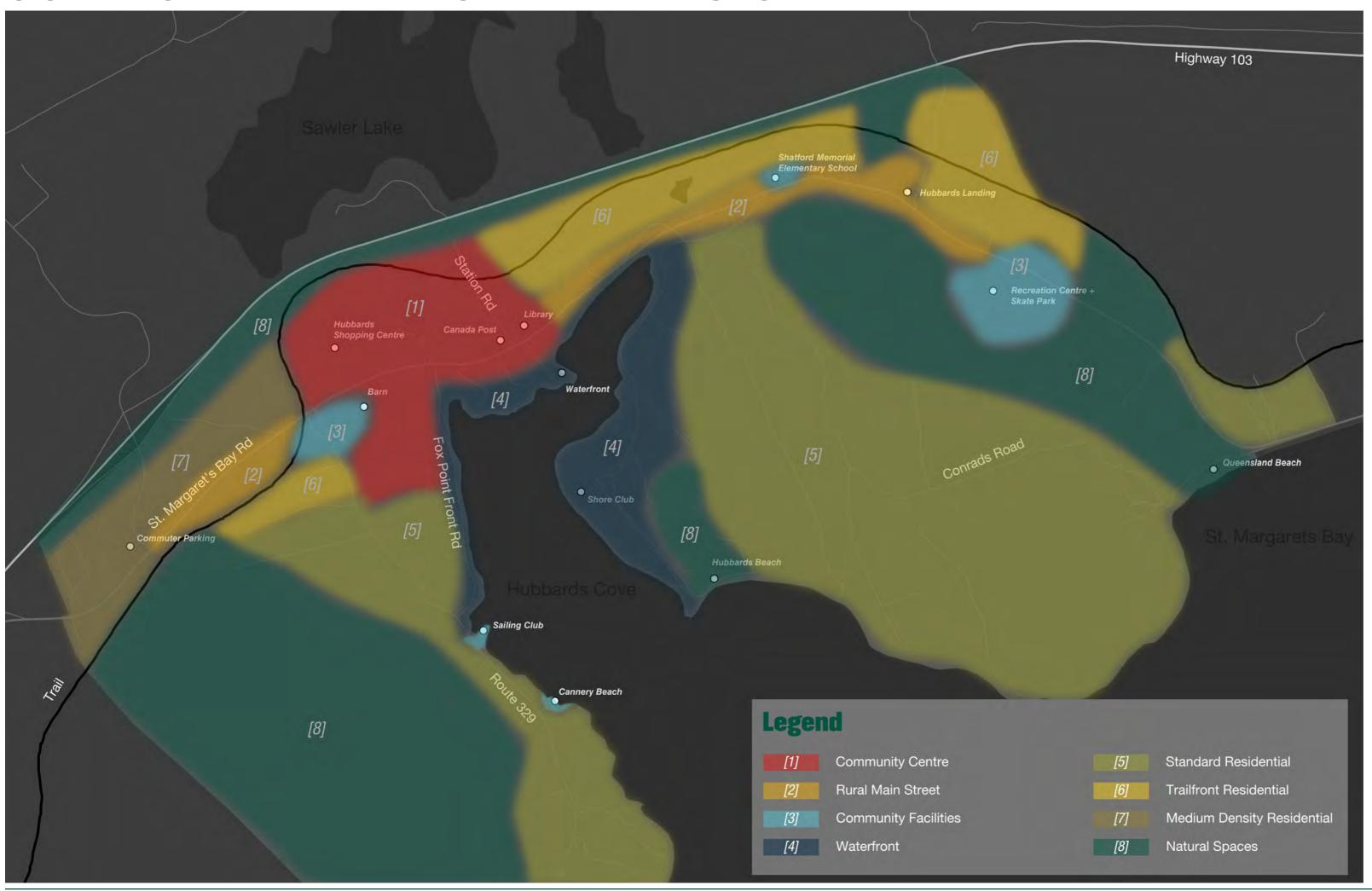
Control of highway-style development

Trail interconnectivity

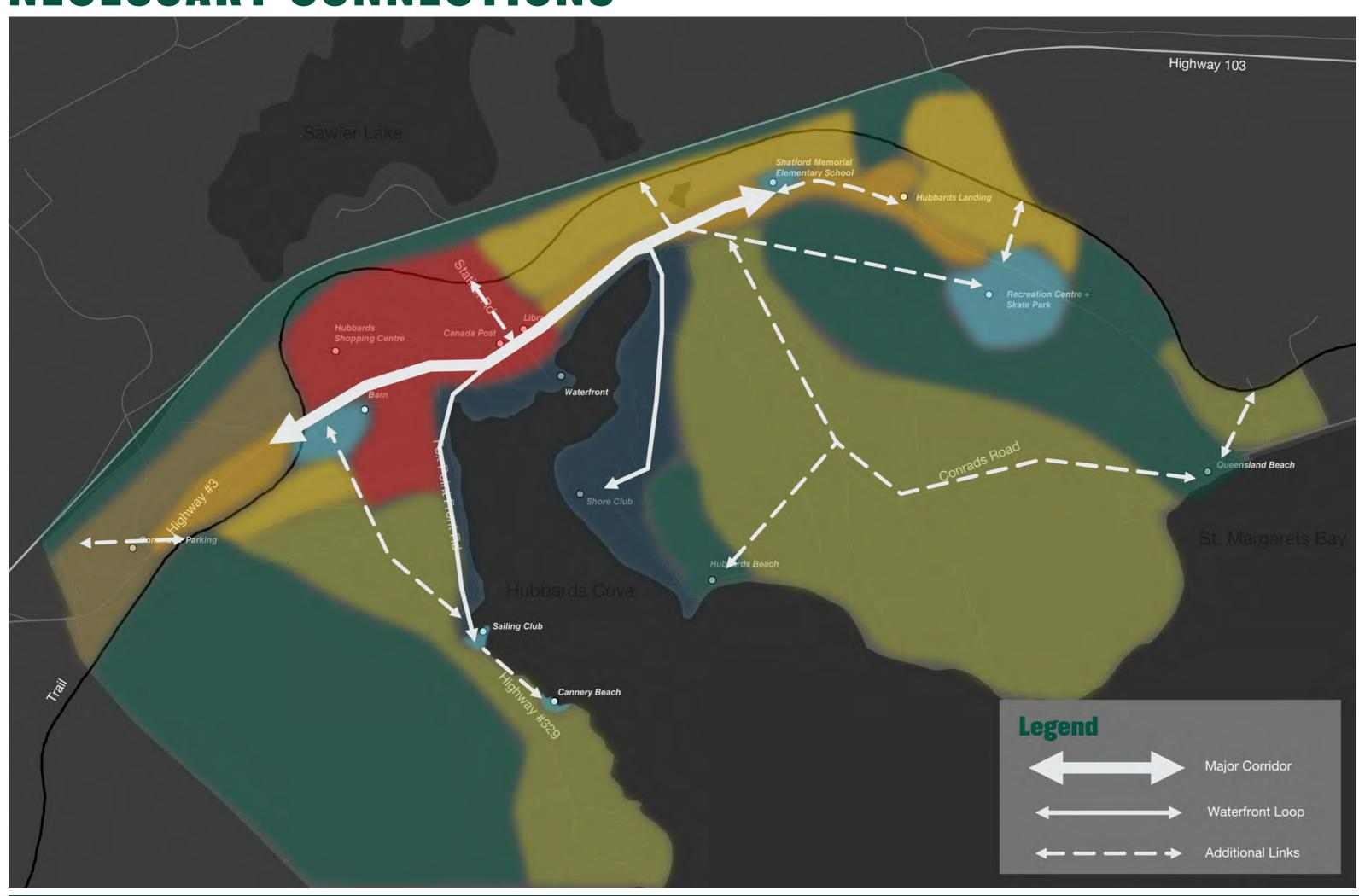
- + Integrate Rum Runners Trail into community
  - + Hubbards Rec Centre
    - + Queensland Beach
      - + Housing needs



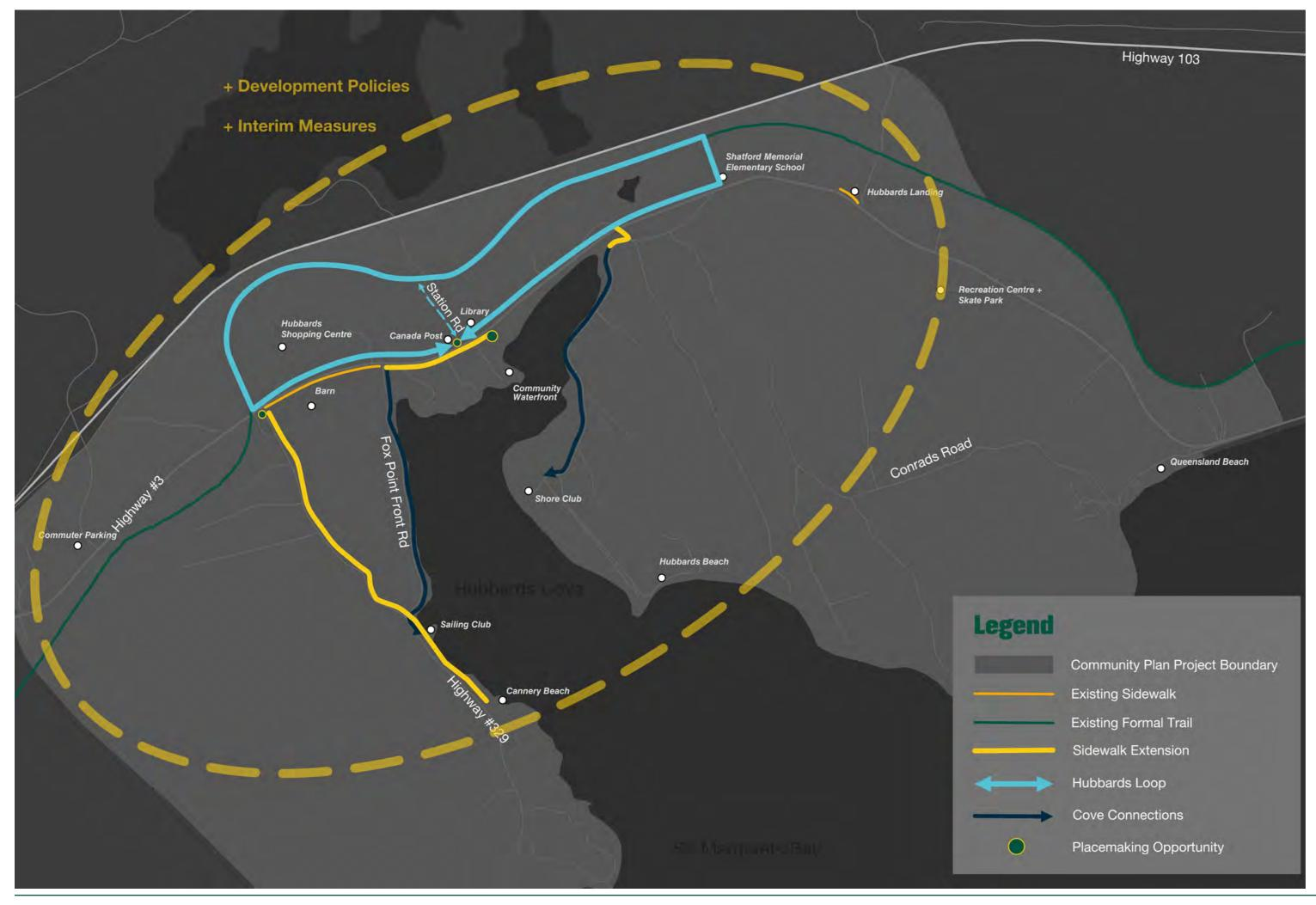
#### COMMUNITY DEVELOPMENT VISION



#### **NECESSARY CONNECTIONS**



#### SIX BIG MOVES



- + Hubbards Loop
- + Cove Connections
- + Sidewalk Extensions
- + Central

  Placemaking
- + Interim Measures
- + Development
  Policies

#### **PLACEMAKING**

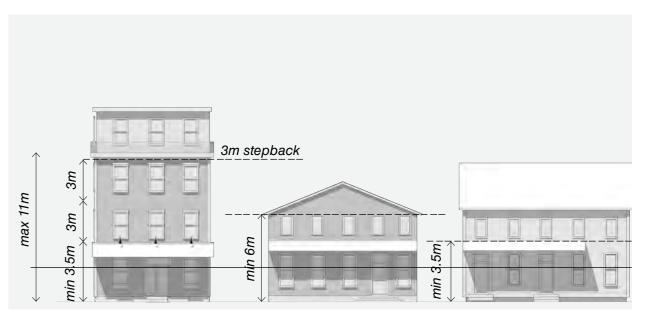




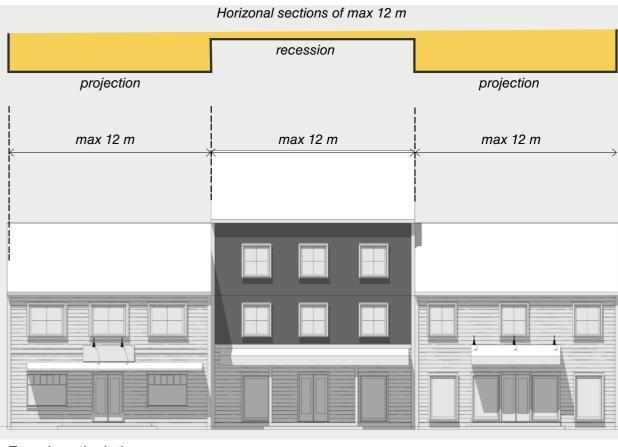
#### DEVELOPMENT POLICIES AND DESIGN RULES







Streetwall and stepback



Facade articulation



#### **OUR CALL FOR ACTION**

- + Can HRM consider the extensive public engagement and planning principles of this plan for future plan reviews?
- + Can HRM ask planning staff to consider this plan in current planning applications?
- + What can be done to address placemaking and streetscape on St. Margaret's Bay Road?
- + Is it possible to coordinate boundary-crossing activities with District of Chester?

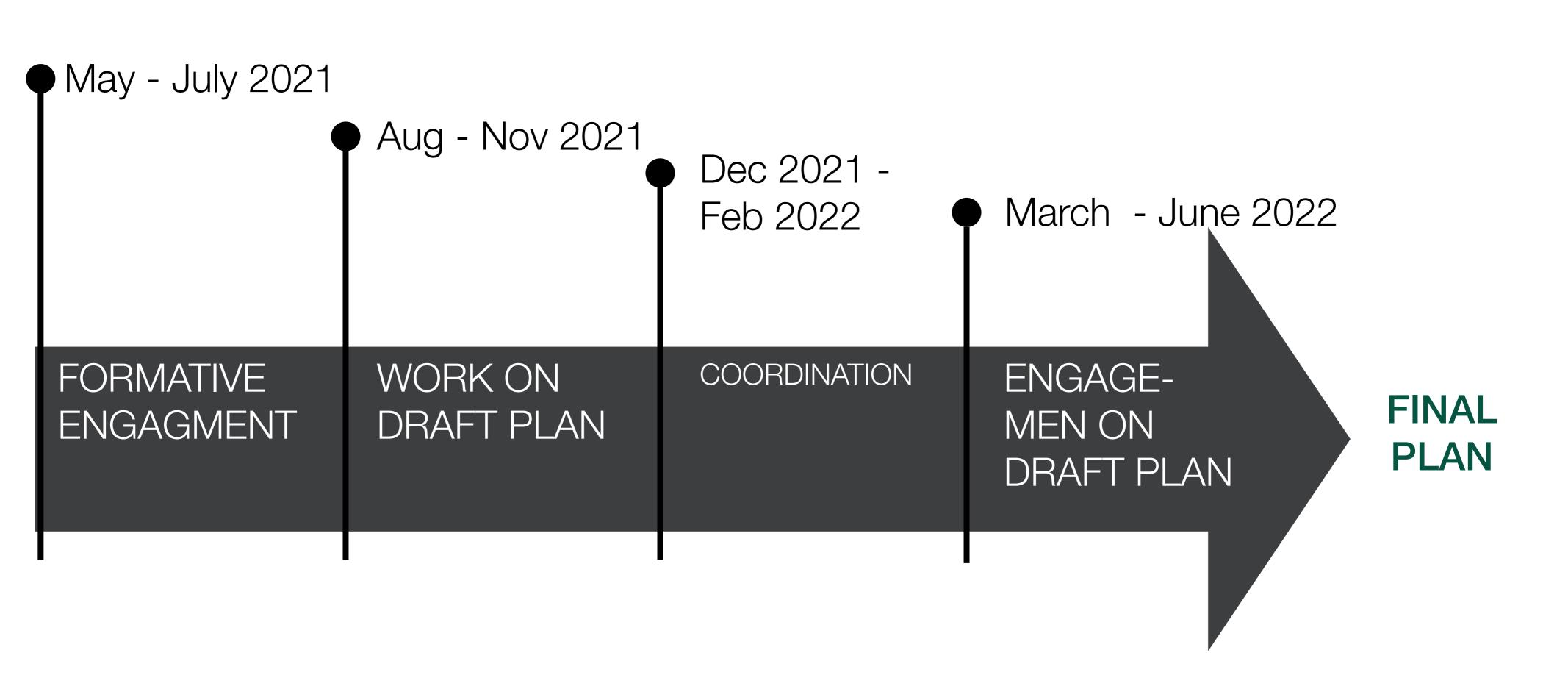





#### UPLAND

## THANK YOU!

#### CONSULTATION FOR HUBBARDS COMMUNITY PLAN PROJECT



#### COMMUNITY DEVELOPMENT VISION



#### COMMUNITY CENTRE







### RURAL MAIN STREET







#### TRAILFRONT RESIDENTIAL







#### MEDIUM DENSITY RESIDENTIAL

