

SUBJECT OF PRESENTATION



Prepared by
UPLAND
September 23, 2022



HTTP://ONEHUBBARDS.ORG

HUBBARDS





POPULATION (2021) 1,187







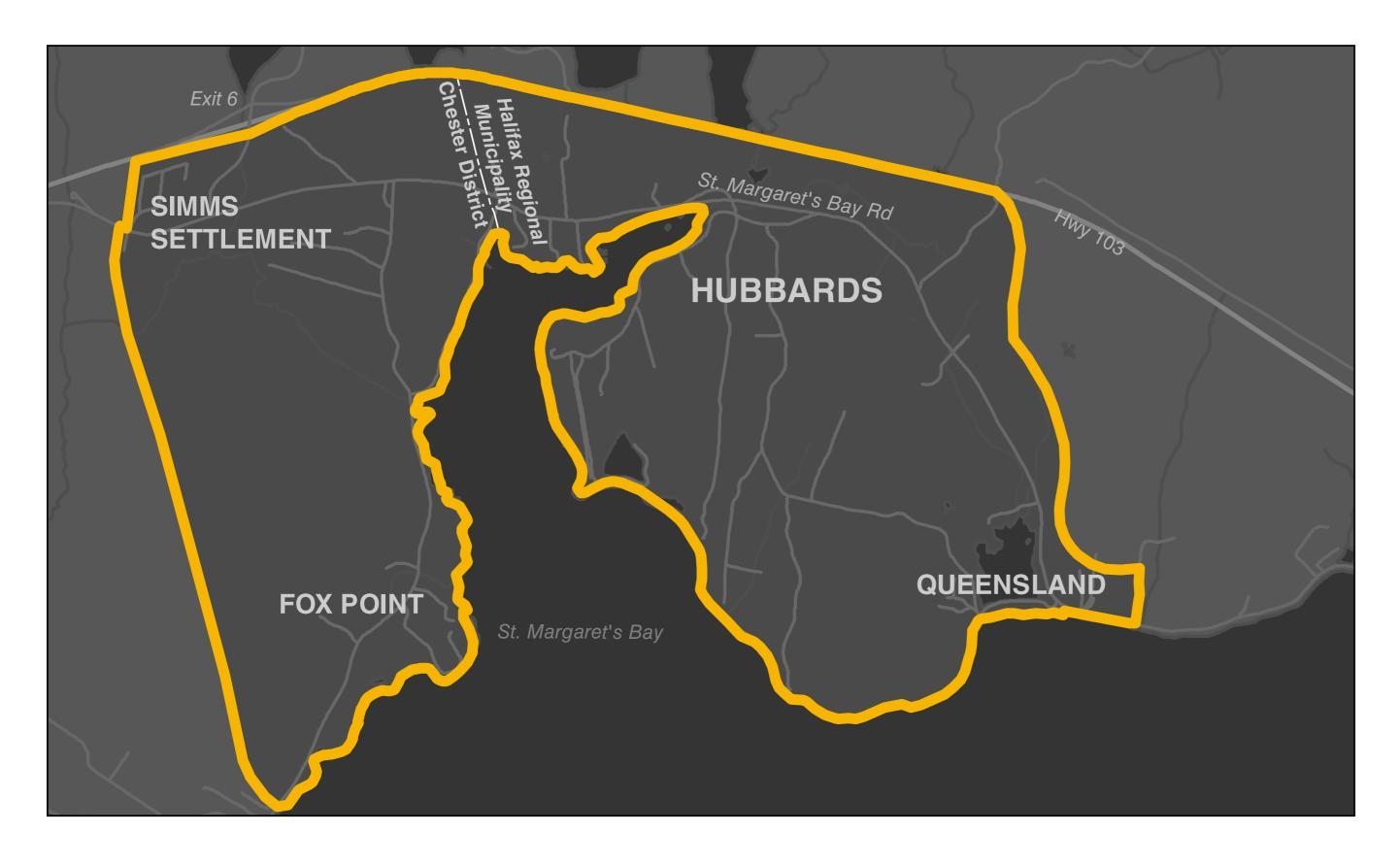








PROJECT AREA



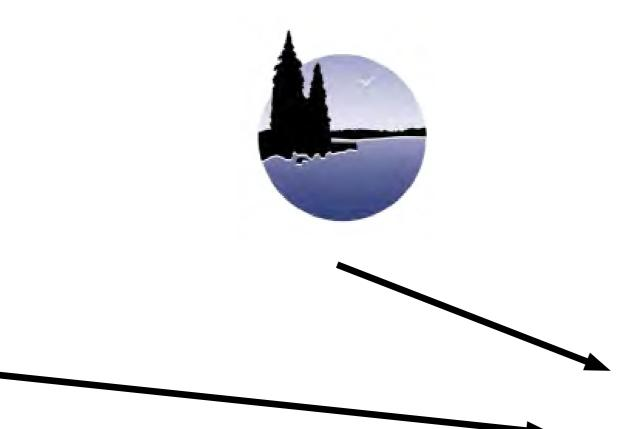
- +Communities included in project boundary:
- + Hubbards
- + Fox Point
- + Queensland
- + Simms Settlement
- +Municipalities involved:
- + Halifax Regional Municipality
- + District of Chester

HUBBARDS COMMUNITY PLAN

HSP Committee



in partnership with: Aspotgan Heritage Trust



Planning Consultant







Prepared by UPLAND

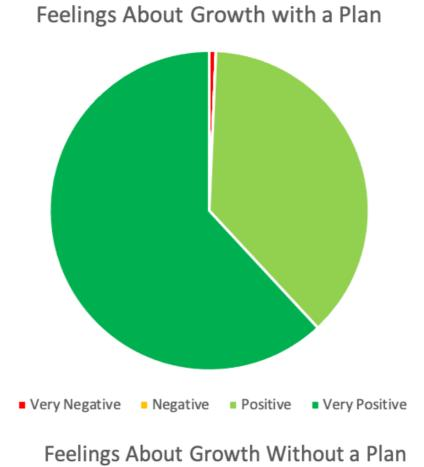


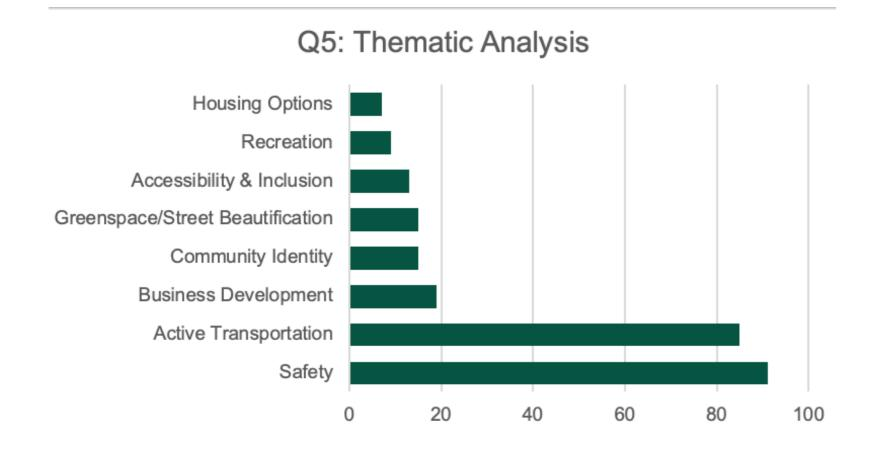
HUBBARDS STREETSCAPE PROJECT CONSULTATION

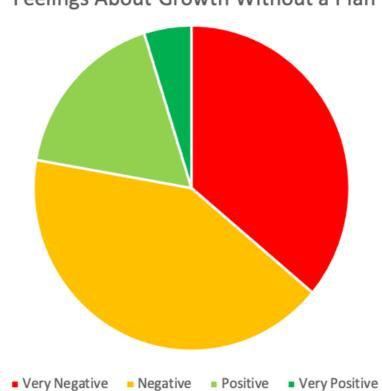


Canvassing:










HUBBARDS COMMUNITY PLAN GOALS

Pedestrian Safety and Active Transportation Improvements

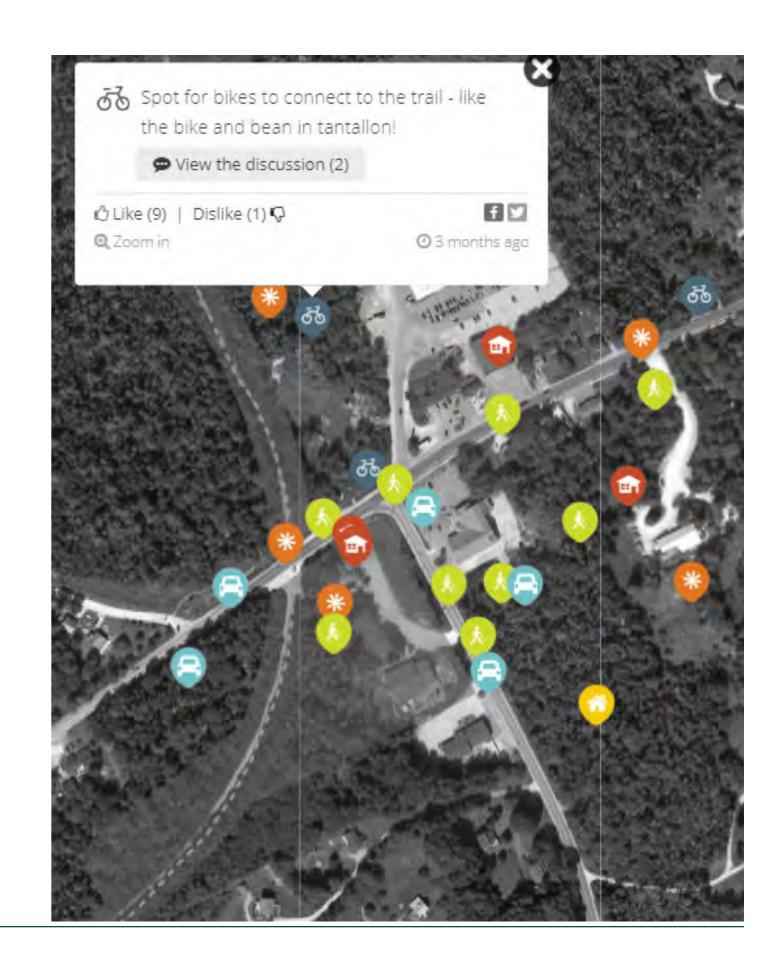


Plan for Overall Community Development

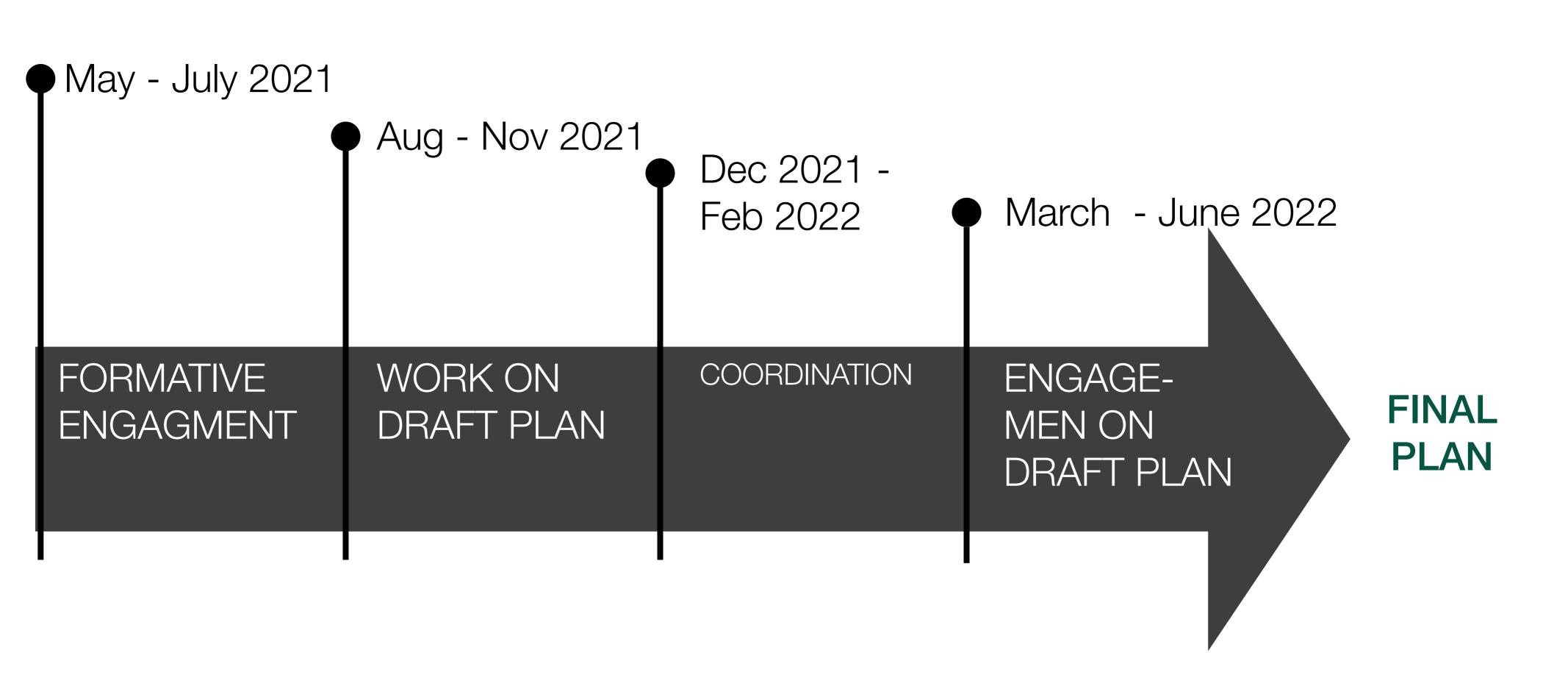


ENGAGEMENT METHODS

- + Launch Week
- + Social Pinpoint
- + Online Group Discussions
- + Stakeholder Interviews and Workshop
- + Inclusion Interviews
- + Youth Focus Group
- + Collaboration Committee



CONSULTATION FOR HUBBARDS COMMUNITY PLAN PROJECT



SUMMARY OF ENGAGEMENT THEMES

Road Safety

Public Placemaking

Trail Connections Character of Development

Pedestrian Safety

Cyclist Safety

Community gathering places

+ St. Margaret's Bay Road

+ New crosswalks

+ Intersection sightlines / visibility

+ Shore Club Road

+ Fox Point Front Road

+ Route 329

+ Placemaking (e.g. post office, Pharmasave)

Support for small businesses

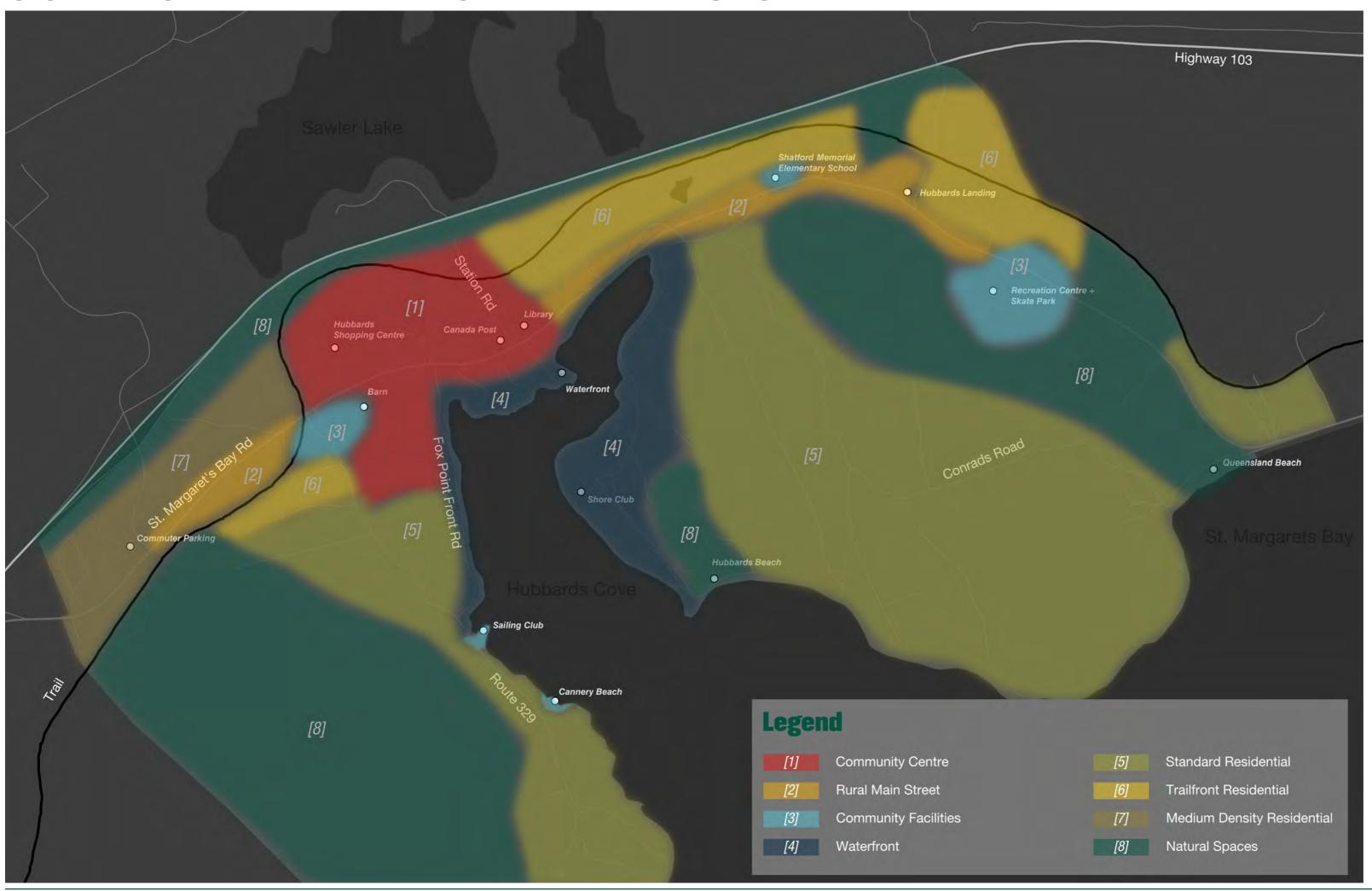
Control of highway-style development

Trail interconnectivity

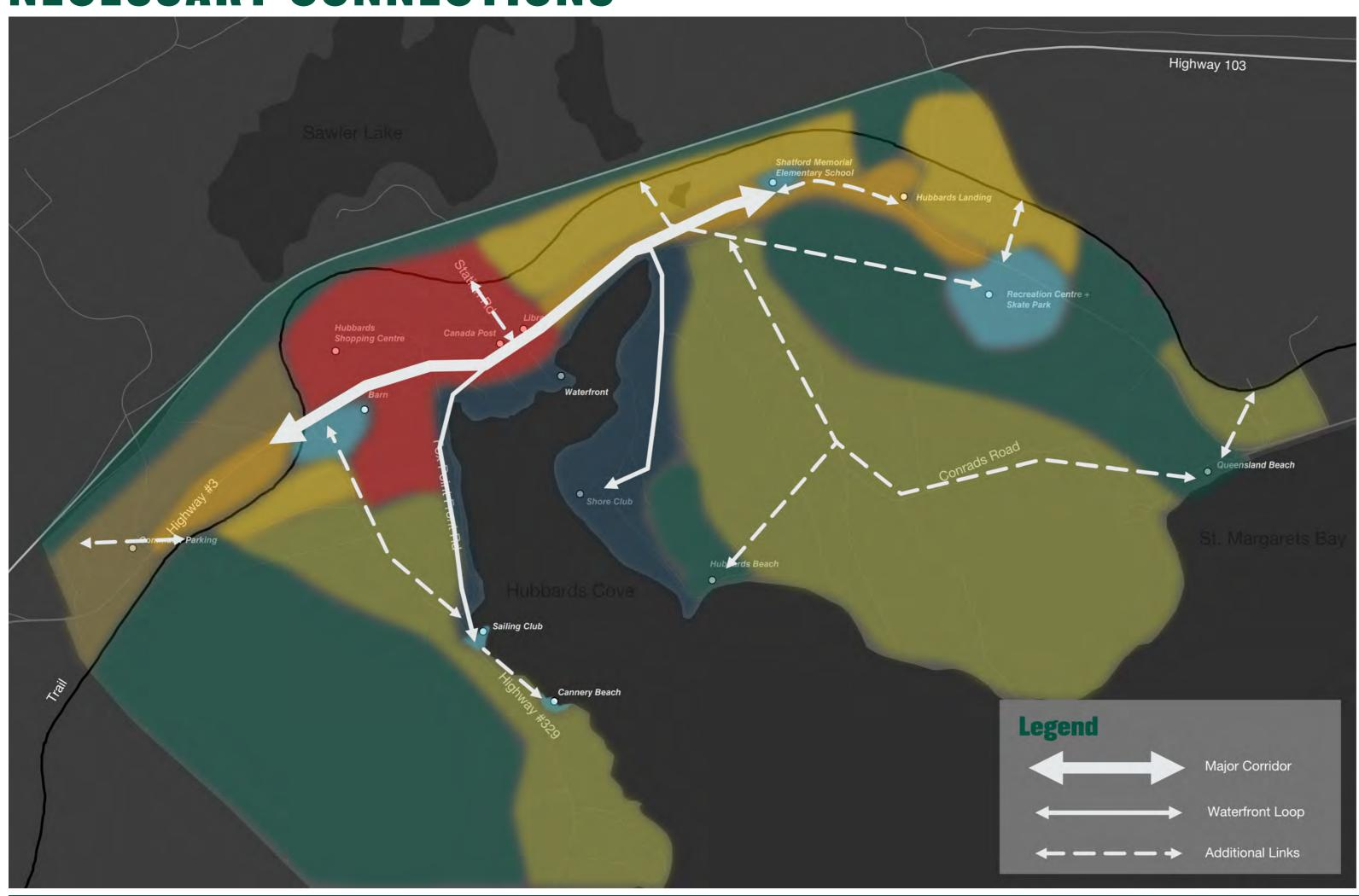
- + Integrate Rum Runners Trail into community
 - + Hubbards Rec Centre
 - + Queensland Beach
 - + Housing needs



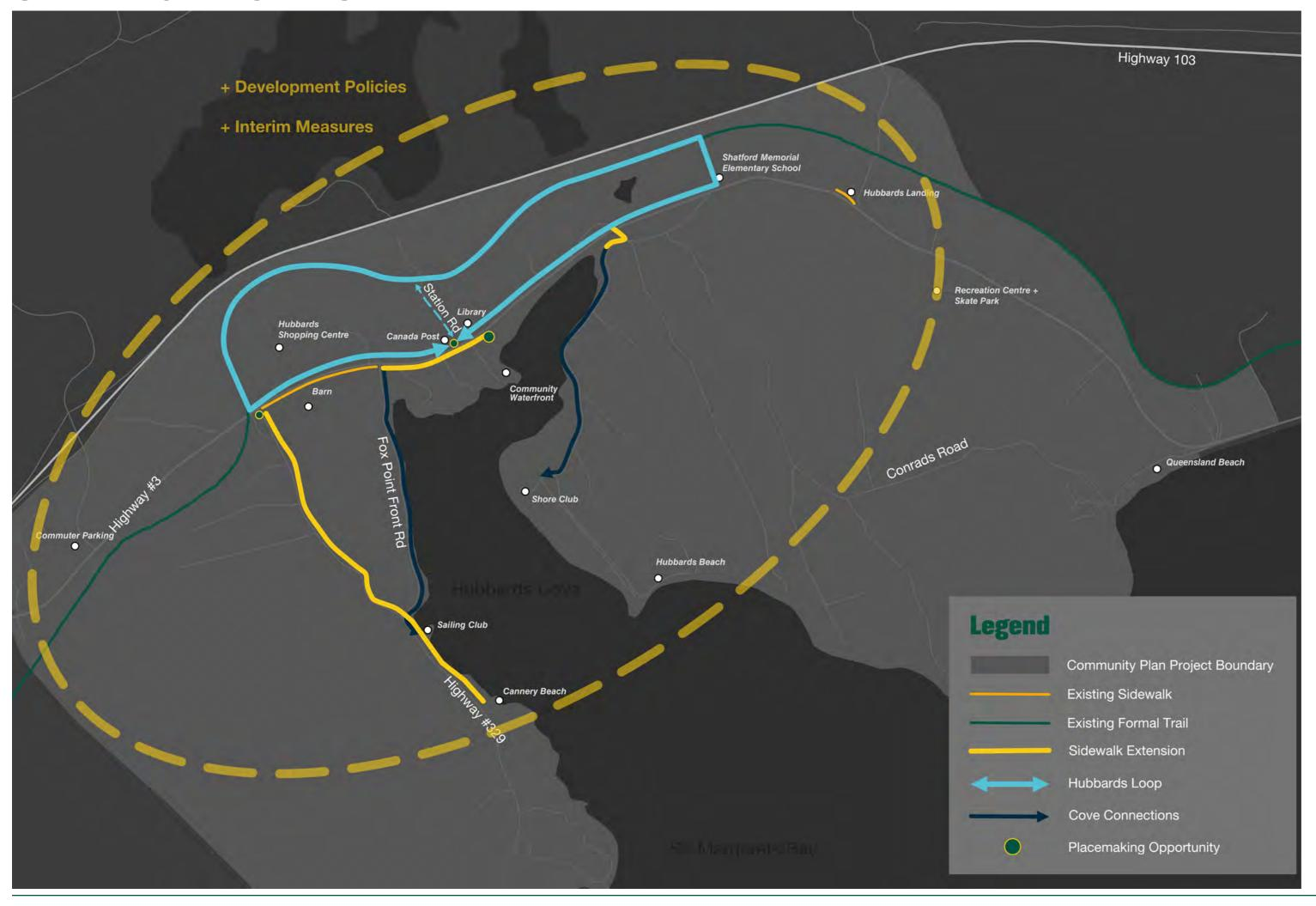
COMMUNITY DEVELOPMENT VISION



NECESSARY CONNECTIONS



SIX BIG MOVES

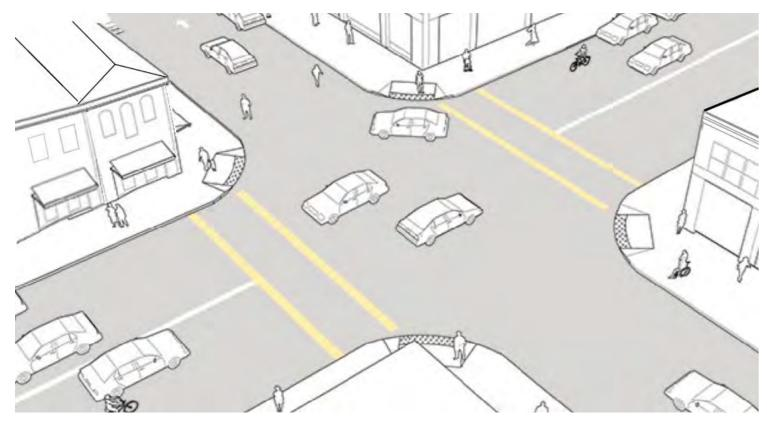


- + Hubbards Loop
- + Cove Connections
- + Sidewalk

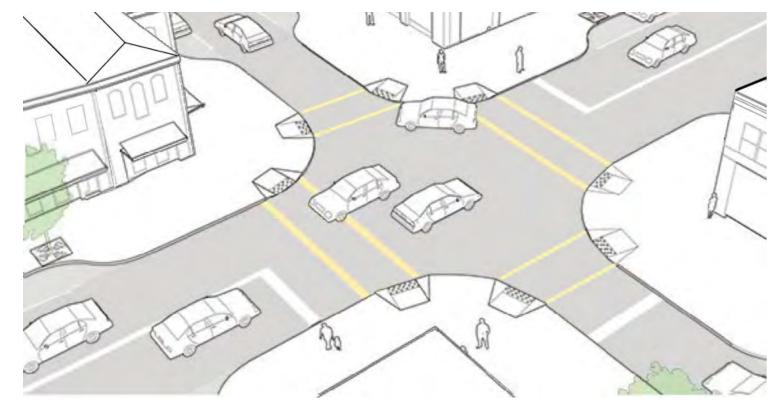
 Extensions
- + Central Placemaking
- + Interim Measures
- + Development
 Policies



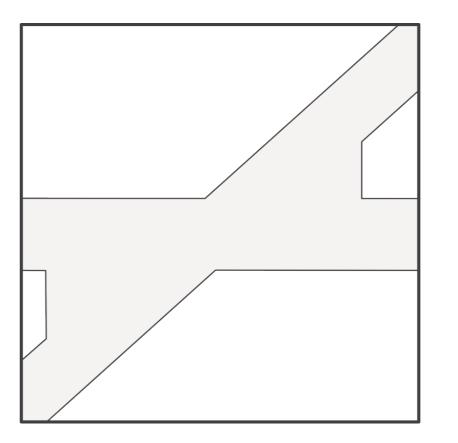
DESIGN PRINCIPLES

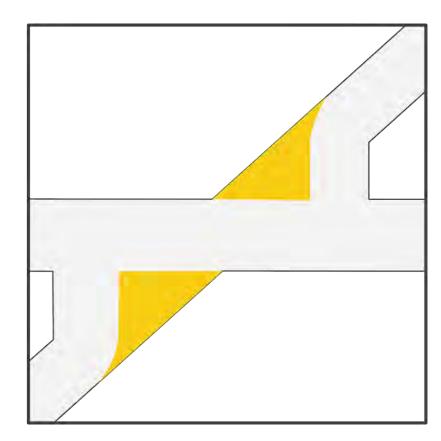


Existing Conditions (Image adapted from NACTO Urban Street Design Guide)



Preferred Approach (Image adapted from NACTO Urban Street Design Guide)



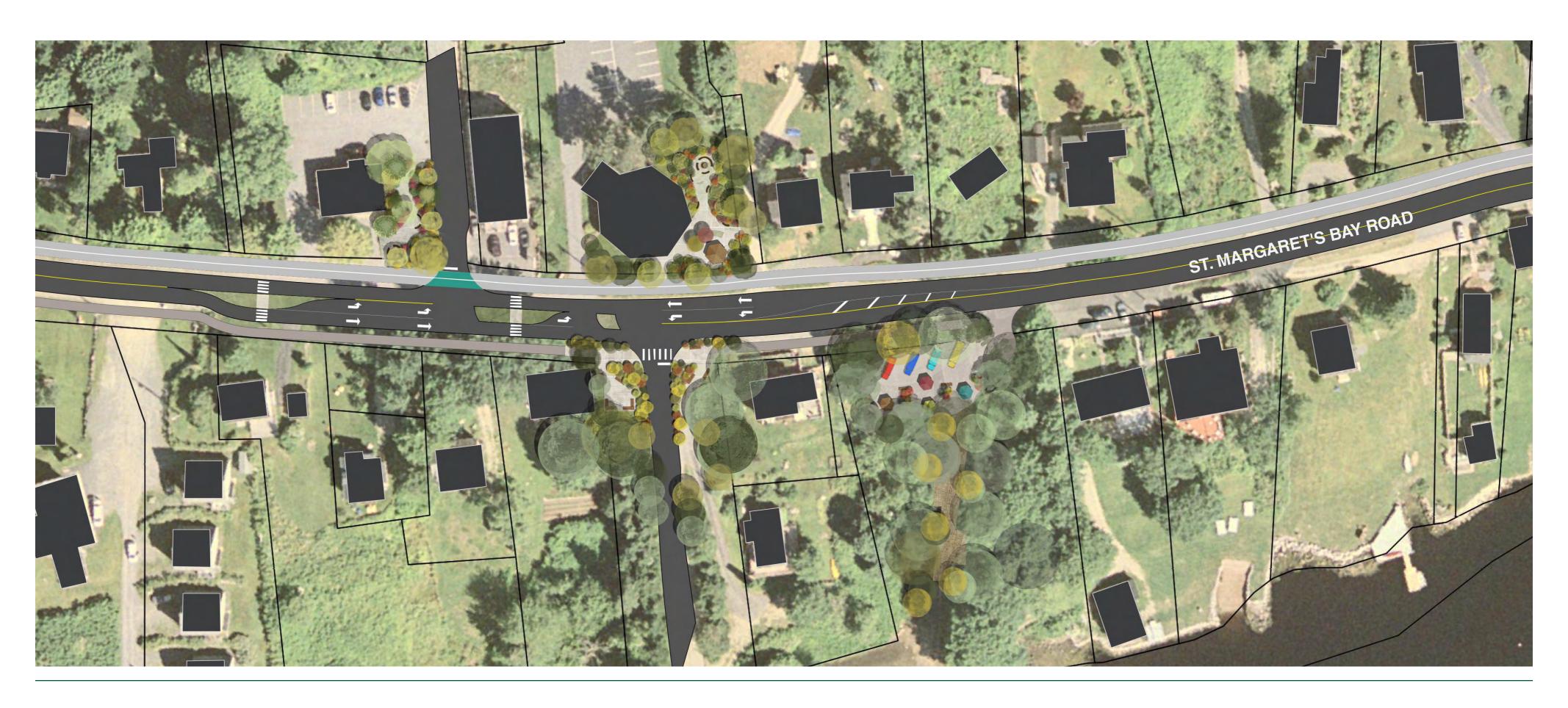




MUNICIPAL BOUNDARY TOWARDS WATERFRONT



WATERFRONT AND CENTRAL AREA



WATERFRONT TO ELEMENTARY SCHOOL



SHORE CLUB ROAD



SHORE CLUB ROAD





OUR CALL FOR ACTION

- + Can HRM consider the extensive public engagement and planning principles of this plan for the Rural AT Program?
- + Can a sidewalk on St. Margaret's Bay Road (i.e. Phase 1 of the Plan) happen in the short-term?
- + Can HRM align AT upgrading activities in Hubbards with the District of Chester? (e.g. continuity of sidewalks, area tax rates)





UPLAND

THANK YOU!