ΗΛLΙΓΛΧ

Growing Halifax's Cycling Network:

What's New in 2023?



February 7, 2023 <u>Halifax Central Library</u>

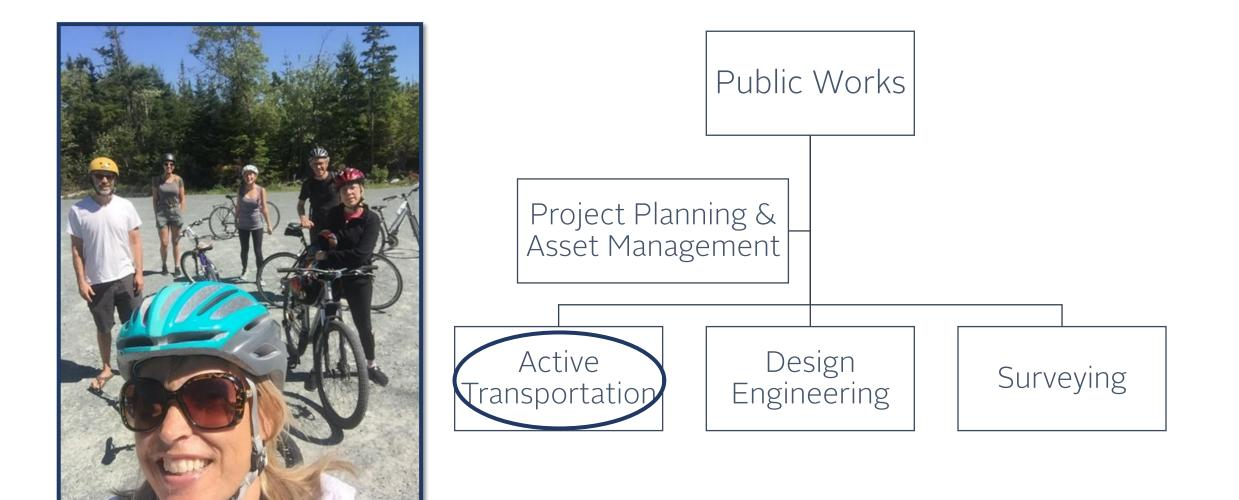
Agenda

- Intro and Policy Overview
- AAA Regional Centre Cycling Network Progress to Date
- What's Coming in 2023 and Beyond
- Staff "mix and mingle"



ΗΛLΙΕΛΧ

Who Are We?







The Integrated Mobility Plan (2017)

Residents will have a choice of **connected**, **healthy**, **affordable**, **sustainable** travel options for moving both people and goods.







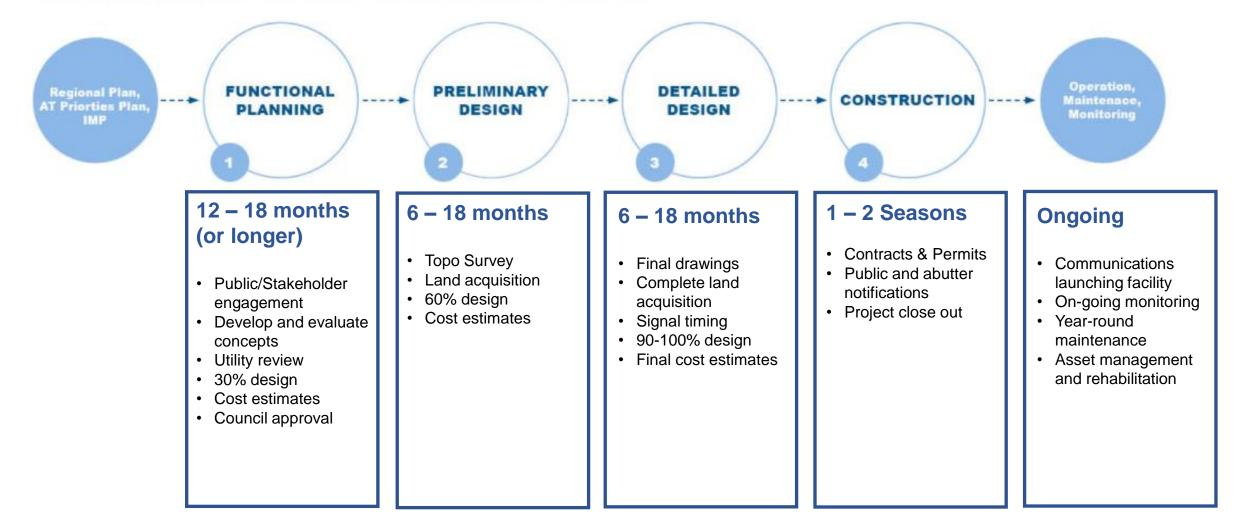
All Ages & Abilities







HALIFAX ACTIVE TRANSPORTATION PLANNING & DESIGN PROCESS





ΗΛLIFΛΧ

AAA Network Implementation Timeline

• New timeline extends to 2028.

Some accelerated progress via tactical/interim installations.



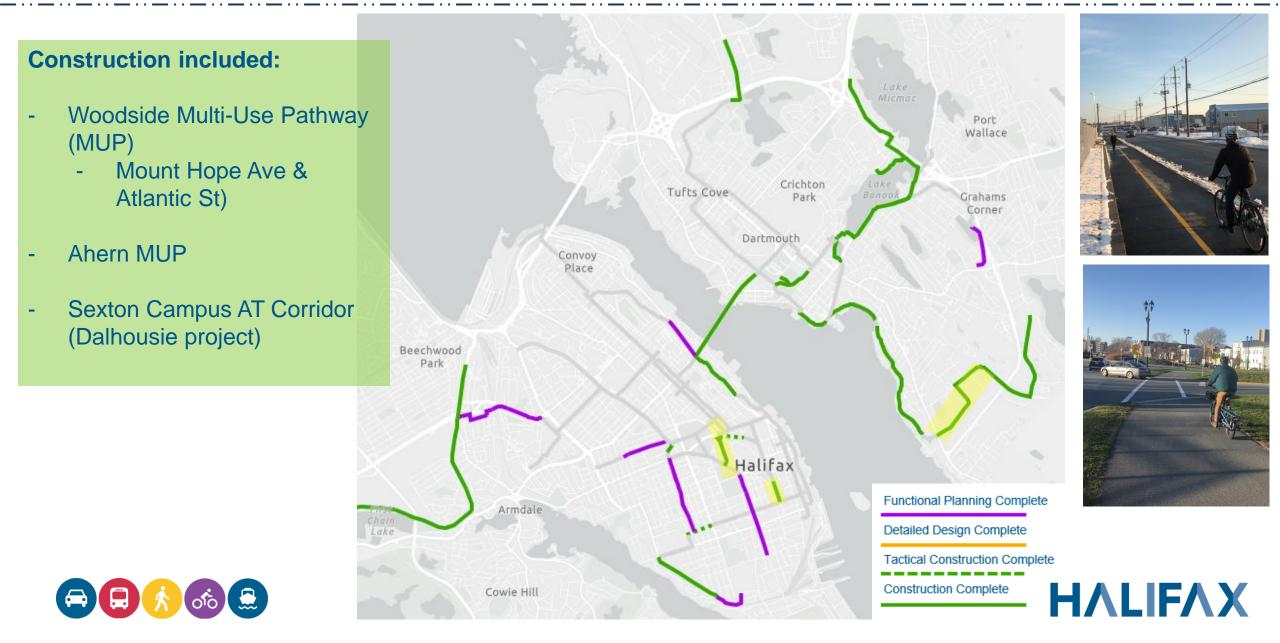


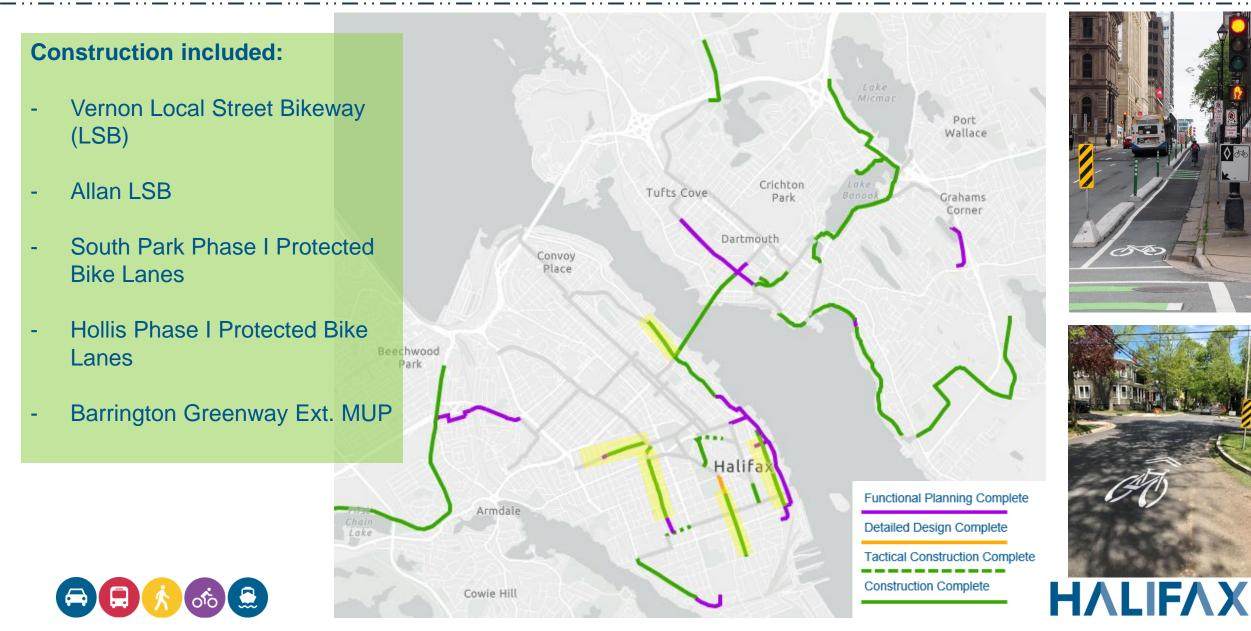


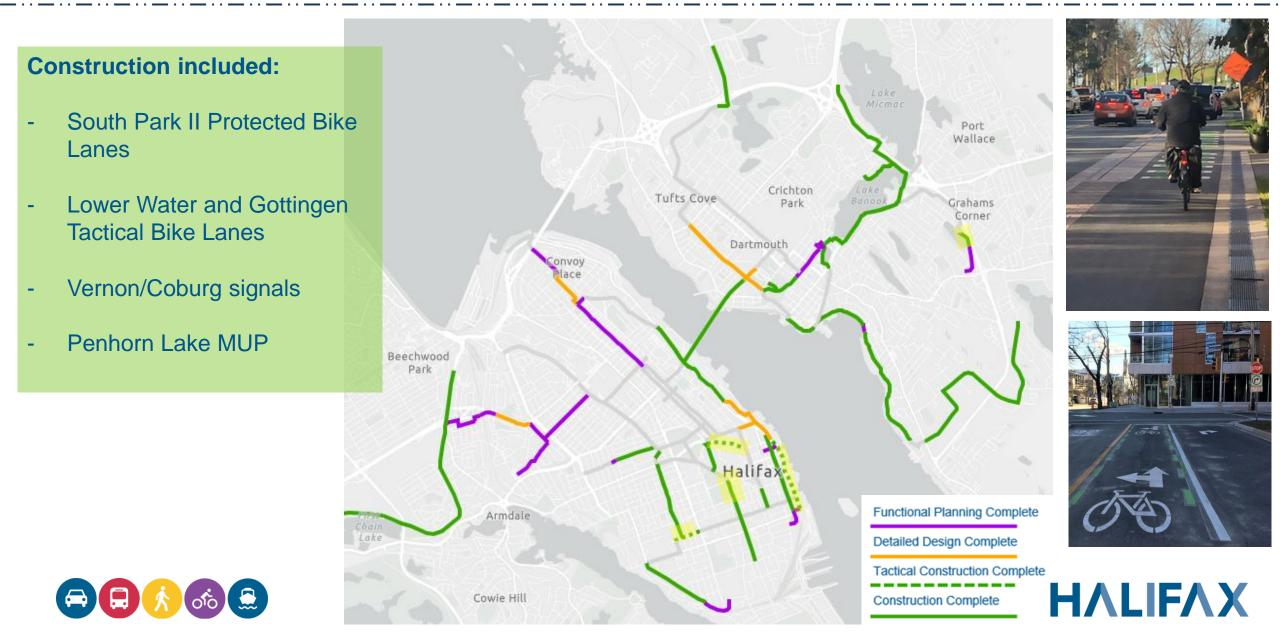


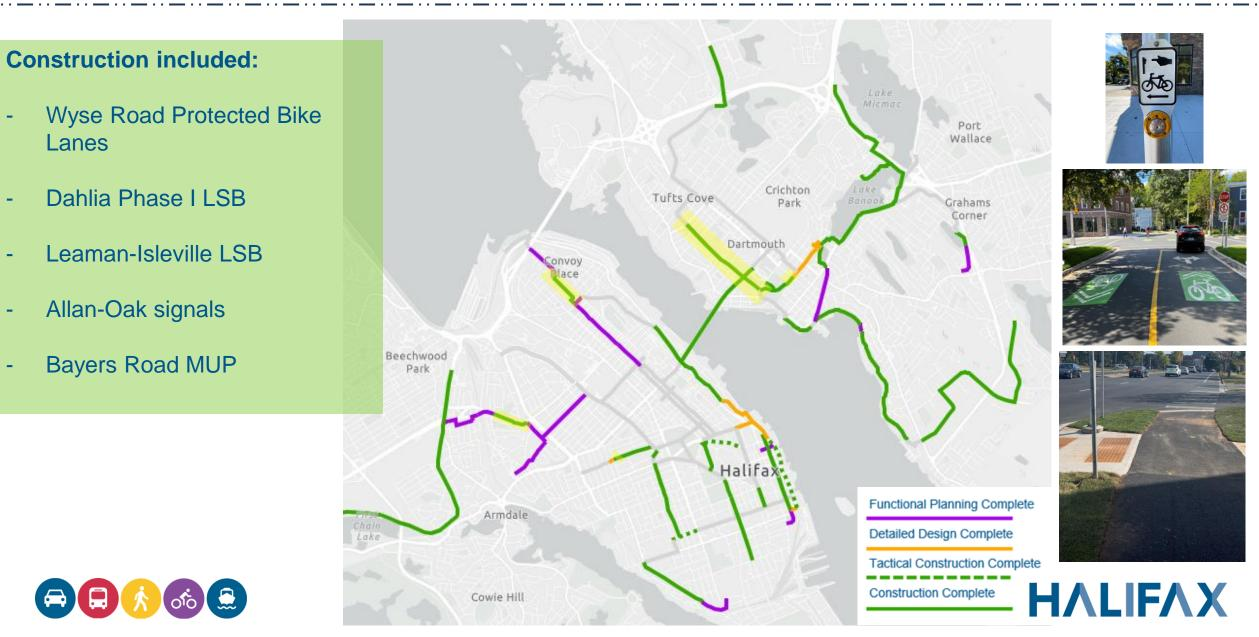
Key Pre-IMP segments included: Macdonald Bridge Bikeway Port -Wallace **Dartmouth Harbourfront** -Crichton Tufts Cove Park Grahams Greenway Corner Dartmouth Lake Banook – Shubie Greenway -Convoy Place Highfield Park Dr Greenway -Beechwood Chain of Lakes Trail Park Halifax Functional Planning Complete Armdale Detailed Design Complete Tactical Construction Complete Construction Complete ΗΛLIFΛΧ රේ 🚍 \overleftrightarrow Cowie Hill

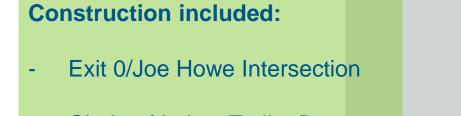
P0802-1952534490-102 (4.0)







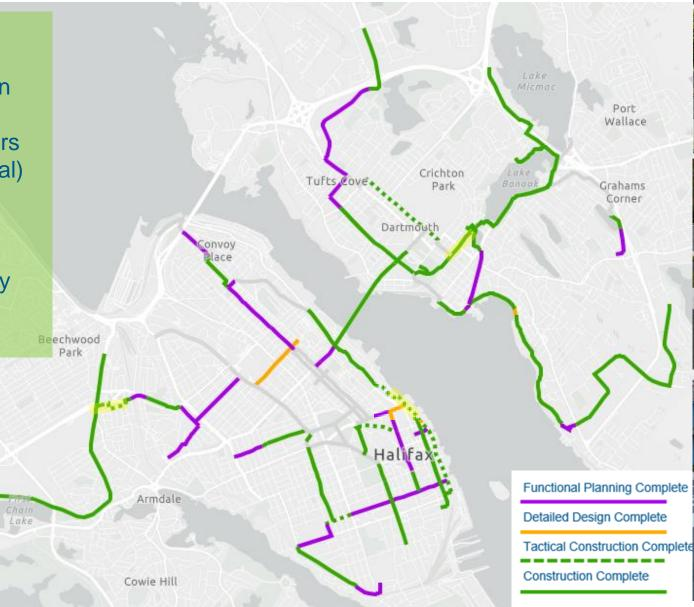




- Chain of Lakes Trail Bayers Rd Local St Bikeway (tactical)
- Dahlia Phase II LSB
- Cogswell Multi-Use Pathway (tactical)

AAA Cycling Network is 45% Complete (as of Feb 2023)











AAA Network Status 2023 (planned)

Planned Construction:

- Almon Street Bike Lanes
- Dartmouth Harbourfront (Parker-Old Ferry)
- Isleville (Duffus-Young)
- Hollis St Terminal Road Bike Lanes
- Oak Street LSB Extension
- Interim bikeway improvements





AAA Network Status 2023 (planned cont'd)



Why?

- allow for faster implementation & the ability to trial street designs on a temporary basis.
- allow time to monitor project impacts and gather feedback from users to influence the permanent designs.

Cycling & Walking

Home > Transportation > Cycling & Walking > Expanding The Network > Interim Bikeway Improvements

Interim Bikeway Improvements

The municipality is planning to install 8.5 km of interim bikeway improvements between Fall 2022 and Spring 2023, using quick-build materials like concrete curbs, bollards, paint, and traffic calming features to make it easier and safer to cycle in Halifax and Dartmouth. These treatments will be in place until the streets can be permanently upgraded (likely within five years).

Where will these facilities be located?

Six routes have been selected in peninsular Halifax and Dartmouth within the Circumferential Highway. These represent important links in the AAA bike network that will promote connectivity and improved transitions between existing cycling facilities.

S. Devenshire S. Dev

E-scooters Walking Infrastructure Active Transportation Grants +Program Expanding The Network Allan-Oak Local Street Bikeway Hollis Street Protected Bikeway Interim Bikeway Improvements Regional Centre 'AAA' Bikeway Projects Regional Multi-Use Pathways South Park Protected Bicycle Lanes Wyse Road Bike Lanes Macdonald Bridge Bikeway Connector Vernon-Seymour Local Street Bikeway Halifax Bike Map Request A Bicycle Rack

In Cycling & Walking

Service updates

+

For more information, please visit:

halifax.ca/interimbikeways

Upcoming Projects (planned)

Planned Construction includes: Dartmouth North (Highfield Park Dr, Victoria Rd) Crichton Tufts Park Dartmouth Macdonald Bridge Bikeways, onvov Halifax Side West End Bikeways Beechwood Park **Brunswick Phase I** Armdale Lake ofo 🚍

Cowie Hill

Port Wallace

> ahams orner

Functional Planning Complete

Detailed Design Complete

Tactical Construction Complete

Construction Complete



Staff Mix and Mingle Period

Mark Nener

- Peninsula South Complete Streets
- Almon Street Bike Lanes

Siobhan Witherbee

- Midtown Bikeway Connections
- North End Bikeways
- Interim Bikeways Project

Maria Jacobs

Alderney Dr – Wyse Rd Bike Lane Connection

Chloe Kennedy

- Dartmouth North Active Transportation
- Slayter Local Street Bikeway

Dante Sampson

Cycling Route Planning & Winter Cycling Tips

Sarah Rodger

Road safety and traffic calming projects



