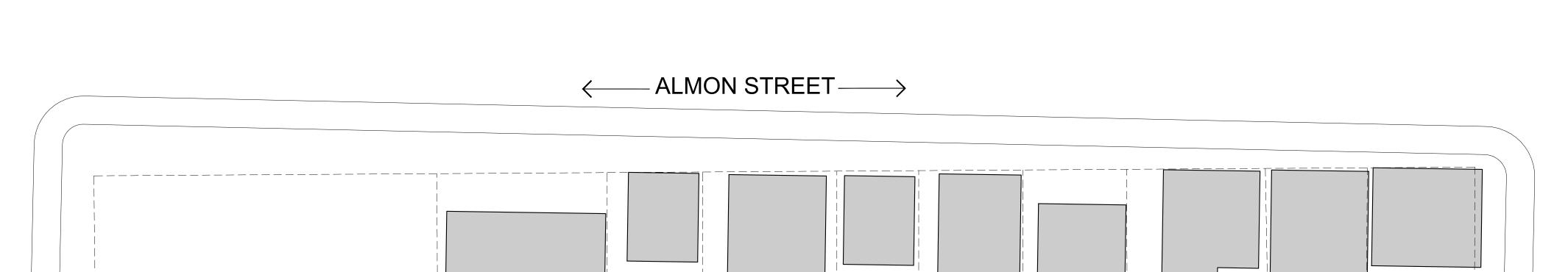
THE STACKHOUSE BILBY STREET, HALIFAX

The Stackhouse – As approved under Planning Case 18591

- o Civic Addresses: 5530 + 5532
- o Lot Area: 8,990 sq.ft.
- o Population Density: 80 persons
- o Height: 80 feet
- o No. of Units: 35
- o Unit Mix: minimum 55% family type units
- o Parking: maximum 30



BILBY STREET ELEVATION





 $\longleftarrow \mathsf{BILBY} \mathsf{STREET} \longrightarrow$

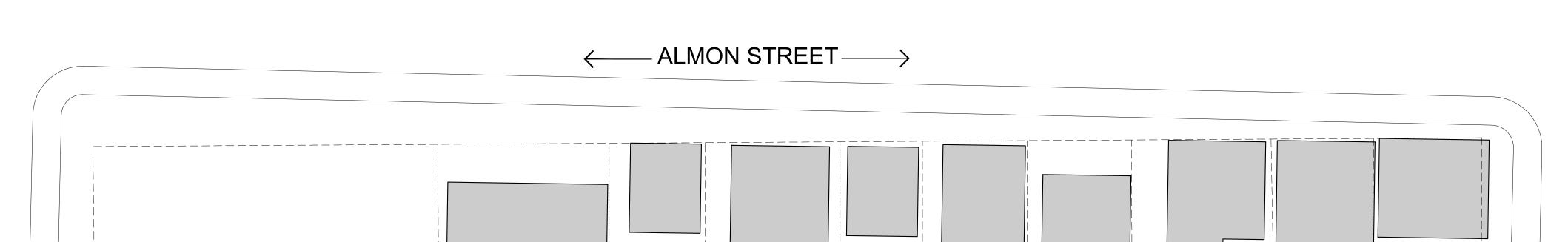
THE STACKHOUSE BILBY STREET, HALIFAX

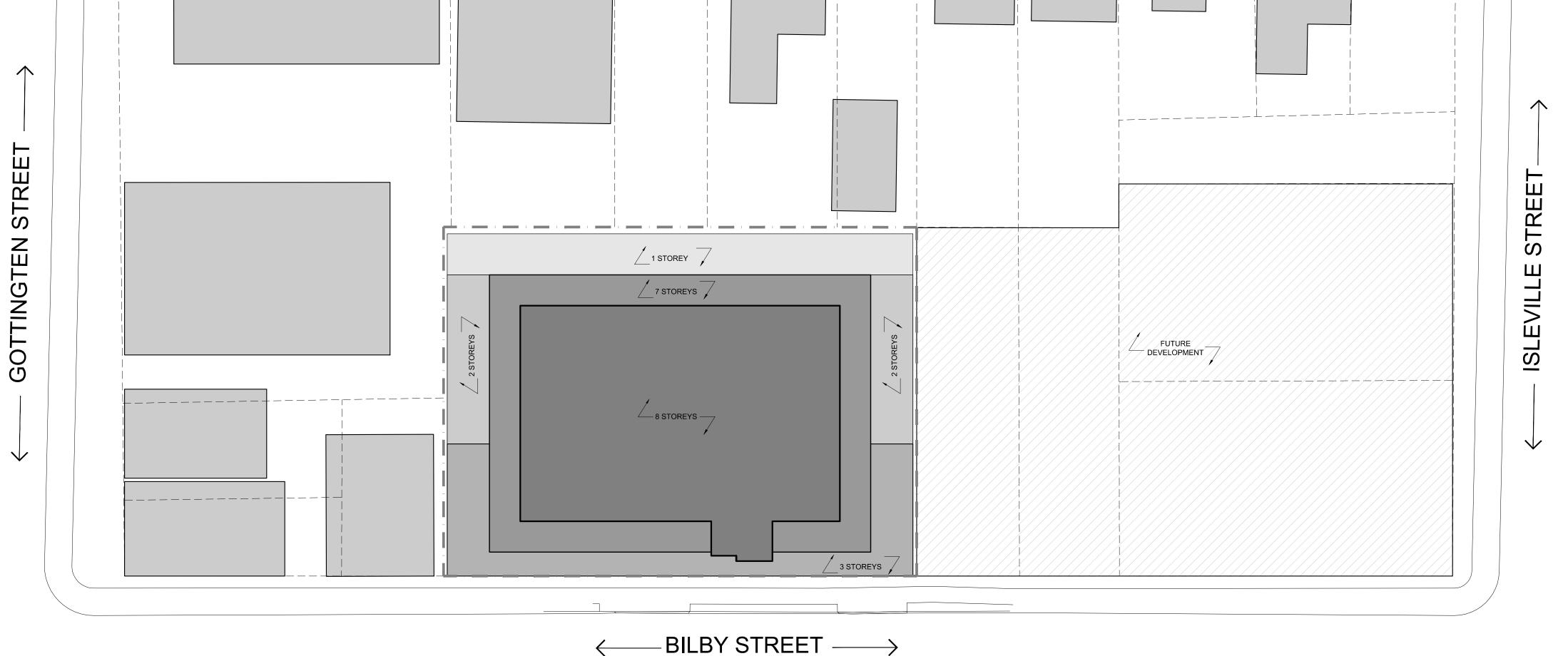
The Stackhouse – New Planning Application – Case 20719

- o Civic Addresses: 5530 + 5532 + 5516
- o Lot Area: 14,091 sq.ft. (58% increase in land)
- Population Density: 125 persons (56% in density) 0
- Height: 80 feet 0
- No. of Units: 63 0
- Unit Mix: minimum 50% family type units 0
- Parking: maximum 52 0



BILBY STREET ELEVATION





-BILBY STREET \longrightarrow

THE STACKHOUSE BILBY STREET, HALIFAX

MODEL VIEWS



