## **Session Agenda**

Session One: 1:30pm to 3:30pm

1:30pm Welcome and Introductions

1:40pm to 2:00pm HRM Staff Presentation

2:00pm to 2:30pm Question Period

2:30pm to 3:30pm Open House

## **Session Agenda**

Session Two: 6:00pm to 8:00pm

**6:00pm** Welcome and Introductions

6:10pm to 6:30pm HRM Staff Presentation

6:30pm to 7:00pm Question Period

7:00pm to 8:00pm Open House

## Why We Are Here?

- 1. Provide an overview of the new Rural Active Transportation Program
- 2. Receive feedback from the community on:
  - the area tax rate for new sidewalks or multiuse pathways
  - the <u>proposed</u> area rate boundary
- 3. Answer questions and provide clarification



Example of a community centre with a sidewalk Source: Musquodoboit Harbour Community Development Plan

# HALIFAX

# Rural Active Transportation (AT) Program

Area Rate Engagement January 22, 2024

This program receives direction from the Active Transportation Priorities Plan and Integrated Mobility Plan.

Action 82: Establish a rural pedestrian program, including:

- a financing mechanism which recognizes that rural pedestrian safety is affected by regional traffic;
- criteria to prioritize development in village centres, hamlets, or other rural areas of concentrated pedestrian activity;
- and opportunities for cost sharing with other orders of government.



The <u>Rural Active Transportation Program</u> (approved February 8, 2022) has three components:

- 1. Sidewalks (or multi-use pathways) in rural community centres.
- 2. Long term vision for "spine" connections between rural community centres.
- 3. Continued support for community-led trails and greenways with HRM's Active Transportation Grant Program (e.g., Atlantic View Trail, Blueberry Run, and Gaetz Brook Greenway).











**Sidewalks (or multi-use pathways) in rural community centres** is the first priority.



Sidewalk: walking and rolling (using a mobility device)



Multi-use pathway: walking, rolling and biking.

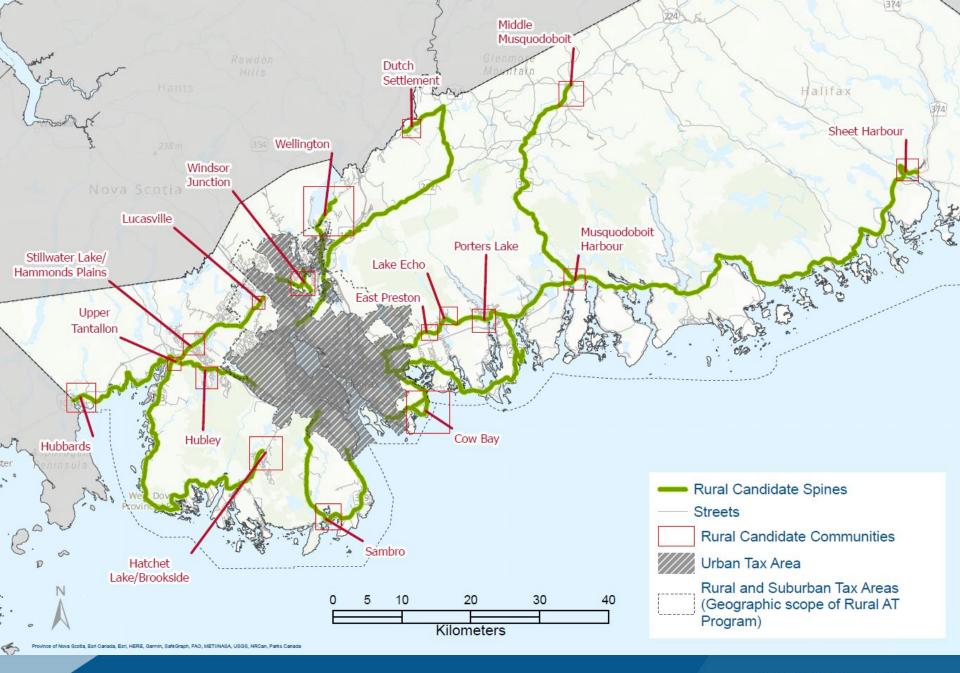
03

Administrative Order #2022-008-ADM
Respecting the Implementation of Area Rates to
Fund Sidewalks Outside of the Urban Tax Area
in the HRM (approved February 7, 2023):

- Provides direction for applying an area tax rate to enable the construction and maintenance of sidewalks or multi-use pathways in rural communities
- Provides direction for determining an area rate boundary for the area tax rate

Document is available at discussion tables and on the Shape Your City webpage







# **Program Implementation**

#### **Initial Tasks Overview**


Tasks	Status
<b>Step 1:</b> Determine five priority communities from the seventeen candidate communities to receive sidewalks or multi-use pathways in their community centre.	Complete
<b>Step 2:</b> Collect data to determine a <u>proposed</u> area rate boundary for each priority community.	Complete
<b>Step 3:</b> Engage property owners and residents on the area tax rate, and the <u>proposed</u> area rate boundary.	Current
<b>Step 4:</b> Prepare report to seek Regional Council direction on area tax rate and area rate boundary. Information received through the engagement will inform this report.	Not started

# Step 1: Determine five priority communities from the seventeen candidate communities.

Communities were prioritized based on criteria such as population density, safety, equity, community planning and advocacy, and number of local or regional destinations.


#### The five prioritized communities are:

- Porters Lake
- Hubbards
- Lucasville
- Musquodoboit Harbour
- Upper Tantallon



#### Why Porters Lake?

- Porters Lake Infrastructure Improvement Plan
- Active Transportation Plan for Porters Lake and Surrounding Communities
  - 95% if survey respondents wanted improve Active Transportation
  - 84% of respondents expressed concerns regarding a lack of places to walk and cycle in the area



# Step 2: Collect data to determine a <u>proposed</u> area rate boundary for each priority community.

The goal of the area rate boundary is to capture communities that use the area of the potential new sidewalk or multi-use pathway.

As directed by <u>Administrative Order #2022-008-ADM</u> the proposed boundary for the area rate was determined using the following data:

- 1. concentration and use of community amenities (e.g., grocery stores, regional services, recreation, etc.);
- 2. travel patterns as determined by travel monitoring data;
- 3. school catchment boundaries; and
- 4. community and stakeholder engagement (Covered in Step 3).

# Concentration and use of community amenities in Porters Lake.

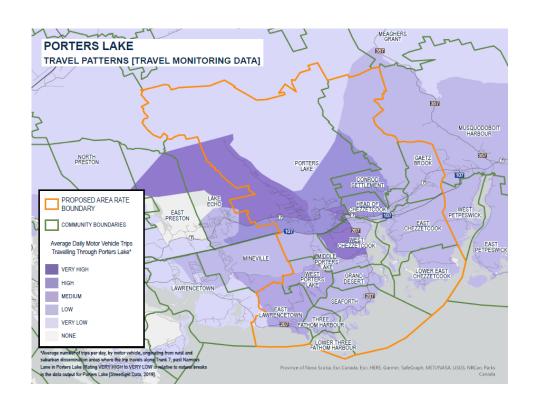
- Services and Retail (e.g., grocery store, hardware store, bank, drugstore, healthcare services, employment services, pet services, restaurants)
- Halifax Transit bus stops
- Community Centre & Recreation Centre
- Schools (English and French program)



Study area for the Active Transportation Plan: Porters Lake and Surrounding Communities

# Travel patterns as determined by travel monitoring data.

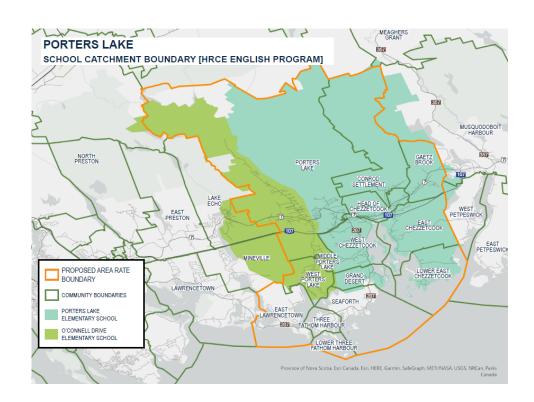
- Shows a snapshot of which areas are using Trunk 7 in Porters Lake on a daily basis
- Average number of trips per day, by motor vehicle, originating from rural and suburban dissemination areas where the trip travels along Trunk 7, past Narrows Lane in Porters Lake



Dissemination Area: the smallest geographic area (about 400 to 700 people) that can be used for analyzing census data.

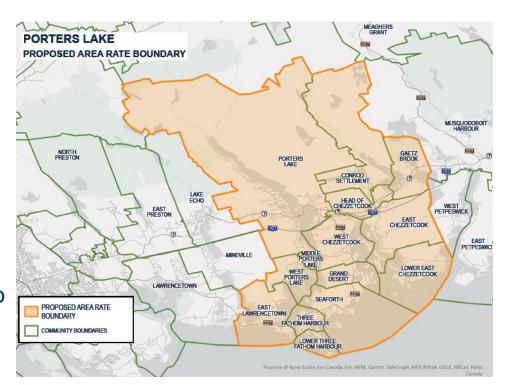
#### School catchment boundaries.

 Shows a snapshot of which areas are using the schools [Porters Lake Elementary and O'Connell Drive Elementary] in Porters Lake on a daily basis



# <u>Proposed</u> area rate boundary for engagement.

- Boundary was reduced during early stakeholder conversations.
- <u>Proposed</u> area rate boundary is not finalized. This engagement is the community's opportunity to provide comment and inform the final boundary.



#### **Area Tax Rate**

Sidewalks services are included in the urban general tax rate but are <u>not</u> included as a service in the suburban or rural general tax rate. **This means** that to be eligible for sidewalks, rural and suburban tax areas will need to pay an area rate.

- An area rate of \$0.033/\$100 of assessed taxable (capped) property value was approved in <u>Administrative Order #2022-008-ADM</u>.
- This rate will be applied after the initial sidewalk or multi-use pathway
  is substantially completed and applied in perpetuity. The rate will not
  increase as additional sidewalks or multi-use pathways are constructed.
- The rate is not based on project cost but rather eligibility for services between municipal tax zones.

## **Area Tax Rate**

Assessed Taxable (capped) Property Value	Annual Cost to Property Owner
\$100 - \$100,000	\$0.033 - \$33
\$100,000 - \$200,000	\$33 - \$66
\$200,000- \$300,000	\$66 - \$99
\$300,000- \$400,000	\$99 - \$132
\$400,000 - \$500,000	\$132 - \$165
\$500,000 - \$1,000,000	\$165 - \$333
\$1,000,000 - \$2,000,000	\$333 - \$666

## **Area Tax Rate**

Property Type	Average Annual Cost to Property Owners within the <u>Proposed</u> Boundary
Residential Property	\$33 to \$99
Commercial Property	\$34 to \$56
Resource Property	\$2 to \$12

# Step 3: Engage property owners and residents on area tax rate, and <u>proposed</u> area rate boundary.

- Shape Your City webpage (public engagement platform)
- Survey
- halifax.ca webpage (municipal website)
- Social media posts; location targeted ads
- Regional Councilor Newsletter
- Public Meeting and Open house
- Pop-ups (if needed)
- Letters to Residents and Property Owners

Contact Project Manager, Emma Martin martinem@halifax.ca or 902-490-4920



#### Scan QR Code

www.shapeyourcityhalifax.ca/rural-active-transportation

# **Next Steps**

Task	Status
<b>Step 4:</b> Prepare report to seek Regional Council direction on area tax rate and area rate boundary. Information received through the engagement will inform this report.	Not started
<b>Step 5:</b> If approved by Regional Council, candidate rural communities will then enter planning, design, and construction of the sidewalk or multi-use pathway in their community centre.	Not started
<b>Step 6:</b> Once the sidewalk or multi-use pathway is substantially constructed the area rate will be applied to the property tax bill in the following fiscal year.	Not started
<b>Step 7:</b> Communities paying the area tax rate will continue to be eligible for new sidewalk or multi-use pathways, these future projects will be determined using the prioritization tool in the Rural Active Transportation Program.	Not started

#### Conclusion

- Looking to understand community perspectives to advise Regional Council recommendation on the:
  - Area Tax Rate
  - Area Rate Boundary
- Aim to take area tax rate and area rate boundary recommendation on the five priority communities to Community Council and then Regional Council in Spring 2024.

# **Thank You!**

### **Questions for Feedback Tables**

- 1. Do you want anything clarified?
- 2. Do you think that Porters Lake is a good location for a sidewalk or multi-use pathway? Why or why not?
- 3. Do you agree with an area tax rate? Why or why not?
- 4. Do you agree with the <u>proposed</u> area rate boundary? If not, where do you think the boundary should be?
- 5. Do you have any other comments or questions?